

The Road Inventory of Cape Hatteras National Seashore CAHA – 5190 Cycle 4







Prepared By: Federal Highway Administration Road Inventory Program Cycle 4



Cape Hatteras National Seashore in North Carolina

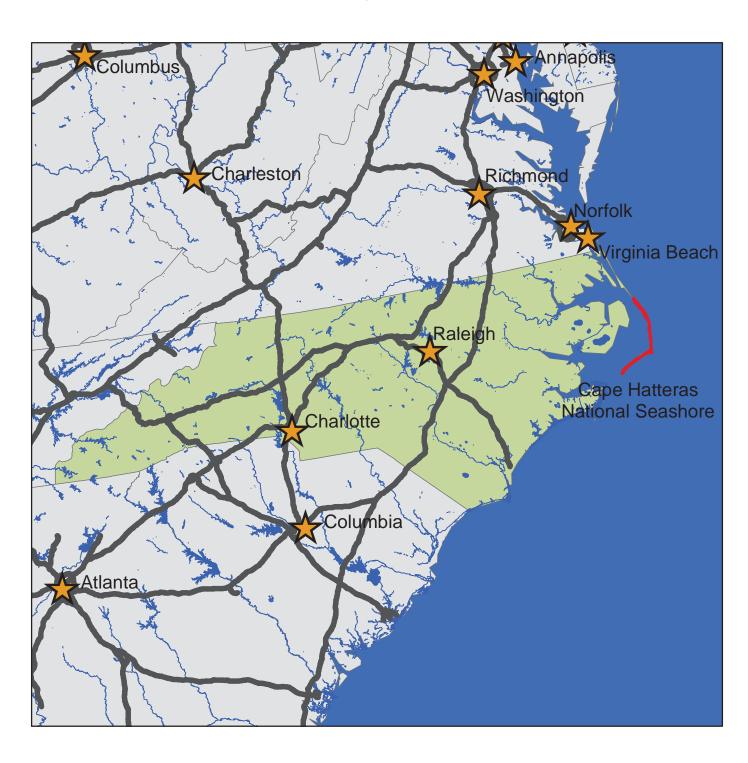




TABLE OF CONTENTS

	<u>SECTION</u>	PAGE
1.	INTRODUCTION	1-1
2.	PARK SUMMARY INFORMATION Paved Route Miles and Percentages by Functional Class and PCR ARAN Road Condition Summary Parkwide Condition Summary Cycle 2 vs Cycle 3 vs Cycle 4 Condition Comparisons	$ \begin{array}{r} 2 - 1 \\ 2 - 2 \\ 2 - 12 \\ 2 - 13 \end{array} $
3.	PARK ROUTE LOCATION / CONDITION MAPS Route Location Key Map Route Location Area Map Route Condition Key Map – PCR Mile by Mile Route Condition Area Map – PCR Mile by Mile	3-1 $3-2$ $3-6$ $3-7$
4.	PARK ROUTE INVENTORY Route Identification Report	4 – 1
5.	PAVED ROUTE CONDITION RATING SHEETS (CRS) CRS Pages	5 – 1
6.	MANUALLY RATED PAVED ROUTE CONDITION RATING SHEETS (MRR) MRR Pages	6 – 1
7.	PARKING AREA CONDITION RATING SHEETS Paved Parking Area Pages	7 – 1
8.	PARKWIDE / ROUTE MAINTENANCE FEATURES SUMMARIES Parkwide Maintenance Features Summary Route Maintenance Features Summary Structure List	$8-1 \\ 8-2 \\ 8-10$
9.	PARK ROUTE MAINTENANCE FEATURES ROAD LOGS Route Maintenance Features Road Logs	9 – 1
10.	APPENDIX A. Glossary of Terms and Abbreviations B. Description of Rating System C. General Information on RIP Systems D. Metadata	10 - 1 $10 - 2$ $10 - 8$ $10 - 11$

Cape Hatteras National Seashore



Section 1 Introduction

INTRODUCTION

Background: In 1976, the National Park Service (NPS) and the Federal Highway Administration (FHWA) entered into a Memorandum of Agreement (MOA), establishing the Road Inventory Program (RIP). In 1980, the NPS and the FHWA terminated the 1976 MOA and entered into a new MOA that provided for the completion of the initial phase of the RIP. The purpose of the RIP, per the 1980 MOA was to maintain and update RIP data in order to develop long-range costs and programs to bring National Park Service (NPS) roads up to, or to maintain, designated standards, and establish a maintenance management program.

The FHWA's Federal Lands Highway (FLH) was assigned the task of identifying condition deficiencies and corrective priorities along with associated corrective costs, inventorying maintenance features (e.g., culverts, signs, guardrail, etc.), summarizing the data and findings in a report and providing a photographic record of the road system.

The FLH completed the initial phase of the RIP in the early 1980's. As a result of this effort, each park received a RIP book, also known as the "Brown Book," that included the information collected during this initial RIP phase.

In an effort to maintain and update the RIP data, a cyclical data collection and reporting process was reestablished in the 1990's. The FLH completed two cycles of RIP data collection between 1994 and 2001. Cycle 1 was collected in 44 large parks from 1994 to 1996. This data was found to be unusable for comparison to future cycles. Cycle 2 data was collected from March 1997 to January 2001 in 79 large parks and 5 small parks containing 4,874 route miles. Each park received a copy of a Cycle 2 RIP Report, also known as the "Blue Book". Cycle 3 was completed from 2001 through 2004, and included data collection in all parks that contain pavement.

Since 1984, the RIP Program has been funded through the Federal Lands Highway Program's Park Roads and Parkways (PRP) Program. Currently, the NPS Washington Headquarters' Park Facility Management Division is responsible for coordinating the RIP program with the FLH. The FLH Washington office coordinates policy and prepares national reports and needs assessment studies for congress.

In 1998, the Transportation Equity Act for the 21st Century (TEA-21) amended Title 23 U.S.C., and inserted Section 204(a)(6) which requires the Federal Highway Administration and the National Park Service, to develop, by rule, a Pavement Management System (PMS) for the park roads and parkways serving the National Park System. As a result of the requirements in TEA-21, the NPS and FHWA are in the process of developing a PMS. The PMS will assist the decision-makers in effectively spending limited PRP Program funds. The PMS

1 - 1

will provide information for planning and programming road maintenance, rehabilitation, and reconstruction activities. RIP data will provide the basic information for this system.

Key information included in the RIP is the mileage inventory and condition assessments accomplished by the RIP Program. The mileage and condition data are used in the current allocation formula of PRP Program funds.

RIP Cycle 4: Cycle 4 data collection was initiated in spring 2006, where 86 large parks, consisting of 5,553 route miles and 6,232 paved parking areas, were selected as a representative sample of the entire NPS paved road network. Cycle 4 is scheduled for completion in spring 2009 and will serve the PMS in further development of its pavement preservation techniques.

In the Cycle 4 Reports, a general condition rating of excellent, good, fair and poor is ascribed to each one-mile section of paved roadway, and to each paved parking area. This condition rating system provides a realistic means of assessing the general funding needs for road improvements. Along with these descriptive condition ratings, a numerical rating between 0 and 100 is ascribed to each mile of road and to each parking area. This numerical rating is called a Pavement Condition Rating (PCR). The PCR rating system is described in Section 10 of this report.

All of the fieldwork required for obtaining inventory, condition, and maintenance feature information is coordinated with each park and the regional offices to ensure that the information in the RIP reports is accurate.

The FLH is responsible for all the data presented in this report. Anyone having questions or comments regarding the contents of this report is encouraged to contact the FHWA RIP Coordinator. It is our aim to provide exceptional customer satisfaction in our delivery of the RIP program.

The FHWA RIP Team

FHWA/EFLHD 21400 Ridgetop Circle Sterling, VA 20166 (703) 404-6371 FHWA/CFLHD 12300 West Dakota Ave. Lakewood, CO 80228 (720) 963-3560

Cape Hatteras National Seashore

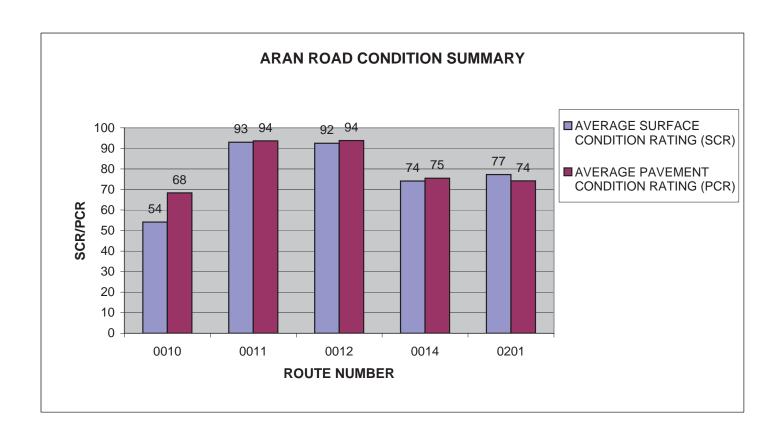


Section 2
Park Summary Information

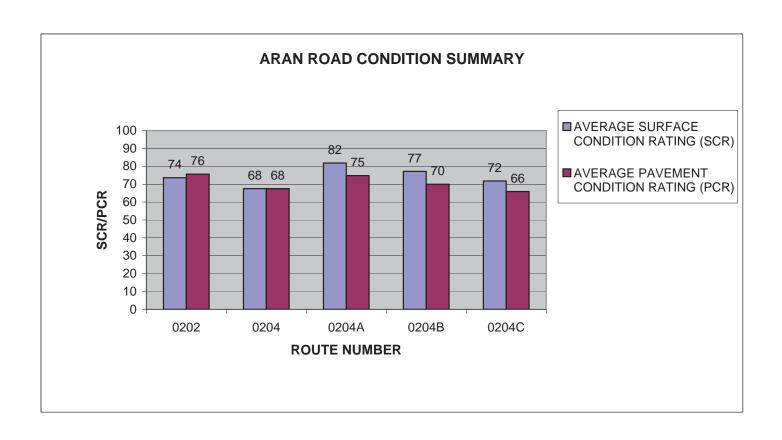
CAHA: PAVED ROUTE MILES AND PERCENTAGES BY FUNCTIONAL CLASS AND PCR

		Р	avement C	Condition R	ating (PCF	₹)			
	Poor (<=60)	Fair (61-84)		Good	(85-94)	Excellent	(95-100)	TOTAL
F.C.	MILES	%	MILES	%	MILES	%	MILES	%	MILES
1	1.52	7.23%	2.78	13.23%	1.44	6.85%	1.94	9.23%	7.68
2	0.10	0.48%	0.74	3.52%	0.20	0.95%	0.02	0.10%	1.06
3	1.39	6.62%	4.66	22.18%	2.16	10.28%	1.06	5.05%	9.27
4									
5	0.68	3.24%	1.03	4.90%	0.52	2.48%	0.28	1.33%	2.51
6	0.06	0.29%	0.33	1.57%	0.10	0.48%			0.49
7									
8									
Totals	3.75	17.85%	9.54	45.40%	4.42	21.03%	3.30	15.71%	21.01

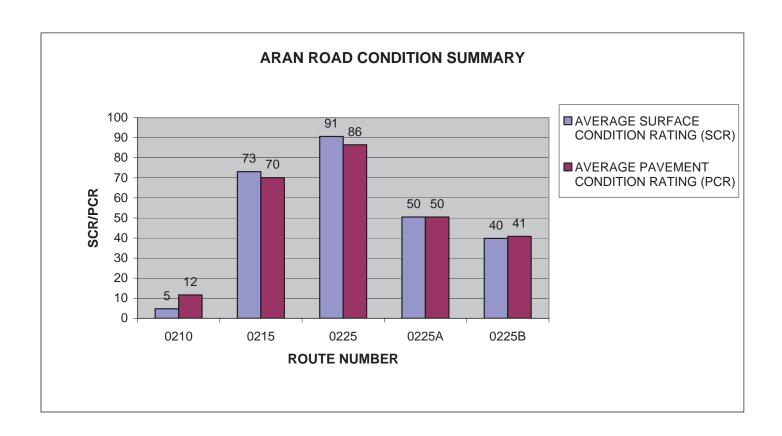
ROUTE NUMBER	ROUTE NAME	FUNCT CLASS	ROUTE LENGTH		AVERAGE SURFACE CONDITION RATING (SCR)	AVERAGE PAVEMENT CONDITION RATING (PCR)
0010	BI RD BODIE ISLAND ENTRANCE ROAD	1	4.94	ASPHALT	54	68
0011	BI RD S OLD OREGON INLET ROAD	1	0.18	ASPHALT	93	94
0012	HI RD LIGHTHOUSE ROAD	1	2.56	ASPHALT	92	94
	HI RD FRISCO CAMPGROUND ACCESS / BILLY					
0014	MITCHELL ROAD	2	1.06	ASPHALT	74	75
0201	BI RD COQUINA BEACH ACCESS	3	0.22	ASPHALT	77	74



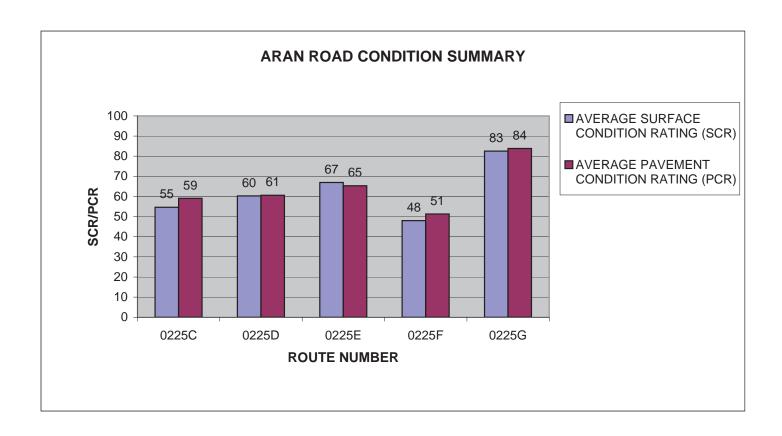
ROUTE		FUNCT	ROUTE	SURFACE	AVERAGE SURFACE CONDITION	AVERAGE PAVEMENT CONDITION
NUMBER	ROUTE NAME	CLASS	LENGTH	TYPE	RATING (SCR)	RATING (PCR)
0202	BI RD BAY DRIVE	3	1.21	ASPHALT	74	76
	BI RD OREGON INLET CAMPGROUND ENTRANCE					
0204	ROAD	3	0.08	ASPHALT	68	68
0204A	BI RD OREGON INLET CAMPGROUND LOOP A	3	0.22	ASPHALT	82	75
0204B	BI RD OREGON INLET CAMPGROUND LOOP B	3	0.31	ASPHALT	77	70
0204C	BI RD OREGON INLET CAMPGROUND LOOP C	3	0.24	ASPHALT	72	66



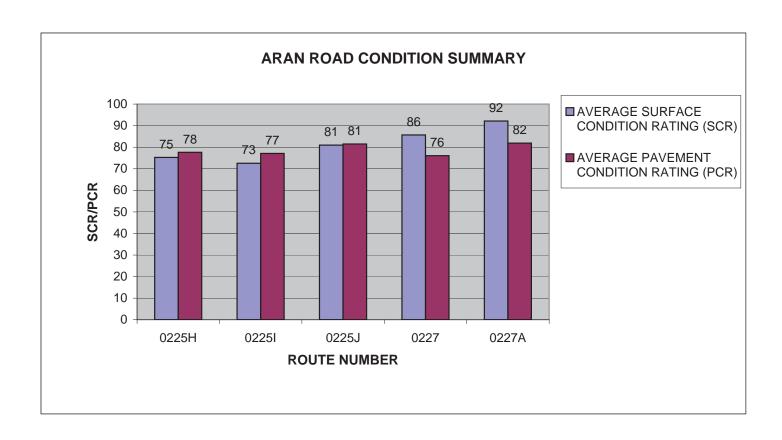
					AVERAGE SURFACE	AVERAGE PAVEMENT
ROUTE		FUNCT	ROUTE	SURFACE	CONDITION	CONDITION
NUMBER	ROUTE NAME	CLASS	LENGTH	TYPE	RATING (SCR)	RATING (PCR)
0210	BI RD PEA ISLAND DAY USE ROAD	3	0.23	ASPHALT	5	12
0215	BI RD SALVO DAY USE ACCESS	3	0.75	ASPHALT	73	70
	HI RD CAPE POINT CAMPGROUND PERIMETER LOOP					
0225	ROAD	3	1.4	ASPHALT	91	86
0225A	HI RD CAPE POINT CAMPGROUND CROSSOVER A	3	0.09	ASPHALT	50	50
0225B	HI RD CAPE POINT CAMPGROUND CROSSOVER B	3	0.11	ASPHALT	40	41



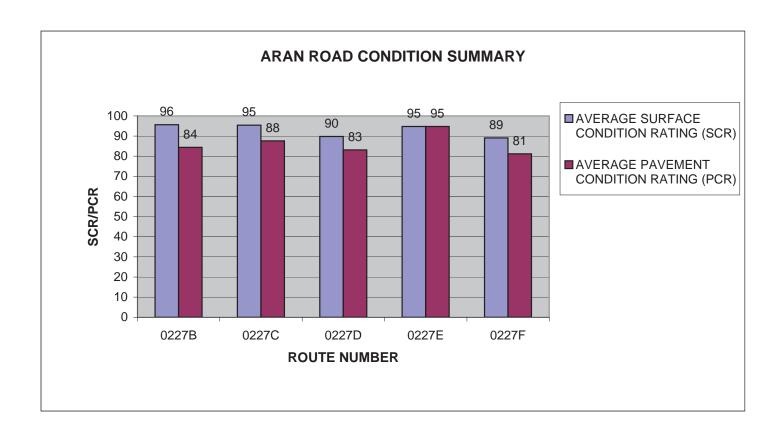
ROUTE		FUNCT	ROUTE		AVERAGE SURFACE CONDITION	AVERAGE PAVEMENT CONDITION
NUMBER	ROUTE NAME	CLASS	LENGTH	TYPE	RATING (SCR)	RATING (PCR)
0225C	HI RD CAPE POINT CAMPGROUND CROSSOVER C	3	0.13	ASPHALT	55	59
0225D	HI RD CAPE POINT CAMPGROUND CROSSOVER D	3	0.14	ASPHALT	60	61
0225E	HI RD CAPE POINT CAMPGROUND CROSSOVER E	3	0.15	ASPHALT	67	65
0225F	HI RD CAPE POINT CAMPGROUND CROSSOVER F	3	0.14	ASPHALT	48	51
0225G	HI RD CAPE POINT CAMPGROUND CROSSOVER G	3	0.12	ASPHALT	83	84



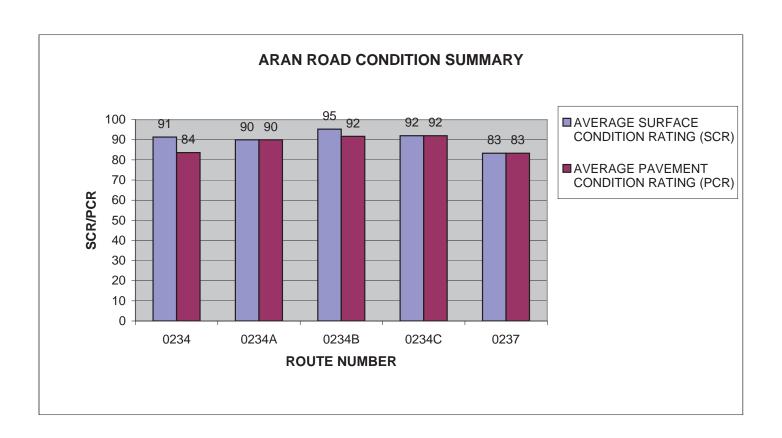
ROUTE	ROUTE NAME	FUNCT CLASS	ROUTE LENGTH		AVERAGE SURFACE CONDITION RATING (SCR)	AVERAGE PAVEMENT CONDITION RATING (PCR)
0225H	HI RD CAPE POINT CAMPGROUND CROSSOVER H	3	0.16	ASPHALT		78
0225I	HI RD CAPE POINT CAMPGROUND CROSSOVER I	3	0.19	ASPHALT	73	77
0225J	HI RD CAPE POINT CAMPGROUND CROSSOVER J	3	0.19	ASPHALT	81	81
0227	HI RD FRISCO CAMPGROUND PERIMETER LOOP	3	1.25	ASPHALT	86	76
0227A	HI RD FRISCO CAMPGROUND CROSSOVER A	3	0.27	ASPHALT	92	82



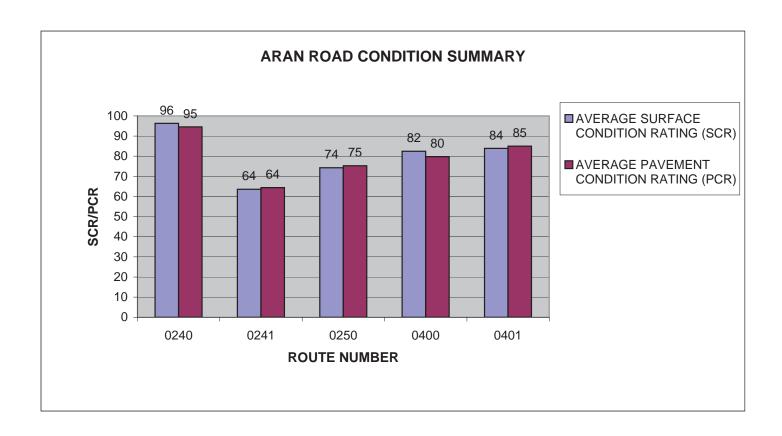
ROUTE		FUNCT	ROUTE	SURFACE	AVERAGE SURFACE CONDITION	AVERAGE PAVEMENT CONDITION
NUMBER	ROUTE NAME	CLASS	LENGTH	TYPE	RATING (SCR)	RATING (PCR)
0227B	HI RD FRISCO CAMPGROUND CROSSOVER B	3	0.23	ASPHALT	96	84
0227C	HI RD FRISCO CAMPGROUND CROSSOVER C	3	0.1	ASPHALT	95	88
0227D	HI RD FRISCO CAMPGROUND CROSSOVER D	3	0.09	ASPHALT	90	83
0227E	HI RD FRISCO CAMPGROUND CROSSOVER E	3	0.08	ASPHALT	95	95
0227F	HI RD FRISCO CAMPGROUND CROSSOVER F	3	0.11	ASPHALT	89	81



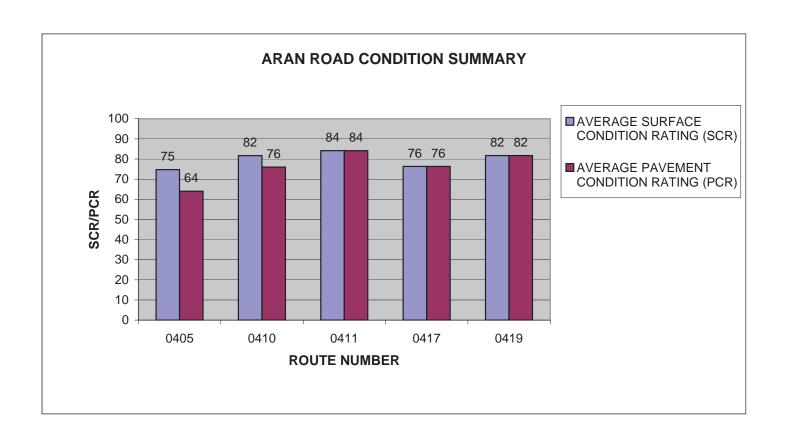
ROUTE NUMBER	ROUTE NAME	FUNCT CLASS	ROUTE LENGTH		AVERAGE SURFACE CONDITION RATING (SCR)	AVERAGE PAVEMENT CONDITION RATING (PCR)
TOWNER	OI RD OCRACOKE CAMPGROUND PERIMETER LOOP	CL/100	ELITOTTI	TITE	terrinto (bett)	RATING (FER)
0234	ROAD	3	0.74	ASPHALT	91	84
0234A	OI RD OCRACOKE CAMPGROUND CROSSOVER A	3	0.06	ASPHALT	90	90
0234B	OI RD OCRACOKE CAMPGROUND CROSSOVER B	3	0.07	ASPHALT	95	92
0234C	OI RD OCRACOKE CAMPGROUND CROSSOVER C	3	0.06	ASPHALT	92	92
0237	OI RD RAMP 52 PARKING AREA ACCESS	3	0.06	ASPHALT	83	83



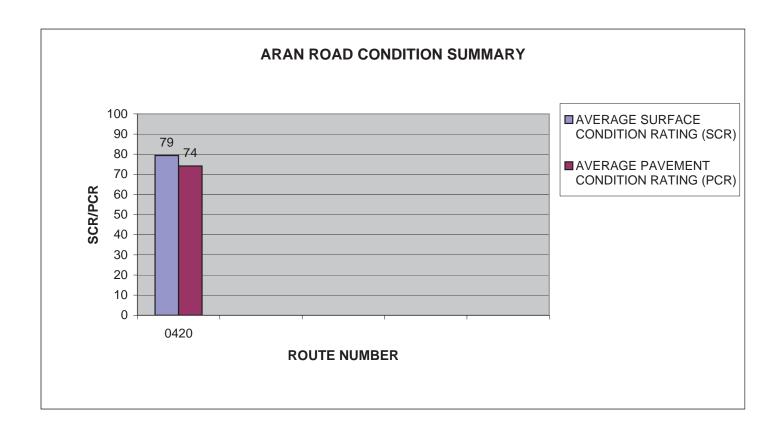
ROUTE		FUNCT	ROUTE	SURFACE	AVERAGE SURFACE CONDITION	AVERAGE PAVEMENT CONDITION
NUMBER	ROUTE NAME	CLASS	LENGTH	TYPE	RATING (SCR)	RATING (PCR)
0240	HI RD LIGHTHOUSE ACCESS ROAD	3	0.07	ASPHALT	96	95
0241	OI RD OCRACOKE RESIDENCE ROAD	5	0.24	ASPHALT	64	64
0250	HI RD OLD SITE ROAD	5	0.08	ASPHALT	74	75
0400	BI RD PARK SERVICE ROAD	5	0.39	ASPHALT	82	80
0401	BI RD OREGON INLET COAST GUARD ACCESS	5	0.25	ASPHALT	84	85



ROUTE NUMBER	ROUTE NAME	FUNCT CLASS	ROUTE LENGTH		AVERAGE SURFACE CONDITION RATING (SCR)	AVERAGE PAVEMENT CONDITION RATING (PCR)
	BI RD BODIE ISLAND SUB DISTRICT BONE YARD					
0405	ROAD	5	0.3	ASPHALT	75	64
0410	HI RD LOGGERHEAD LANE	5	1.06	ASPHALT	82	76
0411	HI RD CABIN ROAD	5	0.07	ASPHALT	84	84
0417	OI RD OCRACOKE RESIDENCE ACCESS	5	0.12	ASPHALT	76	76
0419	HI RD NEWMAN SCHOONER ENTRANCE ROAD	6	0.14	ASPHALT	82	82



					AVERAGE	AVERAGE
					SURFACE	PAVEMENT
ROUTE		FUNCT	ROUTE	SURFACE	CONDITION	CONDITION
NUMBER	ROUTE NAME	CLASS	LENGTH	TYPE	RATING (SCR)	RATING (PCR)
0420	HI RD NEWMAN SCHOONER LOOP ROAD	6	0.35	ASPHALT	79	74

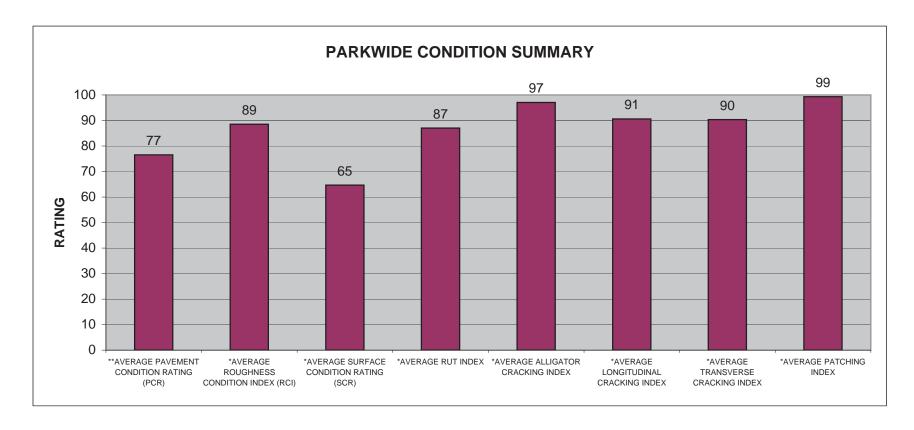


CAHA: PARKWIDE CONDITION SUMMARY

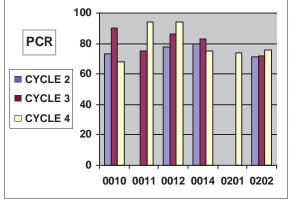
**AVERAGE	*AVERAGE	*AVERAGE		*AVERAGE	*AVERAGE	*AVERAGE	
PAVEMENT	ROUGHNESS	SURFACE		ALLIGATOR	LONGITUDINAL	TRANSVERSE	*AVERAGE
CONDITION	CONDITION	CONDITION	*AVERAGE	CRACKING	CRACKING	CRACKING	PATCHING
RATING (PCR)	INDEX (RCI)	RATING (SCR)	RUT INDEX	INDEX	INDEX	INDEX	INDEX
77	89	65	87	97	91	90	99

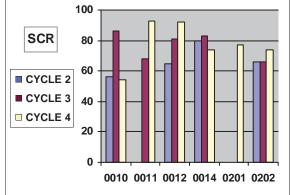
^{**} PCR Index is based on all ARAN-driven roads, parking areas, and manually rated routes.

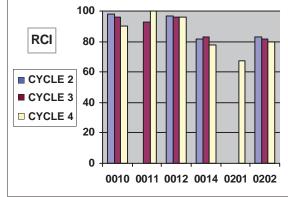
^{*} Index values are based on ARAN-driven roads only.



				PAV	VEMEN RATI		ONDTION PCR)	SUF	RFACI RATI		DITION CR)	ROUC		SS CO EX (R	ONDITION CI)	
ROUTE NUMBER	PAVED MILES	FROM MILEPOST	TO MILEPOST	CYCLE 2	CYCLE 3	CYCLE 4	PERCENT CHANGE	CYCLE 2	CYCLE 3	CYCLE 4	PERCENT CHANGE	CYCLE 2	CYCLE 3	CYCLE 4	PERCENT CHANGE	COMMENT
0010	5.28	0.00	5.28	73	90	68	-24%	56	86	54	-37%	98	96	90	-6%	
0011	0.18	0.00	0.18	N/A	75	94	+25%	N/A	68	93	+37%	N/A	93	100	+8%	
0012	2.67	0.00	2.67	78	86	94	+9%	65	81	92	+14%	97	96	96	0%	
0014	1.17	0.00	1.17	80	83	75	-10%	80	83	74	-11%	82	83	78	-6%	
0201	0.22	0.00	0.22	N/A	N/A	74	N/A	N/A	N/A	77	N/A	N/A	N/A	67	N/A	New ARAN driven route in Cycle 4.
0202	1.21	0.00	1.21	71	72	76	+6%	66	66	74	+12%	83	82	80	-2%	

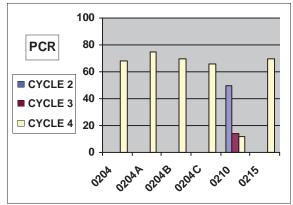


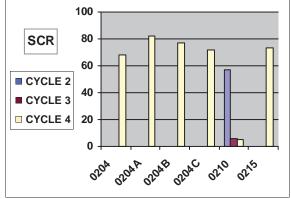


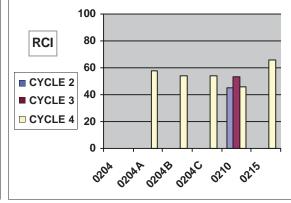


Cycle 4 Data Collected 3/18/2007 - 3/25/2007

				PAV	/EMEN RATI		ONDTION PCR)	SUF	E CON NG (S	IDITION SCR)	ROUG		SS CO EX (RO	NDITION CI)		
ROUTE NUMBER	PAVED MILES	FROM MILEPOST	TO MILEPOST	CYCLE 2	CYCLE 3	CYCLE 4	PERCENT CHANGE	CYCLE 2	CYCLE 3	CYCLE 4	PERCENT CHANGE	CYCLE 2	CYCLE 3	CYCLE 4	PERCENT CHANGE	COMMENT
0204	0.08	0.00	0.08	N/A	N/A	68	N/A	N/A	N/A	68	N/A	N/A	N/A	N/A	N/A	New ARAN driven route in Cycle 4. No RCI collected.
0204A	0.22	0.00	0.22	N/A	N/A	75	N/A	N/A	N/A	82	N/A	N/A	N/A	58	N/A	Separated from Route 0204.
0204B	0.31	0.00	0.31	N/A	N/A	70	N/A	N/A	N/A	77	N/A	N/A	N/A	54	N/A	Separated from Route 0204.
0204C	0.24	0.00	0.24	N/A	N/A	66	N/A	N/A	N/A	72	N/A	N/A	N/A	54	N/A	Separated from Route 0204.
0210	0.23	0.00	0.23	50	14	12	-14%	57	6	5	-17%	45	53	46	-13%	
0215	0.75	0.00	0.75	N/A	N/A	70	N/A	N/A	N/A	73	N/A	N/A	N/A	66	N/A	New ARAN driven route in Cycle 4.



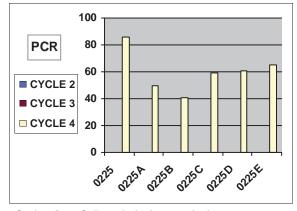


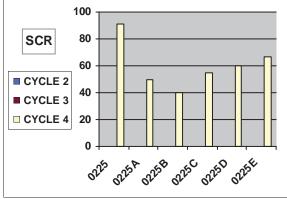


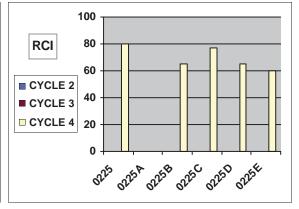
Cycle 4 Data Collected 3/18/2007 - 3/25/2007

Page 2 - 14

				PAV	/EMEN RATI		ONDTION PCR)	SUI	RFACE RATI		NDITION SCR)	ROUC		SS CO EX (RO	NDITION CI)	
ROUTE NUMBER	PAVED MILES	FROM MILEPOST	TO MILEPOST	CYCLE 2	CYCLE 3	CYCLE 4	PERCENT CHANGE	CYCLE 2	CYCLE 3	CYCLE 4	PERCENT CHANGE	CYCLE 2	CYCLE 3	CYCLE 4	PERCENT CHANGE	COMMENT
0225	1.40	0.00	1.40	N/A	N/A	86	N/A	N/A	N/A	91	N/A	N/A	N/A	80	N/A	New ARAN driven route in Cycle 4.
0225A	0.09	0.00	0.09	N/A	N/A	50	N/A	N/A	N/A	50	N/A	N/A	N/A	N/A	N/A	New ARAN driven route in Cycle 4. No RCI collected.
0225B	0.11	0.00	0.11	N/A	N/A	41	N/A	N/A	N/A	40	N/A	N/A	N/A	65	N/A	New ARAN driven route in Cycle 4.
0225C	0.13	0.00	0.13	N/A	N/A	59	N/A	N/A	N/A	55	N/A	N/A	N/A	77	N/A	New ARAN driven route in Cycle 4.
0225D	0.14	0.00	0.14	N/A	N/A	61	N/A	N/A	N/A	60	N/A	N/A	N/A	65	N/A	New ARAN driven route in Cycle 4.
0225E	0.15	0.00	0.15	N/A	N/A	65	N/A	N/A	N/A	67	N/A	N/A	N/A	60	N/A	New ARAN driven route in Cycle 4.



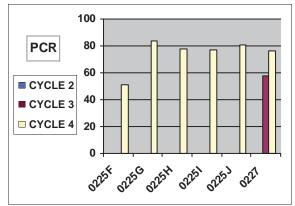


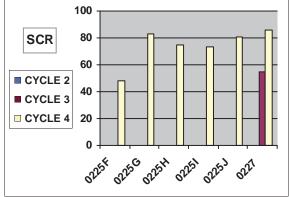


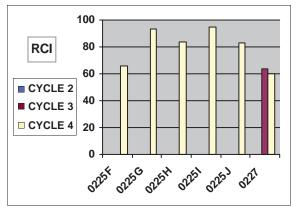
Cycle 4 Data Collected 3/18/2007 - 3/25/2007

Page 2 - 15

				PAV	/EMEN RATI		ONDTION PCR)	SUI	RFACE RATI		NDITION SCR)	ROUC		SS CC EX (R	ONDITION CI)	
ROUTE NUMBER	PAVED MILES	FROM MILEPOST	TO MILEPOST	CYCLE 2	CYCLE 3	CYCLE 4	PERCENT CHANGE	CYCLE 2	CYCLE 3	CYCLE 4	PERCENT CHANGE	CYCLE 2	CYCLE 3	CYCLE 4	PERCENT CHANGE	COMMENT
0225F	0.14	0.00	0.14	N/A	N/A	51	N/A	N/A	N/A	48	N/A	N/A	N/A	66	N/A	New ARAN driven route in Cycle 4.
0225G	0.12	0.00	0.12	N/A	N/A	84	N/A	N/A	N/A	83	N/A	N/A	N/A	93	N/A	New ARAN driven route in Cycle 4.
0225H	0.16	0.00	0.16	N/A	N/A	78	N/A	N/A	N/A	75	N/A	N/A	N/A	84	N/A	New ARAN driven route in Cycle 4.
0225I	0.19	0.00	0.19	N/A	N/A	77	N/A	N/A	N/A	73	N/A	N/A	N/A	95	N/A	New ARAN driven route in Cycle 4.
0225J	0.19	0.00	0.19	N/A	N/A	81	N/A	N/A	N/A	81	N/A	N/A	N/A	83	N/A	New ARAN driven route in Cycle 4.
0227	1.25	0.00	1.25	N/A	58	76	+31%	N/A	55	86	+56%	N/A	64	60	-6%	



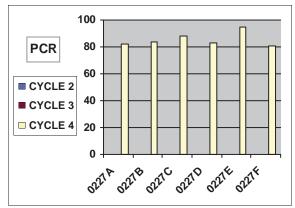


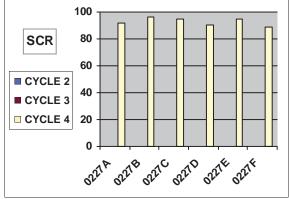


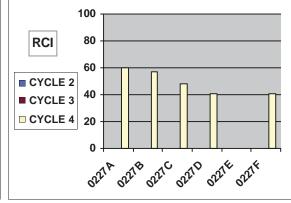
Cycle 4 Data Collected 3/18/2007 - 3/25/2007

Page 2 - 16

				PAV	VEMEN RATI		NDTION (CR)	SUI	RFACE RATI		NDITION SCR)	ROUG		SS CO EX (R	ONDITION CI)	
ROUTE NUMBER	PAVED MILES	FROM MILEPOST	TO MILEPOST	CYCLE 2	CYCLE 3	CYCLE 4	PERCENT CHANGE	CYCLE 2	CYCLE 3	CYCLE 4	PERCENT CHANGE	CYCLE 2	CYCLE 3	CYCLE 4	PERCENT CHANGE	COMMENT
0227A	0.27	0.00	0.27	N/A	N/A	82	N/A	N/A	N/A	92	N/A	N/A	N/A	60	N/A	New ARAN driven route in Cycle 4.
0227B	0.23	0.00	0.23	N/A	N/A	84	N/A	N/A	N/A	96	N/A	N/A	N/A	57	N/A	New ARAN driven route in Cycle 4.
0227C	0.10	0.00	0.10	N/A	N/A	88	N/A	N/A	N/A	95	N/A	N/A	N/A	48	N/A	New ARAN driven route in Cycle 4.
0227D	0.09	0.00	0.09	N/A	N/A	83	N/A	N/A	N/A	90	N/A	N/A	N/A	41	N/A	New ARAN driven route in Cycle 4.
0227E	0.08	0.00	0.08	N/A	N/A	95	N/A	N/A	N/A	95	N/A	N/A	N/A	N/A	N/A	New ARAN driven route in Cycle 4. No RCI collected.
0227F	0.11	0.00	0.11	N/A	N/A	81	N/A	N/A	N/A	89	N/A	N/A	N/A	41	N/A	New ARAN driven route in Cycle 4.



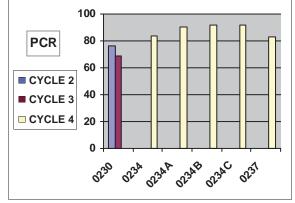


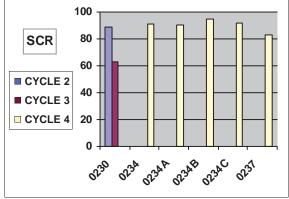


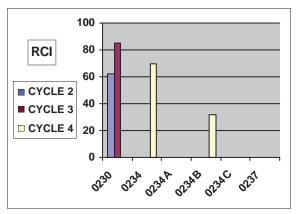
Cycle 4 Data Collected 3/18/2007 - 3/25/2007

Page 2 - 17

				PAV		NT CO NG (Po	NDTION CR)	SUI		E CON NG (S	DITION CR)	ROUC		SS CO EX (RO	NDITION CI)	
ROUTE NUMBER	PAVED MILES	FROM MILEPOST	TO MILEPOST	CYCLE 2	CYCLE 3	CYCLE 4	PERCENT CHANGE	CYCLE 2	CYCLE 3	CYCLE 4	PERCENT CHANGE	CYCLE 2	CYCLE 3	CYCLE 4	PERCENT CHANGE	COMMENT
0230	0.38	0.00	0.38	76	69	N/A	N/A	89	63	N/A	N/A	62	85	N/A	N/A	Route not collected in Cycle 4.
0234	0.74	0.00	0.74	N/A	N/A	84	N/A	N/A	N/A	91	N/A	N/A	N/A	70	N/A	Separated from Route 0234.
0234A	0.06	0.00	0.06	N/A	N/A	90	N/A	N/A	N/A	90	N/A	N/A	N/A	N/A	N/A	Separated from Route 0234. RCI not collected.
0234B	0.07	0.00	0.07	N/A	N/A	92	N/A	N/A	N/A	95	N/A	N/A	N/A	32	N/A	Separated from Route 0234.
0234C	0.06	0.00	0.06	N/A	N/A	92	N/A	N/A	N/A	92	N/A	N/A	N/A	N/A	N/A	Separated from Route 0234. RCI not collected.
0237	0.06	0.00	0.06	N/A	N/A	83	N/A	N/A	N/A	83	N/A	N/A	N/A	N/A	N/A	Route not collected in Cycle 3. RCI not collected.



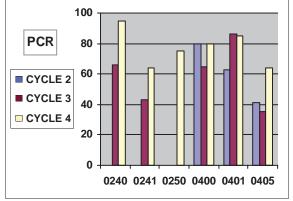


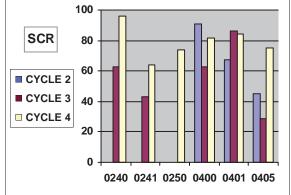


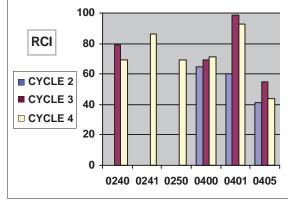
Cycle 4 Data Collected 3/18/2007 - 3/25/2007

Page 2 - 18

				PAV	/EMEN RATI		ONDTION PCR)	SUR	RFACE RATI		IDITION SCR)	ROUG		SS CC EX (R	ONDITION CI)	
ROUTE NUMBER	PAVED MILES	FROM MILEPOST	TO MILEPOST	CYCLE 2	CYCLE 3	CYCLE 4	PERCENT CHANGE	CYCLE 2	CYCLE 3	CYCLE 4	PERCENT CHANGE	CYCLE 2	CYCLE 3	CYCLE 4	PERCENT CHANGE	COMMENT
0240	0.07	0.00	0.07	N/A	66	95	+44%	N/A	63	96	+52%	N/A	79	69	-13%	
0241	0.24	0.00	0.24	N/A	43	64	+49%	N/A	43	64	+49%	N/A	N/A	86	N/A	No RCI collected in Cycle 3.
0250	0.08	0.00	0.08	N/A	N/A	75	N/A	N/A	N/A	74	N/A	N/A	N/A	69	N/A	New ARAN driven route in Cycle 4.
0400	0.39	0.00	0.39	80	65	80	+23%	91	63	82	+30%	65	69	71	+3%	
0401	0.25	0.00	0.25	63	86	85	-1%	67	86	84	-2%	60	99	93	-6%	
0405	0.30	0.00	0.30	41	35	64	+83%	45	29	75	+159%	41	55	44	-20%	

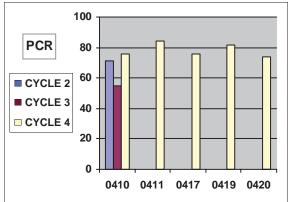


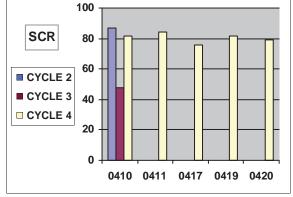


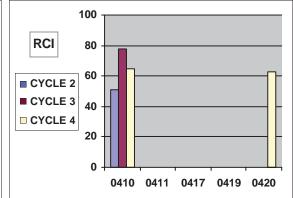


Cycle 4 Data Collected 3/18/2007 - 3/25/2007

				PAV	/EMEN RATI		ONDTION PCR)	SUI	RFACE RATI		NDITION SCR)	ROUC		SS CO EX (RO	NDITION CI)	
ROUTE NUMBER	PAVED MILES	FROM MILEPOST	TO MILEPOST	CYCLE 2	CYCLE 3	CYCLE 4	PERCENT CHANGE	CYCLE 2	CYCLE 3	CYCLE 4	PERCENT CHANGE	CYCLE 2	CYCLE 3	CYCLE 4	PERCENT CHANGE	COMMENT
0410	1.06	0.00	1.06	71	55	76	+38%	87	48	82	+71%	51	78	65	-17%	
0411	0.07	0.00	0.07	N/A	N/A	84	N/A	N/A	N/A	84	N/A	N/A	N/A	N/A	N/A	New ARAN driven route in Cycle 4. No RCI collected.
0417	0.12	0.00	0.12	N/A	N/A	76	N/A	N/A	N/A	76	N/A	N/A	N/A	N/A	N/A	New ARAN driven route in Cycle 4. No RCI collected.
0419	0.14	0.00	0.14	N/A	N/A	82	N/A	N/A	N/A	82	N/A	N/A	N/A	N/A	N/A	New ARAN driven route in Cycle 4. No RCI collected.
0420	0.35	0.00	0.35	N/A	N/A	74	N/A	N/A	N/A	79	N/A	N/A	N/A	63	N/A	New ARAN driven route in Cycle 4.





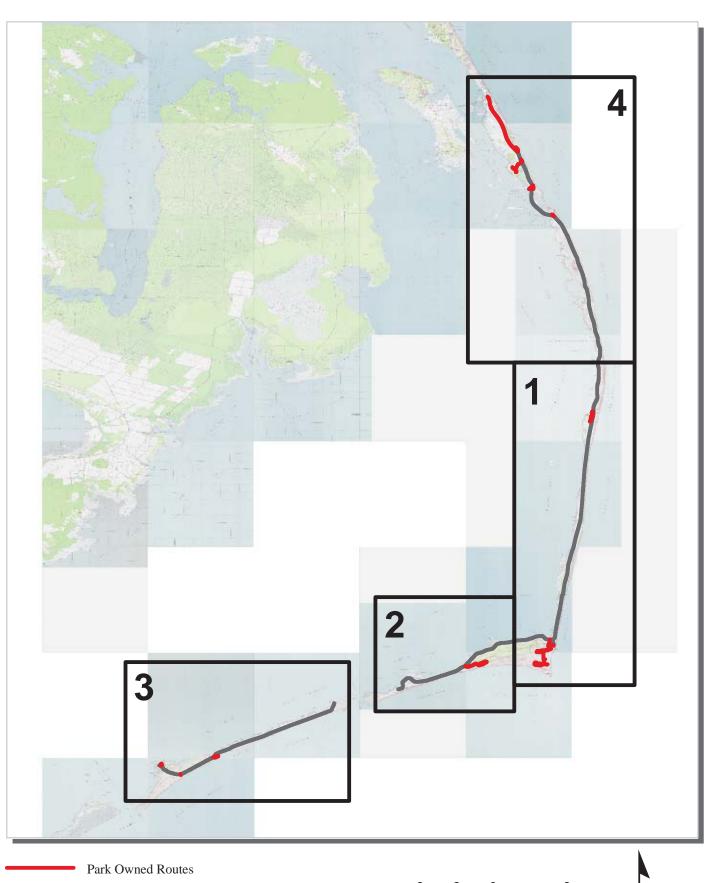


Cycle 4 Data Collected 3/18/2007 - 3/25/2007

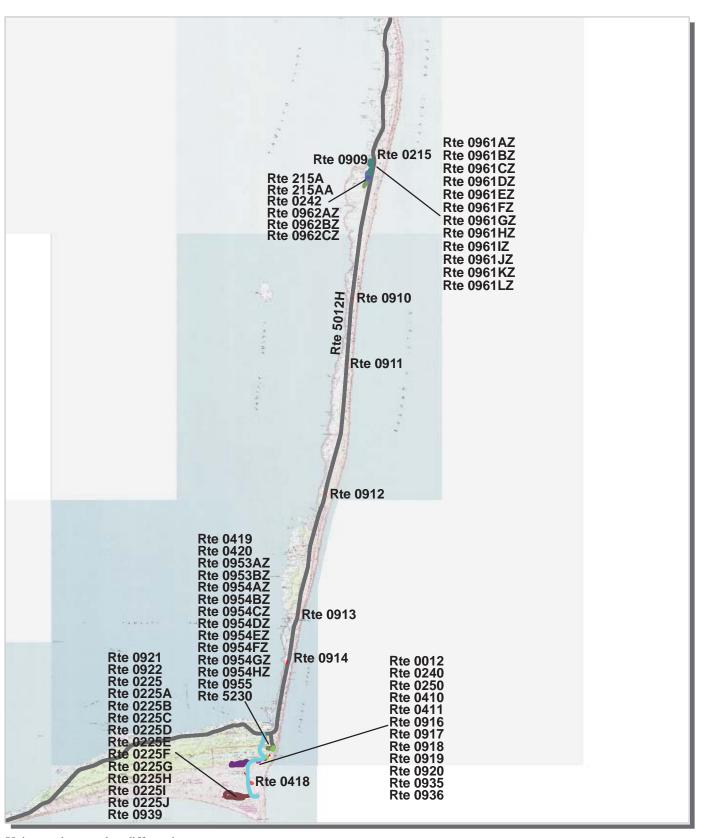
Cape Hatteras National Seashore

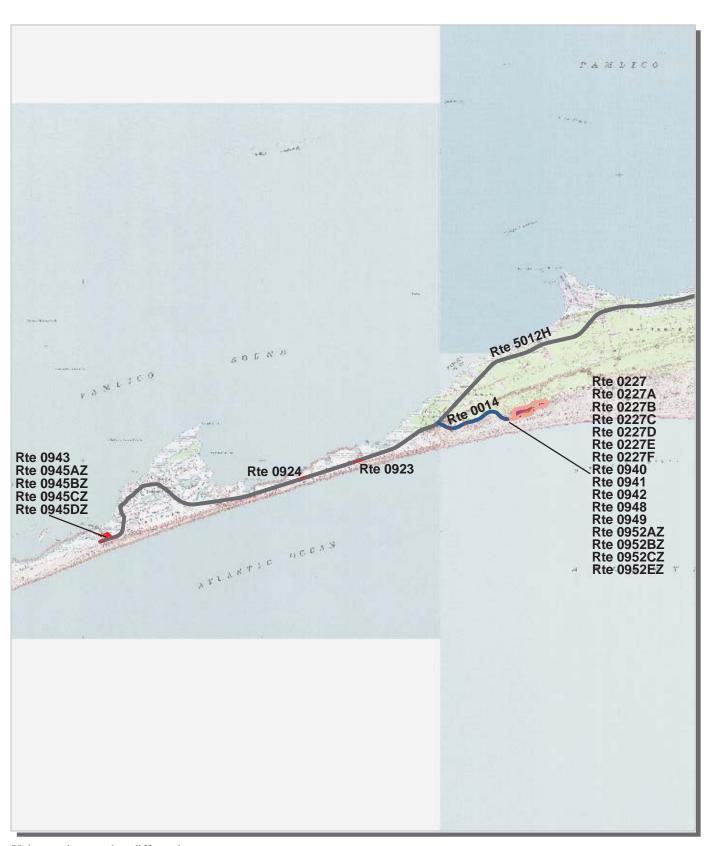


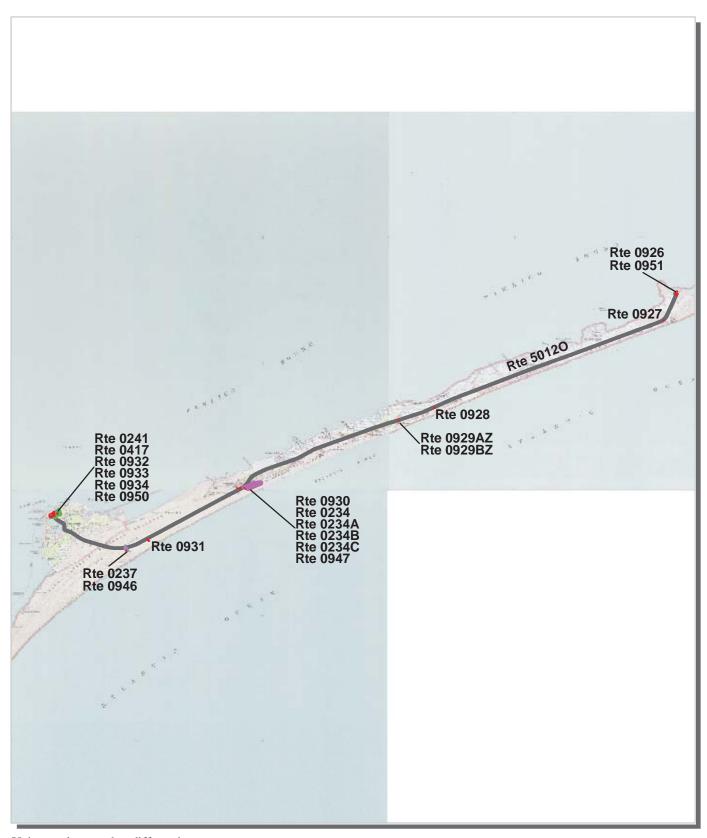
Section 3
Park Route Location / Condition
Maps

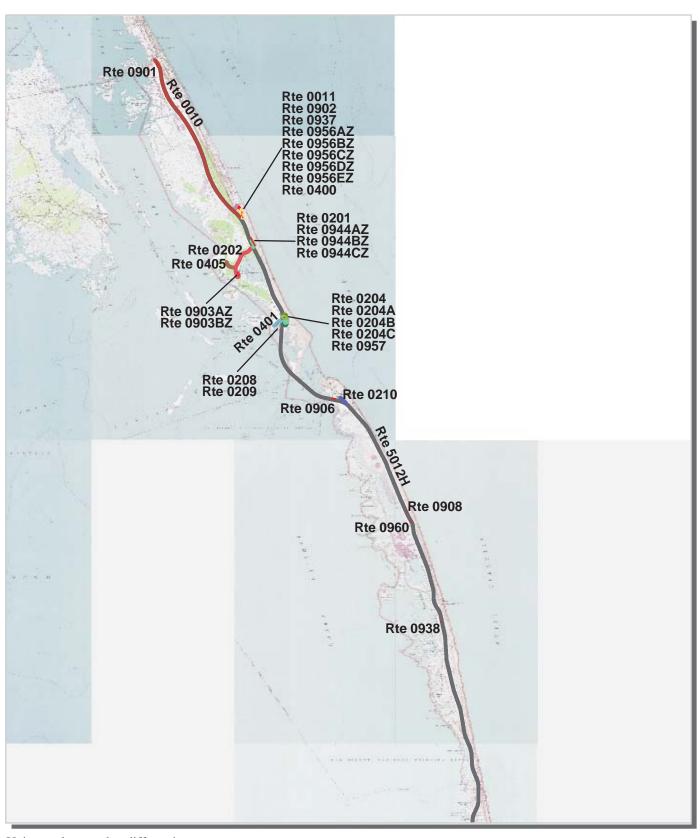




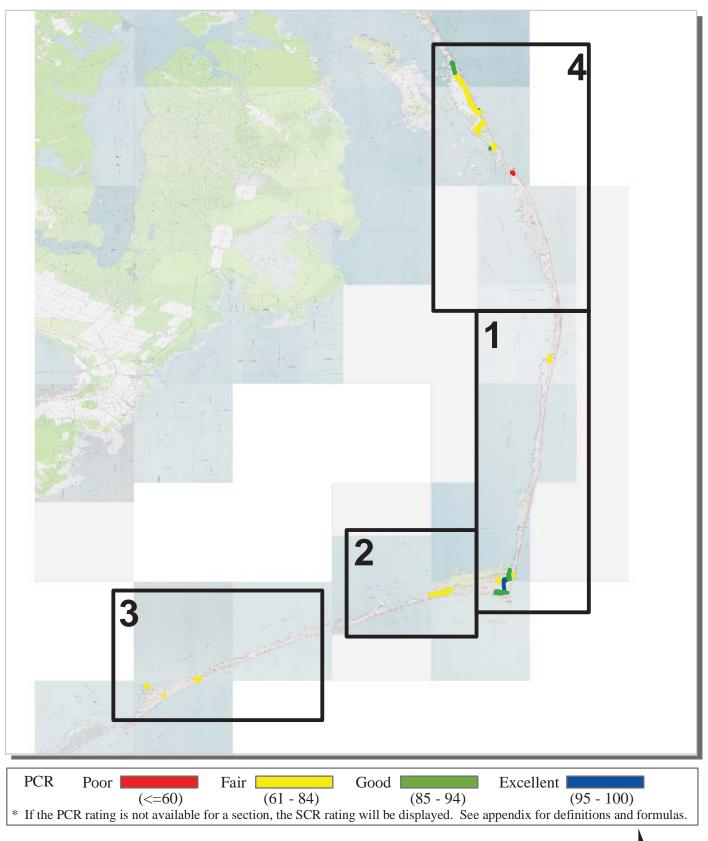




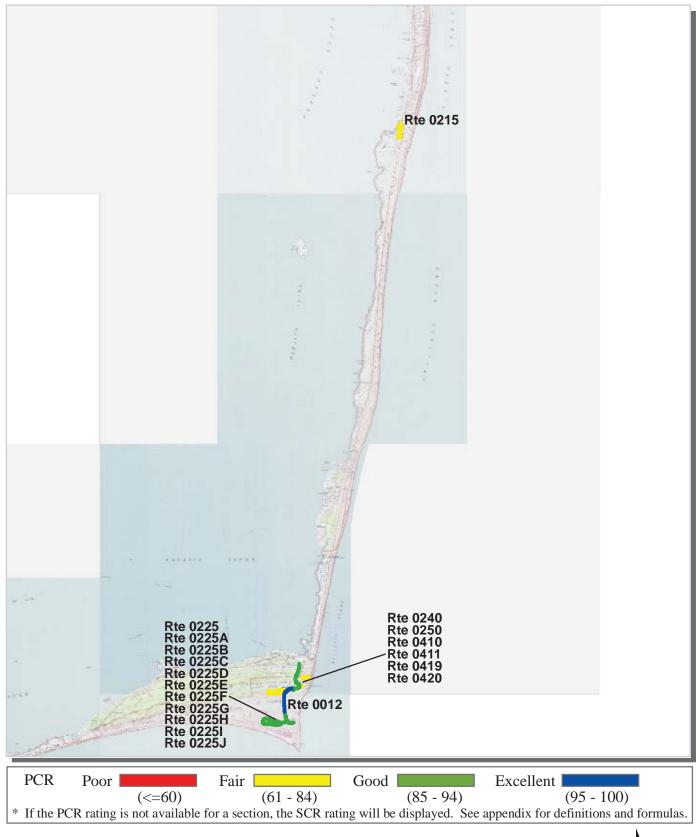


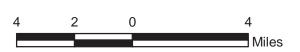


Cape Hatteras National Seashore Route Condition Map PCR - Mile by Mile Key Map



Cape Hatteras National Seashore Route Condition Map PCR - Mile by Mile Area 1





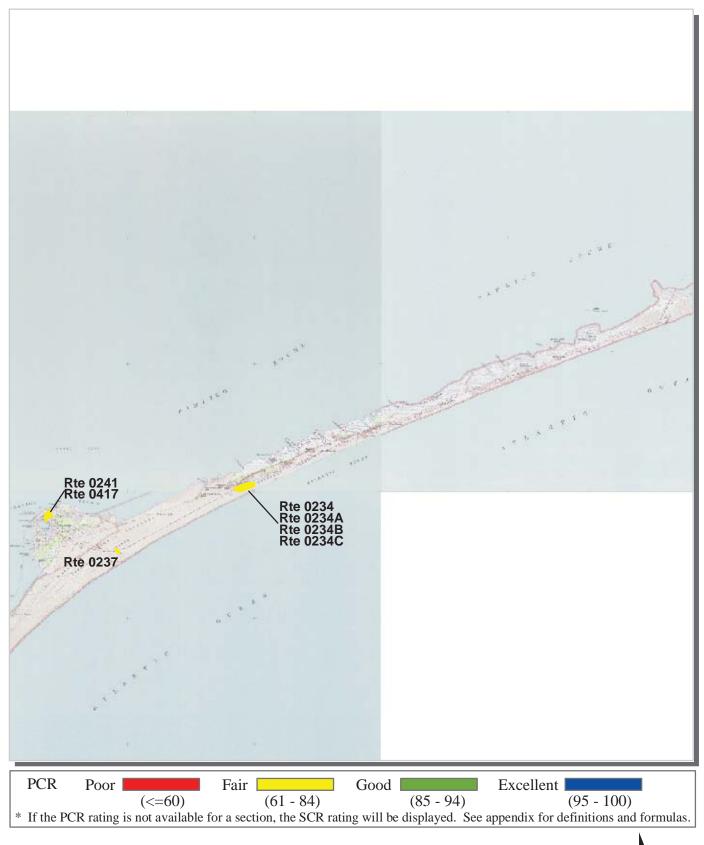
3-7

Cape Hatteras National Seashore Route Condition Map PCR - Mile by Mile Area 2

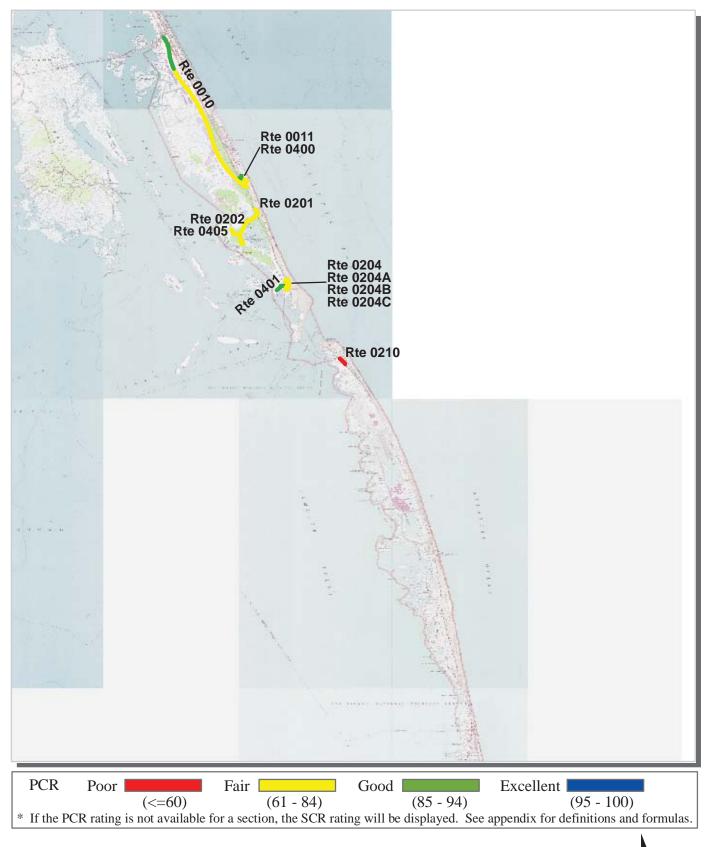


3-8

Cape Hatteras National Seashore Route Condition Map PCR - Mile by Mile Area 3



Cape Hatteras National Seashore Route Condition Map PCR - Mile by Mile Area 4



Cape Hatteras National Seashore



Section 4
Park Route Inventory

Road Inventory Program 06/05/2008

(Numerical By Route #)

Shading Color Key: Red text denotes approx. mileage

White = Paved Routes, ARAN Driven Yellow = Unpaved Routes, ARAN not Driven

** Unpaved Routes displayed on report were obtained from FMSS database and not inventoried by Road Inventory Program (RIP)

Blue = All Paved Parking Areas

Green = All Unpaved Parking Areas

Grey = Paved Routes, ARAN not Driven

Black = Paved State, Local or Private non-NPS Routes, ARAN Driven

= Concession Route Flag ON

CAHA

CAPE HATTERAS NATIONAL SEASHORE

Rte. No.	FMSS No.	Concess Route	Route Name	Route De From	escription To	Maint. District	Paved Miles	Un- Paved Miles	Total Route Length	Func. Class	Rte. Lanes	Manual Rated SQ/FT	Surf. Type	Area Maps
0010	28946		BI RD BODIE ISLAND ENTRANCE ROAD	FROM INTERSECTION WITH SR 12 AT NORTH ENTRANCE	TO END AT ROUTE 0404 ON RIGHT BEGIN ROUTE 5012H	BODIE ISLAND	4.940	0.000	4.940	1		0	AS	4
0011	28947		BI RD S OLD OREGON INLET ROAD	FROM ROUTE 0010 AT MP 4.69 ON LEFT	TO JUST PAST ROUTE 0400 AT SIGN FOR HATTERAS SUBDIVISION	BODIE ISLAND	0.180	0.000	0.180	1		0	AS	4
0012	28675		HI RD LIGHTHOUSE ROAD	FROM 5012H AT MP 42.02 ON LEFT	TO END AT ROUTE 0921	HATTERAS ISLAND	2.560	0.000	2.560	1		0	AS	1
0014	28827		HI RD FRISCO CAMPGROUND ACCESS / BILLY MITCHELL ROAD	FROM ROUTE 5012H AT MP 53.426 ON LEFT	TO ROUTE 0227	HATTERAS ISLAND	1.060	0.000	1.060	2		0	AS	2
0201	28919		BI RD COQUINA BEACH ACCESS	FROM ROUTE 5012H AT MP 0.93 ON LEFT (ACROSS FROM ROUTE 0202)	TO END AT ROUTE 0944C	BODIE ISLAND	0.220	0.000	0.220	3		0	AS	4
0202	28930		BI RD BAY DRIVE	FROM ROUTE 5012H AT MP 0.93 ON RIGHT (ACROSS FROM ROUTE 0201)	TO END OF LOOP	BODIE ISLAND	1.210	0.000	1.210	3		0	AS	4
0204	28951		BI RD OREGON INLET CAMPGROUND ENTRANCE ROAD	FROM ROUTE 5012H AT MP 3.04 ON LEFT	TO END AT ROUTE 0204A ON LEFT AND ROUTE 0204B AHEAD	BODIE ISLAND	0.080	0.000	0.080	3		0	AS	4
0204A	28951		BI RD OREGON INLET CAMPGROUND LOOP A	FROM END OF ROUTE 0204 AT MP 0.08 ON LEFT	TO ROUTE 0204 AT MP 0.05 ON LEFT	BODIE ISLAND	0.220	0.000	0.220	3		0	AS	4
0204B	28951		BI RD OREGON INLET CAMPGROUND LOOP B	FROM END OF ROUTE 0204 (AHEAD)	TO ROUTE 0204 AT MP 0.08 ON RIGHT	BODIE ISLAND	0.310	0.000	0.310	3		0	AS	4
0204C	28951		BI RD OREGON INLET CAMPGROUND LOOP C	FROM ROUTE 0204B AT MP 0.13 ON LEFT	TO ROUTE 0204B AT MP 0.20 ON LEFT	BODIE ISLAND	0.240	0.000	0.240	3		0	AS	4
0208	28950		BI RD OREGON INLET MARINA ACCESS AND PARKING	FROM ROUTE 0401 AT MP 0.04 ON LEFT	TO END	BODIE ISLAND	1.244	0.000	1.244	3		144,404	AS	4
0209	28953		BI RD OREGON INLET SMALL BOAT ACCESS AND PARKING	FROM ROUTE 0401 AT MP 0.05 ON LEFT	TO END	BODIE ISLAND	1.110	0.000	1.110	3		129,345	AS	4
0210	28952		BI RD PEA ISLAND DAY USE ROAD	FROM ROUTE 5012H AT MP 6.3 ON LEFT	TO END	BODIE ISLAND	0.230	0.000	0.230	3		0	AS	4
0211	28956		BI RD PEA ISLAND BEACH ACCESS	FROM ROUTE 0210 AT MP 0.00 ON	TO END	BODIE ISLAND	0.000	0.110	0.110	3		0	GR	
0215	28958		BI RD SALVO DAY USE ACCESS	FROM ROUTE 5012H AT MP 23.33 ON RIGHT	TO END OF LOOP	BODIE ISLAND	0.750	0.000	0.750	3		0	AS	1
0215A	111032		BI RD SALVO DAY USE ACCESS ROAD A	FROM ROUTE 0215 AT MP 0.09 ON LEFT	TO ROUTE 0215 AT MP 0.09 ON LEFT	BODIE ISLAND	0.760	0.000	0.760	3		42,134	AS	1
]							

Page 1 of 12

Road Inventory Program 06/05/2008

(Numerical By Route #)

Shading Color Key: Red text denotes approx. mileage White = Paved Routes, ARAN Driven

Yellow = Unpaved Routes, ARAN not Driven

Blue = All Paved Parking Areas

Green = All Unpaved Parking Areas

Grey = Paved Routes, ARAN not Driven

Black = Paved State, Local or Private non-NPS Routes, ARAN Driven

=

= Concession Route Flag ON

CAHA

CAPE HATTERAS NATIONAL SEASHORE

Rte. No.	FMSS No.	Concess Route	Route Name	Route D	escription To	Maint. District	Paved Miles	Un- Paved Miles	Total Route Length	Func. Class	Rte. Lanes	Manual Rated SQ/FT	Surf. Type	Area Maps
0215AA	111020		BI RD SALVO DAY USE ACCESS ROAD CROSSOVER	FROM ROUTE 0215A AT MP 0.2 ON LEFT	TO ROUTE 0215A AT MP 0.6 ON LEFT	BODIE ISLAND	0.050	0.000	0.050	3		2,772	AS	1
0225	28787		HI RD CAPE POINT CAMPGROUND PERIMETER LOOP ROAD	FROM ROUTE 0012 AT MP 2.34 ON RIGHT	TO END OF LOOP	HATTERAS ISLAND	1.400	0.000	1.400	3		0	AS	1
0225A	111022		HI RD CAPE POINT CAMPGROUND CROSSOVER A	FROM ROUTE 0225 AT MP 0.23 ON LEFT	TO ROUTE 0225 AT MP 1.32 ON LEFT	HATTERAS ISLAND	0.090	0.000	0.090	3		0	AS	1
0225B	111023		HI RD CAPE POINT CAMPGROUND CROSSOVER B	FROM ROUTE 0225 AT MP 0.26 ON LEFT	TO ROUTE 0225 AT MP 1.27 ON LEFT	HATTERAS ISLAND	0.110	0.000	0.110	3		0	AS	1
0225C	111024		HI RD CAPE POINT CAMPGROUND CROSSOVER C	FROM ROUTE 0225 AT MP 0.31 ON LEFT	TO ROUTE 0225 AT MP 1.23 ON LEFT	HATTERAS ISLAND	0.130	0.000	0.130	3		0	AS	1
0225D	111025		HI RD CAPE POINT CAMPGROUND CROSSOVER D	FROM ROUTE 0225 AT MP 0.35 ON LEFT	TO ROUTE 0225 AT MP 1.19 ON LEFT	HATTERAS ISLAND	0.140	0.000	0.140	3		0	AS	1
0225E	111026		HI RD CAPE POINT CAMPGROUND CROSSOVER E	FROM ROUTE 0225 AT MP 0.40 ON LEFT	TO ROUTE 0225 AT MP 1.14 ON LEFT	HATTERAS ISLAND	0.150	0.000	0.150	3		0	AS	1
0225F	111027		HI RD CAPE POINT CAMPGROUND CROSSOVER F	FROM ROUTE 0225 AT MP 0.45 ON LEFT	TO ROUTE 0225 AT MP 1.11 ON LEFT	HATTERAS ISLAND	0.140	0.000	0.140	3		0	AS	1
0225G	111028		HI RD CAPE POINT CAMPGROUND CROSSOVER G	FROM ROUTE 0225 AT MP 0.50 ON LEFT	TO ROUTE 0225 AT MP 1.04 ON LEFT	HATTERAS ISLAND	0.120	0.000	0.120	3		0	AS	1
0225H	111029		HI RD CAPE POINT CAMPGROUND CROSSOVER H	FROM ROUTE 0225 AT MP .54 ON LEFT	TO ROUTE 0225 AT MP .10 ON LEFT	HATTERAS ISLAND	0.160	0.000	0.160	3		0	AS	1
0225I	111030		HI RD CAPE POINT CAMPGROUND CROSSOVER I	FROM ROUTE 0225 AT MP 0.59 ON LEFT	TO ROUTE 0225 AT MP 0.94 ON LEFT	HATTERAS ISLAND	0.190	0.000	0.190	3		0	AS	1
0225J	111031		HI RD CAPE POINT CAMPGROUND CROSSOVER J	FROM ROUTE 0225 AT MP 0.64 ON LEFT	TO ROUTE 0225 AT MP 0.89 ON LEFT	HATTERAS ISLAND	0.190	0.000	0.190	3		0	AS	1
0227	28695		HI RD FRISCO CAMPGROUND PERIMETER LOOP ROAD	FROM END OF ROUTE 0014	TO END OF LOOP	HATTERAS ISLAND	1.250	0.000	1.250	3		0	AS	2
0227A	28695		HI RD FRISCO CAMPGROUND CROSSOVER A	FROM ROUTE 0227 AT MP 0.15 ON LEFT	TO ROUTE 0227B AT MP 0.21 ON LEFT	HATTERAS ISLAND	0.270	0.000	0.270	3		0	AS	2

Page 2 of 12

^{**} Unpaved Routes displayed on report were obtained from FMSS database and not inventoried by Road Inventory Program (RIP)

Road Inventory Program 06/05/2008

(Numerical By Route #)

Shading Color Key: Red text denotes approx. mileage White = Paved Routes, ARAN Driven Yellow = Unpaved Routes, ARAN not Driven

** Unpaved Routes displayed on report were obtained from FMSS database and not inventoried by Road Inventory Program (RIP)

Blue = All Paved Parking Areas

Green = All Unpaved Parking Areas

Page 3 of 12

Grey = Paved Routes, ARAN not Driven

Black = Paved State, Local or Private non-NPS Routes, ARAN Driven

=

= Concession Route Flag ON

CAHA

Rte.	FMSS	ess	Route Name	Route De	escription	Maint.	Paved	Un- Paved	Total Route	Func.	Rte.	Manual	Surf.	Area
No.	No.	Concess	Route Name	From	То	District	Miles	Miles	Length	Class	Lanes	Rated SQ/FT	Туре	Maps
0227B	28695		HI RD FRISCO CAMPGROUND CROSSOVER B	FROM ROUTE 0227 AT MP 0.18 ON LEFT	TO ROUTE 0227 AT MP 0.90 ON LEFT	HATTERAS ISLAND	0.230	0.000	0.230	3		0	AS	2
0227C	28695		HI RD FRISCO CAMPGROUND CROSSOVER C	FROM ROUTE 0227 AT MP 0.40 ON LEFT	TO ROUTE 0227 AT MP 0.86 ON LEFT	HATTERAS ISLAND	0.100	0.000	0.100	3		0	AS	2
0227D	28695		HI RD FRISCO CAMPGROUND CROSSOVER D	FROM ROUTE 0227 AT MP 0.45 ON LEFT	TO ROUTE 0227 AT MP 0.81 ON LEFT	HATTERAS ISLAND	0.090	0.000	0.090	3		0	AS	2
0227E	28695		HI RD FRISCO CAMPGROUND CROSSOVER E	FROM ROUTE 0227 AT MP 0.49 ON LEFT	TO ROUTE 0227 AT MP 0.76 ON LEFT	HATTERAS ISLAND	0.080	0.000	0.080	3		0	AS	2
0227F	28695		HI RD FRISCO CAMPGROUND CROSSOVER F	FROM ROUTE 0227 AT MP 0.52 ON LEFT	TO ROUTE 0227 AT MP 0.72 ON LEFT	HATTERAS ISLAND	0.110	0.000	0.110	3		0	AS	2
0234	29715		OI RD OCRACOKE CAMPGROUND PERIMETER LOOP ROAD	FROM ROUTE 50120 AT MP 0.00 ON LEFT	TO END OF LOOP	OCRACOKE ISLAND	0.740	0.000	0.740	3		0	AS	3
0234A	29715		OI RD OCRACOKE CAMPGROUND CROSSOVER A	FROM ROUTE 0234 AT MP 0.16 ON LEFT	TO ROUTE 0234 AT MP 0.67 ON LEFT	OCRACOKE ISLAND	0.060	0.000	0.060	3		0	AS	3
0234B	29715		OI RD OCRACOKE CAMPGROUND CROSSOVER B	FROM ROUTE 0234 AT MP 0.25 ON LEFT	TO ROUTE 0234 AT MP 0.58 ON LEFT	OCRACOKE ISLAND	0.070	0.000	0.070	3		0	AS	3
0234C	29715		OI RD OCRACOKE CAMPGROUND CROSSOVER C	FROM ROUTE 0234 AT MP 0.30 ON LEFT	TO ROUTE 0234 AT MP 0.52 ON LEFT	OCRACOKE ISLAND	0.060	0.000	0.060	3		0	AS	3
0237	29716		OI RD RAMP 52 PARKING AREA ACCESS	FROM ROUTE 50120 AT MP 70.57 ON LEFT	TO END AT RAMP 52	OCRACOKE ISLAND	0.060	0.000	0.060	3		0	AS	3
0240	35798		HI RD LIGHTHOUSE ACCESS ROAD	FROM ROUTE 0012 AT MP 1.03 ON LEFT	TO ROUTE 0936	HATTERAS ISLAND	0.070	0.000	0.070	3		0	AS	1
0241	29668		OI RD OCRACOKE RESIDENCE ROAD	FROM ROUTE 50120 AT MP 72.19 ON RIGHT	TO END	OCRACOKE ISLAND	0.240	0.000	0.240	5		0	AS	3
0242	111019		BI RD SALVO CAMPGROUND RESIDENCE ROAD	FROM ROUTE 0215A AT MP 0.38 ON RIGHT	TO END	BODIE ISLAND	0.140	0.000	0.140	5		7,762	AS	1
0250	111018		HI RD OLD SITE ROAD	FROM ROUTE 0012 AT MP 0.80 ON LEFT	TO ROUTE 0935 AHEAD AND ROUTE 0916 ON LEFT	HATTERAS ISLAND	0.080	0.000	0.080	5		0	AS	1
0251	28790		HI RD CAPE POINT INTERDUNAL ROAD	FROM ROUTE	то	HATTERAS ISLAND	0.000	1.400	1.400	4		0	GR	

Road Inventory Program 06/05/2008 (Numerical By Route #)

Shading Color Key: Red text denotes approx. mileage

White = Paved Routes, ARAN Driven Yellow = Unpaved Routes, ARAN not Driven Blue = All Paved Parking Areas

Green = All Unpaved Parking Areas

Page 4 of 12

Grey = Paved Routes, ARAN not Driven

Black = Paved State, Local or Private non-NPS Routes, ARAN Driven

= Concession Route Flag ON

** Unpaved Routes displayed on report were obtained from FMSS database and not inventoried by Road Inventory Program (RIP)

CAHA

Rte. No.	FMSS No.	Concess	Route Name	Route Descr From	iption To	Maint. District	Paved Miles	Un- Paved Miles	Total Route Length	Func. Class	Rte. Lanes	Manual Rated SQ/FT	Surf. Type	Area Maps
0252	28792		HI RD CAPE POINT	FROM ROUTE	ТО	HATTERAS	0.000	4.200	4.200	4		0	GR	
0232	20792		OPEN PONDS ROAD	TROMROUTE	10	ISLAND	0.000	4.200	4.200	4		0	GK	
0253	28856		HI RMP RAMP 27	FROM ROUTE	ТО	HATTERAS ISLAND	0.000	0.100	0.100	4		0	GR	
0254	28858		HI RMP RAMP 30	FROM ROUTE	то	HATTERAS ISLAND	0.000	0.100	0.100	4		0	GR	
0255	28860		HI RMP RAMP 34	FROM ROUTE	то	HATTERAS ISLAND	0.000	0.100	0.100	4		0	GR	
0256	28861		HI RMP RAMP 38	FROM ROUTE	ТО	HATTERAS ISLAND	0.000	0.100	0.100	4		0	GR	
0257	28862		HI RMP RAMP 43	FROM ROUTE	то	HATTERAS ISLAND	0.000	0.100	0.100	4		0	GR	
0258	28863		HI RMP RAMP 44	FROM ROUTE	ТО	HATTERAS ISLAND	0.000	0.300	0.300	4		0	GR	
0259	28864		HI RMP RAMP 45	FROM ROUTE	то	HATTERAS ISLAND	0.000	0.100	0.100	4		0	GR	
0260	28866		HI RMP RAMP 49	FROM ROUTE	то	HATTERAS ISLAND	0.000	0.300	0.300	4		0	GR	
0261	28867		HI RMP RAMP 55	FROM ROUTE	то	HATTERAS ISLAND	0.000	0.100	0.100	4		0	GR	
0262	28969		OI RD OCRACOKE LIGHTHOUSE ACCESS AND PARKING	FROM ROUTE	ТО	OCRACOKE ISLAND	0.000	0.100	0.100	4		0	GR	
0263	28975		BI RMP RAMP 1	FROM ROUTE	ТО	BODIE ISLAND	0.000	0.100	0.100	4		0	GR	
0264	28977		BI RMP COQUINA BEACH RAMP 2	FROM ROUTE	то	BODIE ISLAND	0.000	0.020	0.020	4		0	GR	
0265	28978		BI RMP OREGON INLET RAMP 4	FROM ROUTE	ТО	BODIE ISLAND	0.000	0.120	0.120	4		0	GR	
0266	28979		BI RMP RAMP 23	FROM ROUTE	ТО	BODIE ISLAND	0.000	0.300	0.300	4		0	GR	
0267	29760		OI RD FERRY HARBOR ROAD	FROM ROUTE	то	OCRACOKE ISLAND	0.000	0.600	0.600	4		0	GR	
0268	29761		OI RD BORROW PIT ROAD	FROM ROUTE	ТО	OCRACOKE ISLAND	0.000	0.300	0.300	4		0	GR	
0269	29763		OI RD QUOCK HAMMOCK ROAD	FROM ROUTE	то	OCRACOKE ISLAND	0.000	0.500	0.500	4		0	GR	
0270	29769		OI RMP RAMP 59	FROM ROUTE	то	OCRACOKE ISLAND	0.000	0.200	0.200	4		0	GR	
0271	29770		OI RMP RAMP 67	FROM ROUTE	то	OCRACOKE ISLAND	0.000	0.200	0.200	4		0	GR	
]							

Road Inventory Program 06/05/2008

(Numerical By Route #)

Shading Color Key: Red text denotes approx. mileage White = Paved Routes, ARAN Driven

Yellow = Unpaved Routes, ARAN not Driven

** Unpaved Routes displayed on report were obtained from FMSS database and not inventoried by Road Inventory Program (RIP)

Blue = All Paved Parking Areas

Green = All Unpaved Parking Areas

Page 5 of 12

Grey = Paved Routes, ARAN not Driven

Black = Paved State, Local or Private non-NPS Routes, ARAN Driven

=

= Concession Route Flag ON

CAHA

Rte.	FMSS	ess te	Route Name	Route De	escription	Maint.	Paved	Un- Paved	Total Route	Func.	Rte.	Manual	Surf.	Area
No.	No.	Conces	Route Name	From	То	District	Miles	Miles	Length	Class	Lanes	Rated SQ/FT	Туре	Maps
0272	20774		OT DATE DAME CO	FROM POUTE		00040045	0.000	0.400	0.400				CD.	
0272	29771		OI RMP RAMP 69	FROM ROUTE	ТО	OCRACOKE ISLAND	0.000	0.100	0.100	4		0	GR	
0273	29772		OI RMP RAMP 70	FROM ROUTE	ТО	OCRACOKE ISLAND	0.000	0.100	0.100	4		0	GR	
0274	29773		OI RD SOUTH POINT ROAD (RAMP 72)	FROM ROUTE	ТО	OCRACOKE ISLAND	0.000	3.600	3.600	4		0	GR	
0275	35784		HI RD SOUNDSIDE ACCESS MP 46.5	FROM ROUTE 5012H AT MP 31.0 ON RIGHT	TO END	HATTERAS ISLAND	0.000	0.100	0.100	4		0	GR	
0276	35785		HI RD SOUNDSIDE ACCESS MP 48	FROM ROUTE 5012H AT MP 33.0 ON RIGHT	TO END	HATTERAS ISLAND	0.000	0.100	0.100	4		0	GR	
0277	35786		HI RD SOUNDSIDE ACCESS MP 52.5	FROM ROUTE	ТО	HATTERAS ISLAND	0.000	0.200	0.200	4		0	GR	
0278	35787		HI RD SOUNDSIDE ACCESS MP 53	FROM ROUTE	ТО	HATTERAS ISLAND	0.000	0.100	0.100	4		0	GR	
0279	35790		HI RD BRITISH CEMETERY ACCESS	FROM ROUTE	то	HATTERAS ISLAND	0.000	0.250	0.250	4		0	GR	
0400	28894		BI RD PARK SERVICE ROAD	FROM ROUTE 0011 AT MP 0.13 ON RIGHT	TO END OF LOOP	BODIE ISLAND	0.390	0.000	0.390	5		0	AS	4
0401	28954		BI RD OREGON INLET COAST GUARD ACCESS	FROM ROUTE 5012H AT MP 3.18 ON RIGHT	TO COAST GUARD FACILITY ENTRANCE GATE	BODIE ISLAND	0.250	0.000	0.250	5		0	AS	4
0402	28964		BI RD BODIE ISLAND WELL FIELD ACCESS	FROM END OF ROUTE 0010 AT MP 4.93 ON RIGHT	TO END OF LOOP	BODIE ISLAND	0.000	1.180	1.180	5		0	GR	
0403	28916		BI RD BODIE ISLAND RANGER STATION ACCESS	FROM ROUTE 5012H AT MP 0.26 ON LEFT	TO RESIDENCE NO.100	BODIE ISLAND	0.015	0.000	0.015	5		0	AS	
0404	28911		BI RD COAST GUARD STATION AT COQUINA BEACH ACCESS	FROM ROUTE 5012H AT MP 0.37 ON LEFT	TO END OF LOOP	BODIE ISLAND	0.140	0.000	0.140	3		0	AS	
0405	28931		BI RD BODIE ISLAND SUB DISTRICT BONE YARD ROAD	FROM ROUTE 0202 AT MP 0.73 ON RIGHT	TO END AT MAINTENANCE YARD	BODIE ISLAND	0.300	0.000	0.300	5		0	AS	4
0408	28651		BI RD LITTLE KINNAKEET STATION ACCESS	FROM ROUTE 0010	TO END	BODIE ISLAND	0.000	0.180	0.180	5		0	GR	
0410	28755		HI RD LOGGERHEAD LANE	FROM ROUTE 0012 AT MP 1.28 ON RIGHT	TO END AT ROUTE 0918	HATTERAS ISLAND	1.060	0.000	1.060	5		0	AS	1
0411	28751		HI RD CABIN ROAD	FROM ROUTE 0410 AT MP 0.08 ON RIGHT	TO END	HATTERAS ISLAND	0.070	0.000	0.070	5		0	AS	1
0413	35793		HI RD FRISCO WATER TOWER ROAD	FROM ROUTE 0014	TO END OF LOOP	HATTERAS ISLAND	0.000	0.900	0.900	5		0	GR	

Road Inventory Program 06/05/2008

(Numerical By Route #)

Shading Color Key: Red text denotes approx. mileage White = Paved Routes, ARAN Driven

Yellow = Unpaved Routes, ARAN not Driven

Blue = All Paved Parking Areas

Green = All Unpaved Parking Areas

Grey = Paved Routes, ARAN not Driven

Black = Paved State, Local or Private non-NPS Routes, ARAN Driven

=

= Concession Route Flag ON

CAHA

CAPE HATTERAS NATIONAL SEASHORE

Rte. No.	FMSS No.	Concess	Route Name	Route De From	scription To	Maint. District	Paved Miles	Un- Paved Miles	Total Route Length	Func. Class	Rte. Lanes	Manual Rated SQ/FT	Surf. Type	Area Maps
0414	35794		HI RD FRISCO WELL ACCESS	FROM ROUTE 0227	TO END OF LOOP	HATTERAS ISLAND	0.000	1.340	1.340	5		0	GR	
0417	29667		OI RD OCRACOKE RESIDENCE ACCESS	FROM ROUTE 0241 AT MP 0.05 ON LEFT	TO END AT BACK OF MAINTENANCE AREA	OCRACOKE ISLAND	0.120	0.000	0.120	5		0	AS	3
0418	111017		HI RD LORAN STATION ROAD	FROM ROUTE 0012 AT MP 1.91 ON LEFT	TO END AT MARSH	HATTERAS ISLAND	0.120	0.000	0.120	6		6,653	AS	1
0419	111014		HI RD NEWMAN SCHOONER ENTRANCE ROAD	FROM ENTRANCE GATE AT END OF ROUTE 5230	TO ROUTE 0420 (HI RD NEWMAN SCHOONER LOOP ROAD) AT MP 0.32 (ON RIGHT)	HATTERAS ISLAND	0.140	0.000	0.140	6		0	AS	1
0420	111015		HI RD NEWMAN SCHOONER LOOP ROAD	FROM ROUTE 0419 AT MP 0.03 ON RIGHT	TO END OF LOOP	HATTERAS ISLAND	0.350	0.000	0.350	6		0	AS	1
0421	28654		HI RD CAHA LIGHTHOUSE EMERGENCY ACCESS RD	FROM ROUTE	то	HATTERAS ISLAND	0.000	0.300	0.300	6		0	GR	
0422	28676		HI RD CAHA LIGHTHOUSE SERVICE ROADS	FROM ROUTE	ТО	HATTERAS ISLAND	0.000	0.100	0.100	6		0	GR	
0423	105083		HI RD BUXTON BONEYARD ACCESS	FROM ROUTE	ТО	HATTERAS ISLAND	0.000	0.200	0.200	6		0	GR	
0424	28932		BI RD OFF ISLAND ROAD	FROM ROUTE	ТО	BODIE ISLAND	0.000	0.300	0.300	6		0	GR	
0425	29767		OI RD FIRING RANGE ROAD	FROM ROUTE	то	OCRACOKE ISLAND	0.000	0.300	0.300	6		0	GR	
0426	35796		HI RD HATTERAS INLET INTERDUNAL ROAD	FROM ROUTE	ТО	HATTERAS ISLAND	0.000	2.500	2.500	6		0	GR	
0901	28885		BI RD WHALEBONE INFORMATION STATION ACCESS	FROM ROUTE 0010 (BI RD BODIE ISLAND ENTRANCE ROAD) AT MP 0.09 (ON RIGHT)	TO ROUTE 0010 (BI RD BODIE ISLAND ENTRANCE ROAD) AT MP 0.18 (ON RIGHT)	BODIE ISLAND	0.000	0.000	0.000			14,094	AS	4
0902	28895		BI RD BODIE ISLAND MAINTENANCE AREA	FROM ROUTE 0400 (BI RD PARK SERVICE ROAD) AT MP 0.03 (ON LEFT)	TO PARKING	BODIE ISLAND	0.000	0.000	0.000			46,419	AS	4
0903ZZ	28910		BI RD BODIE ISLAND LIGHTHOUSE PARKING AREAS	FROM ROUTE 0202 (BI RD BAY DRIVE) AT MP 1.08 (ON RIGHT)	TO ROUTE 0202 (BI RD BAY DRIVE) AT MP 1.17 (ON RIGHT)	BODIE ISLAND	0.000	0.000	0.000			22,269	AS	4
0906	28973		BI RD OREGON INLET BRIDGE PARKING ACCESS	FROM ROUTE 5012H (HI RD STATE ROUTE 12) AT MP 6.01 (ON LEFT)	TO ROUTE 5012H (HI RD STATE ROUTE 12) AT MP 6.03 (ON LEFT)	BODIE ISLAND	0.000	0.000	0.000			48,538	AS	4
		J		J		<u> </u>	J		l		l		J I	

Page 6 of 12

^{**} Unpaved Routes displayed on report were obtained from FMSS database and not inventoried by Road Inventory Program (RIP)

Road Inventory Program 06/05/2008 (Numerical By Route #) Page 7 of 12

Shading Color Key: Red text denotes approx. mileage White = Paved Routes, ARAN Driven

Yellow = Unpaved Routes, ARAN not Driven

** Unpaved Routes displayed on report were obtained from FMSS database and not inventoried by Road Inventory Program (RIP)

Blue = All Paved Parking Areas

Green = All Unpaved Parking Areas

Grey = Paved Routes, ARAN not Driven

Black = Paved State, Local or Private non-NPS Routes, ARAN Driven

= (

= Concession Route Flag ON

CAHA

Rte.	FMSS	ess	Route Name	Route De	scription	Maint.	Paved	Un- Paved	Total Route	Func.	Rte.	Manual	Surf.	Area
No.	No.	Concess Route	Route Nume	From	То	District	Miles	Miles	Length	Class	Lanes	Rated SQ/FT	Туре	Maps
0908	28972		BI RD PEA ISLAND OBSERVATION TURNOUT NO 2	FROM ROUTE 5012H (HI RD STATE ROUTE 12) AT MP 9.7 (ON LEFT)	TO ROUTE 5012H (HI RD STATE ROUTE 12) AT MP 9.74 (ON LEFT)	BODIE ISLAND	0.000	0.000	0.000			13,060	OC	4
0909	36792		BI RD RAMP 23 PARKING	FROM ROUTE 5012H (HI RD STATE ROUTE 12) AT MP 23.04 (ON LEFT)	TO ROUTE 5012H (HI RD STATE ROUTE 12) AT MP 23.09 (ON LEFT)	BODIE ISLAND	0.000	0.000	0.000			10,006	AS	1
0910	28868		HI RD RAMP 27 PARKING	FROM ROUTE 5012H (HI RD STATE ROUTE 12) AT MP 27.40 (ON LEFT)	TO ROUTE 5012H (HI RD STATE ROUTE 12) AT MP 27.44 (ON LEFT)	HATTERAS ISLAND	0.000	0.000	0.000			14,956	AS	1
0911	28870		HI RD RAMP 30 PARKING	FROM ROUTE 5012H (HI RD STATE ROUTE 12) AT MP 29.54 (ON LEFT)	TO ROUTE 5012H (HI RD STATE ROUTE 12) AT MP 29.59 (ON LEFT)	HATTERAS ISLAND	0.000	0.000	0.000			13,929	AS	1
0912	28871		HI RD RAMP 34 PARKING	FROM ROUTE 5012H (HI RD STATE ROUTE 12) AT MP 33.8 (ON LEFT)	TO ROUTE 5012H (HI RD STATE ROUTE 12) AT MP 33.84 (ON LEFT)	HATTERAS ISLAND	0.000	0.000	0.000			13,858	AS	1
0913	28872		HI RD RAMP 38 PARKING	FROM ROUTE 5012H (HI RD STATE ROUTE 12) AT MP 37.84 (ON LEFT)	TO ROUTE 5012H (HI RD STATE ROUTE 12) AT MP 37.88 (ON LEFT)	HATTERAS ISLAND	0.000	0.000	0.000			13,371	AS	1
0914	28656		HI RD HAULOVER DAY USE AREA PARKING	FROM ROUTE 5012H (HI RD STATE ROUTE 12) AT MP 39.39 (ON RIGHT)	TO PARKING	HATTERAS ISLAND	0.000	0.000	0.000			48,529	AS	1
0916	28677		HI RD OLD LIGHTHOUSE PARKING	FROM ROUTE 0250 (HI RD OLD SITE ROAD) AT MP 0.08 (ON LEFT)	TO PARKING	HATTERAS ISLAND	0.000	0.000	0.000			33,587	AS	1
0917	28680		HI RD BUXTON WOODS TRAILHEAD PARKING	ADJACENT TO ROUTE 0012 (HI RD LIGHTHOUSE ROAD) AT MP 1.07 (ON RIGHT)	TO PARKING	HATTERAS ISLAND	0.000	0.000	0.000			10,290	AS	1
0918	28694		HI RD BUXTON MAINTENANCE ACCESS	FROM ROUTE 0410 (HI RD LOGGERHEAD LANE) AT MP 0.14 (ON LEFT)	TO ROUTE 0410 (HI RD LOGGERHEAD LANE) AT MP 1.06 (SIDE N/A)	HATTERAS ISLAND	0.000	0.000	0.000			28,860	AS	1
0919	28760		HI RD BUXTON WOODS DUMP STATION	FROM ROUTE 0012 (HI RD LIGHTHOUSE ROAD) AT MP 1.47 (ON LEFT)	TO ROUTE 0012 (HI RD LIGHTHOUSE ROAD) AT MP 1.52 (ON LEFT)	HATTERAS ISLAND	0.000	0.000	0.000			7,664	AS	1
0920	28761		HI RD CAPE HATTERAS RANGER STATION PARKING	FROM ROUTE 0012 (HI RD LIGHTHOUSE ROAD) AT MP 1.64 (ON RIGHT)	TO PARKING	HATTERAS ISLAND	0.000	0.000	0.000			29,814	AS	1
0921	28873		HI RD RAMP 43 PARKING	FROM ROUTE 0012 (HI RD LIGHTHOUSE ROAD) AT MP 2.56 (SIDE N/A)	TO PARKING	HATTERAS ISLAND	0.000	0.000	0.000			18,386	AS	1

Road Inventory Program 06/05/2008 (Numerical By Route #) Page 8 of 12

Shading Color Key: Red text denotes approx. mileage

White = Paved Routes, ARAN Driven Yellow = Unpaved Routes, ARAN not Driven

** Unpaved Routes displayed on report were obtained from FMSS database and not inventoried by Road Inventory Program (RIP)

Blue = All Paved Parking Areas

Green = All Unpaved Parking Areas

Grey = Paved Routes, ARAN not Driven

Black = Paved State, Local or Private non-NPS Routes, ARAN Driven

= Concession Route Flag ON

CAHA

Rte.	FMSS	ess	Route Name	Route De	scription	Maint.	Paved	Un- Paved	Total Route	Func.	Rte.	Manual	Surf.	Area
No.	No.	Concess	Noute Nume	From	То	District	Miles	Miles	Length	Class	Lanes	Rated SQ/FT	Туре	Maps
0922	28876		HI RD RAMP 45 PARKING	FROM ROUTE 0225 (HI RD CAPE POINT CAMPGROUND PERIMETER LOOP ROAD) AT MP 0.87 (ON RIGHT)	TO END OF LOOP	HATTERAS ISLAND	0.000	0.000	0.000			22,509	AS	1
0923	28840		HI RD FRISCO DAY USE AREA PARKING	FROM ROUTE 5012H AT MP 49.88 ON LEFT	TO ROUTE 5012H AT MP 49.98 ON LEFT	HATTERAS ISLAND	0.000	0.000	0.000			35,283	AS	2
0924	28842		HI RD SANDY BAY SOUNDSIDE PARKING	FROM ROUTE 5012H AT MP 50.64 ON RIGHT	TO ROUTE 5012H AT MP 50.73 ON RIGHT	HATTERAS ISLAND	0.000	0.000	0.000			21,511	AS	2
0926	29752		OI RD PARKING ACCESS AT HATTERAS INLET FERRY (OCRACOKE)	FROM ROUTE 5012O AT MP 2.34 ON OCRACOKE ISLAND		OCRACOKE ISLAND	0.000	0.000	0.000			15,481	AS	3
0927	29753		OI RD RAMP 59 PARKING	FROM ROUTE 50120 ON OCRACOKE ISLAND		OCRACOKE ISLAND	0.000	0.000	0.000			12,089	AS	3
0928	29755		OI RD TURNOUT AT MP 64	FROM ROUTE 50120 ON OCRACOKE ISLAND		OCRACOKE ISLAND	0.000	0.000	0.000			17,169	AS	3
0929ZZ	29745		OI RD PONY PEN ACCESS PARKING AREAS	FROM ROUTE 50120 ON RIGHT AND LEFT SIDES		OCRACOKE ISLAND	0.000	0.000	0.000			17,316	AS	3
0930	29714		OI RD TRAILER DUMP STATION ROAD/ HAMMOCK HILL	FROM ROUTE 50120 AT MP 67.99 ON RIGHT	TO ROUTE 50120 AT MP 68.03 ON RIGHT	OCRACOKE ISLAND	0.000	0.000	0.000			18,986	AS	3
0931	29694		OI RD OCRACOKE DAY USE PARKING AREA ACCESS	FROM ROUTE 50120 ON OCRACOKE ISLAND		OCRACOKE ISLAND	0.000	0.000	0.000			49,378	AS	3
0932	29659		OI RD OCRACOKE MAINTENANCE PARKING	ADJACENT TO ROUTE 0241 AT MP 0.08 ON LEFT		OCRACOKE ISLAND	0.000	0.000	0.000			27,347	AS	3
0933	29271		OI RD OCRACOKE BOAT RAMP ACCESS AND PARKING	ADJACENT TO ROUTE 0241 AT MP 0.02 ON LEFT		OCRACOKE ISLAND	0.000	0.000	0.000			117,726	AS	3
0934	29208		OI RD OCRACOKE VISITOR CENTER PARKING ACCESS	FROM ROUTE 50120 AT MP 72.24 ON LEFT	TO ROUTE 50120 AT MP 72.27 ON LEFT	OCRACOKE ISLAND	0.000	0.000	0.000			11,592	AS	3
0935	28678		HI RD OLD LIGHTHOUSE SITE OVERFLOW PARKING	AT END OF ROUTE 0250		HATTERAS ISLAND	0.000	0.000	0.000			73,782	AS	1
0936	28674		HI RD CAPE HATTERAS LIGHTHOUSE PARKING	AT END OF ROUTE 0240		HATTERAS ISLAND	0.000	0.000	0.000			71,464	AS	1
0937	28959		BI RD MAINTENANCE OVERFLOW PARKING	ADJACENT TO ROUTE 0400 AT MP 0.07 ON LEFT		BODIE ISLAND	0.000	0.000	0.000			4,211	AS	4

Road Inventory Program 06/05/2008 (Numerical By Route #) Page 9 of 12

Shading Color Key: Red text denotes approx. mileage

White = Paved Routes, ARAN Driven Yellow = Unpaved Routes, ARAN not Driven

** Unpaved Routes displayed on report were obtained from FMSS database and not inventoried by Road Inventory Program (RIP)

Blue = All Paved Parking Areas

Green = All Unpaved Parking Areas

Grey = Paved Routes, ARAN not Driven

Black = Paved State, Local or Private non-NPS Routes, ARAN Driven

= Concession Route Flag ON

CAHA

Rte. No.	FMSS No.	Concess Route	Route Name	Route De From	escription To	Maint. District	Paved Miles	Un- Paved Miles	Total Route Length	Func. Class	Rte. Lanes	Manual Rated SQ/FT	Surf. Type	Area Maps
0938	28970		BI RD NEW INLET BOAT RAMP PARKING	ADJACENT TO ROUTE 5012H AT MP 12.96 ON RIGHT		BODIE ISLAND	0.000	0.000	0.000			13,710	AS	4
0939	28789		HI RD FISH CLEANING STATION PARKING	ADJACENT TO ROUTE 0012 AT MP 2.40 ON LEFT		HATTERAS ISLAND	0.000	0.000	0.000			5,769	AS	1
0940	28875		HI RD FRISCO AIRSTRIP REFUELING PARKING	ADJACENT TO ROUTE 0014 AT MP 0.39 ON		HATTERAS ISLAND	0.000	0.000	0.000			8,817	AS	2
0941	28877		HI RD FRISCO CAMPGROUND PARKING A	ADJACENT TO ROUTE 0227 AT MP 0.18 ON RIGHT		HATTERAS ISLAND	0.000	0.000	0.000			1,998	AS	2
0942	28974		HI RD FRISCO CAMPGROUND PARKING B	ADJACENT TO ROUTE 0227 AT MP 0.41 ON RIGHT		HATTERAS ISLAND	0.000	0.000	0.000			1,791	AS	2
0943	104938		HI RD RAMP 55 PARKING	FROM ROUTE 5012H AT MP 54.17 ON LEFT	TO ROUTE 5012H AT MP 54.22 ON LEFT	HATTERAS ISLAND	0.000	0.000	0.000			15,171	AS	2
0944ZZ	111013		BI RD COQUINA BEACH PARKING AREAS	ADJACENT TO ROUTE 0201 ON RIGHT SIDE AND END		BODIE ISLAND	0.000	0.000	0.000			90,584	AS	4
0945ZZ	110983	•	HI RD HATTERAS TO OCRACOKE ISLAND FERRY AND DOCK PARKING AREAS	ADJACENT TO ROUTE 5012H		HATTERAS ISLAND	0.000	0.000	0.000			157,973	AS	2
0946	110991		OI RD OCRACOKE ISLAND AIRPORT TERMINAL PARKING	ADJACENT TO ROUTE 0237 AT MP 0.05 ON RIGHT		OCRACOKE ISLAND	0.000	0.000	0.000			6,622	AS	3
0947	110992		OI RD OCRACOKE CAMPGROUND OVERFLOW PARKING	ADJACENT TO ROUTE 0234 AT MP 0.02 ON RIGHT		OCRACOKE ISLAND	0.000	0.000	0.000			17,905	AS	3
0948	35795		HI RD RAMP 49 PARKING	ADJACENT TO ROUTE 0014 AT MP 1.01 ON RIGHT		HATTERAS ISLAND	0.000	0.000	0.000			2,675	AS	2
0949	110993		HI RD FRISCO AIRPORT TERMINAL PARKING	FROM ROUTE 0014 AT MP 0.14 ON RIGHT	TO ROUTE 0014 AT MP 0.16 ON RIGHT	HATTERAS ISLAND	0.000	0.000	0.000			9,050	AS	2
0950	110994	•	OI RD OCRACOKE TO CEDER ISLAND FERRY PARKING AREA	FROM ROUTE 50120 AT MP 72.23 ON RIGHT	TO ROUTE 50120 AT END	OCRACOKE ISLAND	0.000	0.000	0.000			63,410	AS	3
0951	111003		OI RD OCRACOKE TO HATTERAS ISLAND FERRY PARKING AREA	ADJACENT TO OCRACOKE ISLAND FERRY DOCK		OCRACOKE ISLAND	0.000	0.000	0.000			59,539	AS	3
0952ZZ	111007		HI RD FRISCO CAMPGROUND COMFORT STATION PARKING AREAS	ADJACENT TO ROUTE 0227A, 0227B, 0227C, AND 0227E		HATTERAS ISLAND	0.000	0.000	0.000			3,439	AS	2
				J			J	<u> </u>	l		l .	L	J	

Road Inventory Program 06/05/2008 (Numerical By Route #) Page 10 of 12

Shading Color Key: Red text denotes approx. mileage White = Paved Routes, ARAN Driven

Yellow = Unpaved Routes, ARAN not Driven

Blue = All Paved Parking Areas

Green = All Unpaved Parking Areas

Grey = Paved Routes, ARAN not Driven

Black = Paved State, Local or Private non-NPS Routes, ARAN Driven

= Concession Route Flag ON

** Unpaved Routes displayed on report were obtained from FMSS database and not inventoried by Road Inventory Program (RIP)

CAHA

Rte. No.	FMSS No.	Concess Route	Route Name	Route De From	escription To	Maint. District	Paved Miles	Un- Paved Miles	Total Route Length	Func. Class	Rte. Lanes	Manual Rated SQ/FT	Surf. Type	Area Maps
0953ZZ	110995		HI RD SCHOONER ENTRANCE ROAD PARKING AREAS	ADJACENT TO ROUTE 0419 ON RIGHT SIDE		HATTERAS ISLAND	0.000	0.000	0.000			1,670	AS	1
0954ZZ	111008		HI RD SCHOONER LOOP ROAD PARKING AREAS	ADJACENT TO ROUTE 0420 ON LEFT AND RIGHT SIDES		HATTERAS ISLAND	0.000	0.000	0.000			39,939	AS	1
0955	111009		HI RD SCHOONER LOOP ROAD FUEL STATION	FROM ROUTE 0420 AT MP 0.160 ON LEFT	TO ROUTE 0420 AT MP 0.197 ON LEFT	HATTERAS ISLAND	0.000	0.000	0.000			3,832	AS	1
0956ZZ	111010		BI RD PARK SERVICE ROAD PARKING AREAS	ADJACENT TO ROUTE 0400 ON LEFT AND RIGHT SIDES		BODIE ISLAND	0.000	0.000	0.000			7,467	AS	4
0957	111011		BI RD OREGAN INLET CAMPGROUND ENTRANCE STATION PARKING	ADJACENT TO ROUTE 0204 AT MP 0.05 ON RIGHT		BODIE ISLAND	0.000	0.000	0.000			5,148	AS	4
0960	111012		BI RD PEA ISLAND COMFORT STATION PARKING	ADJACENT TO ROUTE 5012H AT MP 9.98 ON RIGHT		BODIE ISLAND	0.000	0.000	0.000			19,978	AS	4
0961ZZ	104929		BI RD SALVO DAY USE PARKING AREAS	ADJACENT TO ROUTE 0215 ON LEFT AND RIGHT SIDES		BODIE ISLAND	0.000	0.000	0.000			26,333	AS	1
0962ZZ	104930		BI RD SALVO RESIDENCE PARKING AREAS	ADJACENT TO ROUTE 0242 ON LEFT AND RIGHT SIDES		BODIE ISLAND	0.000	0.000	0.000			2,357	AS	1
5012H	110978		HI RD STATE ROUTE 12	FROM END OF ROUTE 0010 AT ROUTE 0402 INTERSECTION	TO END AT STOP SIGN PAST HATTERAS / OCRACOKE ISLAND FERRY DOCK	HATTERAS ISLAND	54.230	0.000	54.230	1		0	AS	1,2,4
50120	110980		OI RD STATE ROUTE 12	FROM OCRACOKE / HATTERAS ISLAND FERRY TERMINAL	TO ROUTE 0950 AT STOP SIGN	OCRACOKE ISLAND	13.850	0.000	13.850	1		0	AS	3
5230	35797		HI RD COAST GUARD ACCESS AT HATTERAS	FROM ROUTE 5012H AT MP 41.83 ON LEFT	TO ROUTE 0419 AT NEWMAN SCHOONER FACILITY ENTRANCE GATE	HATTERAS ISLAND	0.460	0.000	0.460	5		0	AS	1

Road Inventory Program 06/05/2008 (Numerical By Route #) Page 11 of 12

Shading Color Key: Red text denotes approx. mileage White = Paved Routes, ARAN Driven

Yellow = Unpaved Routes, ARAN not Driven

1,468,654

Blue = All Paved Parking Areas

Green = All Unpaved Parking Areas

Grey = Paved Routes, ARAN not Driven

TOTAL ALL PARKING (SQFT)

Black = Paved State, Local or Private non-NPS Routes, ARAN Driven

= Concession Route Flag ON

** Unpaved Routes displayed on report were obtained from FMSS database and not inventoried by Road Inventory Program (RIP)

	SUMMARY T	TOTALS FO	OR CAPE H	IATTER	AS NATIONA	L SEASH	DRE			
ROUTE TOTAL	<u>s</u>		LANE MIL	E TOTA	<u>LS</u>		CONC	CESSION T	OTALS	
ARAN Driven Route Miles	21.010	ARA	N Driven Lane	Miles	39.604		Concess	ion Paved Rout	te Miles	2.354
All Paved Route Miles	24.589	Paved	l Parking Lane	Miles	25.290		Concession	Unpaved Rout	te Miles	0.000
All Unpaved Route Miles	21.300	Pa	ved MRR Lane	Miles	5.735	C	Concession Pav	ed Parking Are	ea SQFT	280,923
TOTAL PARK ROUTE MILES	45.889	TOTAL	PAVED LANE N	1ILES	70.629	Con	cession Unpav	ed Parking Are	ea SQFT	C
All Manually Rated Roads (SQFT)	333,070						Conces	sion Paved MR	R SQFT	273,749
PARKING AREA TO	TALS				WEIGHTED A	AVERAGE	PARK VAL	<u>.UES</u>		
All Paved Parking (SQFT)	1,468,654	PCR (Rating)	SCR (Rating)	RCI (Rating)	RUT (Index)	AC (Index)	LC (Index)	TC (Index)	PATCH (Index)	PCR (Concession)
All Unpaved Parking (SQFT)	0	76.51	64.68	88 53		97.05	90.60	90.34	99 31	83.63

Road Inventory Program 06/05/2008 (Numerical By Route #) Page 12 of 12

Shading Color Key: Red text denotes approx. mileage White = Paved Routes, ARAN Driven Yellow = Unpaved Routes, ARAN not Driven

Blue = All Paved Parking Areas

Green = All Unpaved Parking Areas

Grey = Paved Routes, ARAN not Driven

Black = Paved State, Local or Private non-NPS Routes, ARAN Driven

-

= Concession Route Flag ON

** Unpaved Routes displayed on report were obtained from FMSS database and not inventoried by Road Inventory Program (RIP)

General Park Road Functional Classification Table

Class 1	Principal Park Road/Rural Parkway (Public Roads)	Roads which constitute the main access route, circulatory tou	r, or thoroughfare for park visitors.
	Route Numbers 1 - 99. Note: Rural parkways (e.	.g. Natchez Trace) are numbered 1 - 9.	State Routes Inventoried for Park. Route Numbers 5000-5999

- Class 2 Connector Park Road (Public Roads) Roads which provide access within a park to areas of scenic, scientific, recreational or cultural interest, such as overlooks, campgrounds, etc. Route Numbers 100-199.
- Class 3 Special Purpose Park Road (Public Roads) Roads which provide circulation within public areas, such as campgrounds, picnic areas, visitor center complexes, concessionaire facilities, etc. These roads generally serve low-speed traffic and are often designed for one-way circulation. Route Numbers 200-299.
- Class 4 Primitive Park Roads (Public Roads) Roads which provide circulation through remote areas and/or access to primitive campgrounds and undeveloped areas. These roads frequently have no minimum design standards and their use may be limited to specially equipped vehicles. Route Numbers 200-299.
 Note: Functional Classes 3 and 4 have the same route numbers because, historically, they were numbered similarly.
- Class 5 Administrative Access Road (Administrative Roads) All public roads intended for access to administrative developments or structures such as park offices, employee quarters, or utility areas. Route Numbers 400-499.
- Class 6 Restricted Road (Administrative Roads) All roads normally closed to the public, including patrol roads, truck trails, and other similar roads. Route Numbers 400-499.

 Note: Functional Classes 5 and 6 have the same route numbers because historically they were numbered similarly and often there is little distinction between these routes. For example, because utility areas and employee housing are often closed to the public, this restriction would result in classification of FC 6 rather than FC 5.
- Class 7 Urban Parkway (Urban Parkways and City Streets) These facilities serve high volumes of park and non-park related traffic and are restricted, limited-access facilities in an urban area. This category of roads primarily encompasses the major parkways which serve as gateways to our nation's capital. Other major park roads or portions thereof, however, may be included in this category. Route Numbers 1-9.
- Class 8 City Streets (Urban Parkways and City Streets) City streets are usually extensions of the adjoining street system that are owned and maintained by the National Park Service. The construction and/or reconstruction should conform with accepted local engineering practice and local conditions. Route Numbers 600-699.

A park road system contains those roads within or giving access to a park or other unit of the NPS which are administered by the NPS, or by the Service in cooperation with other agencies. The assignment of a functional classification (FC) to a park road is not based on traffic volumes or design speed, but on the intended use or function of that road or route.

The historic route numbering system also included a 300 number series for interpretive roads, and a 500 series for one-way roads. There are approximately 250 roads nationwide which are designated by the 300 and 500 series. The numbers for these roads will be maintained for reporting consistency. However, since these interpretive and one-way routes are not as clearly tied to a specific functional class, the 300 and 500 series will be discontinued for future use.

5000 route numbers are assigned to Non-NPS Routes that are State, County or City owned which border, traverse, or provide access to Park Facilities or Assets. 5000 Routes are driven for GPS, Video Log and Road Features only.

Surface Type Abbreviations:

- AS Asphaltic Concrete Pavement
- **CO Portland Cement Concrete Pavement**
- **BR** Brick or Pavers Road Bed
- CB Cobble Stone Road Bed
- GR Gravel Road Bed
- SA Sand Road Bed
- NV Native or Dirt Material Road Bed
- **OT Other Materials Road Bed**

Road Inventory Program 06/05/2008 (Numerical By Subcomponent #) Page 1 of 5

Shading Color Key: Red text denotes approx. mileage White = Paved Routes, ARAN Driven

Yellow = Unpaved Routes, ARAN not Driven

Blue = All Paved Parking Areas

Green = All Unpaved Parking Areas

Grey = Paved Routes, ARAN not Driven

Black = Paved State, Local or Private non-NPS Routes, ARAN Driven

= Concession Route Flag ON

= Subcomponent Flag ON

CAHA

Rte.	FMSS			Route De	escription	ess			Un-	Total Route	Manual
No.	No.	Sub Comp	Route Name	From	То	Conce	Func. Class	Paved Miles	Paved Miles	Length	Rated SQ/FT
0903ZZ	28910		BI RD BODIE ISLAND LIGHTHOUSE PARKING AREAS	FROM ROUTE 0202 (BI RD BAY DRIVE) AT MP 1.08 (ON RIGHT)	TO ROUTE 0202 (BI RD BAY DRIVE) AT MP 1.17 (ON RIGHT)			0.00	0.00	0.00	22,269
0929ZZ	29745		OI RD PONY PEN ACCESS PARKING AREAS	FROM ROUTE 50120 ON RIGHT AND LEFT SIDES				0.00	0.00	0.00	17,316
0944ZZ	111013		BI RD COQUINA BEACH PARKING AREAS	ADJACENT TO ROUTE 0201 ON RIGHT SIDE AND END				0.00	0.00	0.00	90,584
0945ZZ	110983		HI RD HATTERAS TO OCRACOKE ISLAND FERRY AND DOCK PARKING AREAS	ADJACENT TO ROUTE 5012H		•		0.00	0.00	0.00	157,973
0952ZZ	111007		HI RD FRISCO CAMPGROUND COMFORT STATION PARKING AREAS	ADJACENT TO ROUTE 0227A, 0227B, 0227C, AND 0227E				0.00	0.00	0.00	3,439
0953ZZ	110995		HI RD SCHOONER ENTRANCE ROAD PARKING AREAS	ADJACENT TO ROUTE 0419 ON RIGHT SIDE				0.00	0.00	0.00	1,670
0954ZZ	111008		HI RD SCHOONER LOOP ROAD PARKING AREAS	ADJACENT TO ROUTE 0420 ON LEFT AND RIGHT SIDES				0.00	0.00	0.00	39,939
0956ZZ	111010		BI RD PARK SERVICE ROAD PARKING AREAS	ADJACENT TO ROUTE 0400 ON LEFT AND RIGHT SIDES				0.00	0.00	0.00	7,467
0961ZZ	104929		BI RD SALVO DAY USE PARKING AREAS	ADJACENT TO ROUTE 0215 ON LEFT AND RIGHT SIDES				0.00	0.00	0.00	26,333
0962ZZ	104930		BI RD SALVO RESIDENCE PARKING AREAS	ADJACENT TO ROUTE 0242 ON LEFT AND RIGHT SIDES				0.00	0.00	0.00	2,357

Asset C	CAHA-0	903Z	Z Subcomponent Breakdo	own							
Rte.	FMSS	d mp		Route D	escription	ncess	nc. iss	Paved	Un- Paved	Total Route	Manual Rated
No.	No.	Su	Route Name	From	То	೦ ಜ	2 5	Miles	Miles	Length	SQ/FT
0903AZ	28910		BI RD BODIE ISLAND LIGHTHOUSE PARKING AREA A	FROM ROUTE 0202 (BI RD BAY DRIVE) AT MP 1.08 (ON RIGHT)	TO ROUTE 0202 (BI RD BAY DRIVE) AT MP 1.11 (ON RIGHT)			0.00	0.00	0.00	11,259
0903BZ	105082		BI RD BODIE ISLAND LIGHTHOUSE PARKING AREA B	FROM ROUTE 0202 (BI RD BAY DRIVE) AT MP 1.13 (ON RIGHT)	TO ROUTE 0202 (BI RD BAY DRIVE) AT MP 1.17 (ON RIGHT)			0.00	0.00	0.00	11,010
					<u> </u>						

^{**} Unpaved Routes displayed on report were obtained from FMSS database and not inventoried by Road Inventory Program (RIP)

Road Inventory Program 06/05/2008 (Numerical By Subcomponent #) Page 2 of 5

Shading Color Key: Red text denotes approx. mileage White = Paved Routes, ARAN Driven Yellow = Unpaved Routes, ARAN not Driven

lue = All Paved Parking Areas

Green = All Unpaved Parking Areas

Grey = Paved Routes, ARAN not Driven

Black = Paved State, Local or Private non-NPS Routes, ARAN Driven

= Concession Route Flag ON

= Subcomponent Flag ON

** Unpaved Routes displayed on report were obtained from FMSS database and not inventoried by Road Inventory Program (RIP)

CAHA

Asset (CAHA-0	929Z	Z Subcomponent Breakdo	own							
Rte. No.	FMSS No.	Sub	Route Name	Route De	escription To	Concess Route	Func. Class	Paved Miles	Un- Paved Miles	Total Route Length	Manual Rated SQ/FT
0929AZ	29745		OI RD PONY PEN ACCESS PARKING A	FROM ROUTE 50120 AT MP 64.58 ON RIGHT	TO ROUTE 50120 AT MP 64.61 ON RIGHT			0.00	0.00	0.00	10,817
0929BZ	29745		OI RD PONY PEN ACCESS PARKING B	FROM ROUTE 50120 AT MP 64.58 ON LEFT	TO ROUTE 50120 AT MP 64.60 ON LEFT			0.00	0.00	0.00	6,499

Asset (CAHA-0	9442	ZZ Subcomponent Breakdo	own							
Rte. No.	FMSS No.	Sub	Route Name	Route Descrip From	tion To	Concess Route	Func. Class	Paved Miles	Un- Paved Miles	Total Route Length	Manual Rated SQ/FT
				-							
0944AZ	111013		BI RD COQUINA BEACH PARKING A	ADJACENT TO ROUTE 0201 AT MP 0.08 ON RIGHT				0.00	0.00	0.00	25,494
0944BZ	111013		BI RD COQUINA BEACH PARKING B	ADJACENT TO ROUTE 0201 AT MP 0.17 ON RIGHT				0.00	0.00	0.00	27,273
		+-+									
0944CZ	111013]"	BI RD COQUINA BEACH PARKING C	AT END OF ROUTE 0201				0.00	0.00	0.00	37,817

Asset 0	Asset CAHA-0945ZZ Subcomponent Breakdown									
Rte.	FMSS	d d		Route Desc	ription	oncess oute nc.	Paved	Un- Paved	Total Route	Manual Rated
No.	No.	Sul	Route Name	From	То	Co. Ro. Cla	Miles	Miles	Length	SQ/FT
0945AZ	110983		HI RD HATTERAS TO OCRACOKE ISLAND FERRY AND DOCK PARKING A	FROM ROUTE 0954BZ	TO PARKING		0.00	0.00	0.00	41,685
0945BZ	110983		HI RD HATTERAS TO OCRACOKE ISLAND FERRY AND DOCK PARKING B	ADJACENT TO ROUTE 5012H AT MP 54.04 ON RIGHT			0.00	0.00	0.00	83,465
0945CZ	110983		HI RD HATTERAS TO OCRACOKE ISLAND FERRY AND DOCK PARKING C	FROM ROUTE 0954BZ	TO ROUTE 0954DZ		0.00	0.00	0.00	22,840
0945DZ	110983		HI RD HATTERAS TO OCRACOKE ISLAND FERRY AND DOCK PARKING D	FROM ROUTE 0954CZ	TO PARKING		0.00	0.00	0.00	9,984

Road Inventory Program 06/05/2008 (Numerical By Subcomponent #) Page 3 of 5

Shading Color Key: Red text denotes approx. mileage White = Paved Routes, ARAN Driven

Yellow = Unpaved Routes, ARAN not Driven

Blue = All Paved Parking Areas

Green = All Unpaved Parking Areas

Grey = Paved Routes, ARAN not Driven

Black = Paved State, Local or Private non-NPS Routes, ARAN Driven = Concession Route Flag ON = Subcomponent Flag ON

** Unpaved Routes displayed on report were obtained from FMSS database and not inventoried by Road Inventory Program (RIP)

CAHA

Asset (CAHA-0	952	ZZ Subcomponent Breakdo	own							
Rte.	FMSS	q d		Route Descrip	tion	ncess ute	Jc. ISS	Paved	Un- Paved	Total Route	Manual Rated
No.	No.	Sub	Route Name	From	То	Con	Func	Miles	Miles	Length	SQ/FT
0952AZ	111007		HI RD FRISCO CAMPGROUND COMFORT STATION PARKING A	ADJACENT TO ROUTE 0227A AT MP 0.10 ON RIGHT				0.00	0.00	0.00	639
0952BZ	111007		HI RD FRISCO CAMPGROUND COMFORT STATION PARKING B	ADJACENT TO ROUTE 0227B AT MP 0.15 ON RIGHT				0.00	0.00	0.00	938
0952CZ	111007		HI RD FRISCO CAMPGROUND COMFORT STATION PARKING C	ADJACENT TO ROUTE 0227C AT MP 0.04 ON RIGHT				0.00	0.00	0.00	777
0952EZ	111007		HI RD FRISCO CAMPGROUND COMFORT STATION PARKING E	ADJACENT TO ROUTE 0227E AT MP 0.04 ON RIGHT				0.00	0.00	0.00	1,085

Asset (CAHA-0	9532	ZZ Subcomponent Breakdo	own							
Rte.	FMSS	d m		Route Descri	otion	ncess ute	JC. SS	Paved	Un- Paved	Total Route	Manual Rated
No.	No.	Sul	Route Name	From	То	Con	Func	Miles	Miles	Length	SQ/FT
0953AZ	110995		HI RD SCHOONER ENTRANCE ROAD PARKING A	ADJACENT TO ROUTE 0419 AT MP 0.013 ON RIGHT				0.00	0.00	0.00	1,076
0953BZ	110995		HI RD SCHOONER ENTRANCE ROAD PARKING B	ADJACENT TO ROUTE 0419 AT MP 0.135 ON RIGHT				0.00	0.00	0.00	594
			PARKING B	0.135 ON RIGHT							F

Road Inventory Program 06/05/2008 (Numerical By Subcomponent #) Page 4 of 5

Shading Color Key: Red text denotes approx. mileage

Yellow = Unpaved Routes, ARAN not Driven Green = All Unpaved Parking Areas White = Paved Routes, ARAN Driven Grey = Paved Routes, ARAN not Driven Black = Paved State, Local or Private non-NPS Routes, ARAN Driven

= Concession Route Flag ON

= Subcomponent Flag ON

** Unpaved Routes displayed on report were obtained from FMSS database and not inventoried by Road Inventory Program (RIP)

CAHA

Rte.	FMSS	2		Route Descrip	tion	cess	.; w	Paved	Un- Paved	Total Route	Manual Rated
No.	No.	Sub	Route Name	From	То	Conce	Func. Class	Miles	Miles	Length	SQ/FT
0954AZ	111008		HI RD SCHOONER LOOP ROAD PARKING A	ADJACENT TO ROUTE 0420 AT MP 0.03 ON RIGHT				0.00	0.00	0.00	4,268
0954BZ	111008		HI RD SCHOONER LOOP ROAD PARKING B	ADJACENT TO ROUTE 0420 AT MP 0.10 ON LEFT				0.00	0.00	0.00	11,706
0954CZ	111008		HI RD SCHOONER LOOP ROAD PARKING C	ADJACENT TO ROUTE 0420 AT MP 0.18 ON RIGHT				0.00	0.00	0.00	4,727
0954DZ	111008		HI RD SCHOONER LOOP ROAD PARKING D	ADJACENT TO ROUTE 0420 AT MP 0.21 ON RIGHT				0.00	0.00	0.00	6,153
0954EZ	111008		HI RD SCHOONER LOOP ROAD PARKING E	ADJACENT TO ROUTE 0420 AT MP 0.21 ON LEFT				0.00	0.00	0.00	1,951
0954FZ	111008		HI RD SCHOONER LOOP ROAD PARKING F	ADJACENT TO ROUTE 0420 AT MP 0.26 ON LEFT				0.00	0.00	0.00	2,660
0954GZ	111008		HI RD SCHOONER LOOP ROAD PARKING G	ADJACENT TO ROUTE 0420 AT MP 0.29 ON RIGHT				0.00	0.00	0.00	7,312
0954HZ	111008		HI RD SCHOONER LOOP ROAD PARKING H	ADJACENT TO ROUTE 0420 AT MP 0.32 ON RIGHT				0.00	0.00	0.00	1,163

Asset C	CAHA-0	9562	ZZ Subcomponent Breakdo	own							
Rte. No.	FMSS No.	Sub	Route Name	Route D From	escription To	Concess Route	Func. Class	Paved Miles	Un- Paved Miles	Total Route Length	Manual Rated SQ/FT
0956AZ	111010		BI RD PARK SERVICE ROAD PARKING A	FROM ROUTE 0400 AT MP 0.19 ON RIGHT	TO ROUTE 0400 AT MP 0.21 ON RIGHT			0.00	0.00	0.00	3,028
0956BZ	111010		BI RD PARK SERVICE ROAD PARKING B	ADJACENT TO ROUTE 0400 AT MP 0.28 ON LEFT				0.00	0.00	0.00	1,001
0956CZ	111010		BI RD PARK SERVICE ROAD PARKING C	ADJACENT TO ROUTE 0400 AT MP 0.31 ON LEFT				0.00	0.00	0.00	1,099
0956DZ	111010		BI RD PARK SERVICE ROAD PARKING D	ADJACENT TO ROUTE 0400 AT MP 0.37 ON RIGHT				0.00	0.00	0.00	1,350
0956EZ	111010		BI RD PARK SERVICE ROAD PARKING E	ADJACENT TO ROUTE 0400 AT MP 0.39 ON RIGHT				0.00	0.00	0.00	989
_				1							

Black = Paved State, Local or Private non-NPS Routes, ARAN Driven

Road Inventory Program 06/05/2008

(Numerical By Subcomponent #)

Page 5 of 5

Shading Color Key: Red text denotes approx. mileage White = Paved Routes, ARAN Driven

Yellow = Unpaved Routes, ARAN not Driven

Blue

ig Areas

Green = All Unpaved Parking Areas

=

= Concession Route Flag ON

= Subcomponent Flag ON

** Unpaved Routes displayed on report were obtained from FMSS database and not inventoried by Road Inventory Program (RIP)

CAHA

CAPE HATTERAS NATIONAL SEASHORE

Grey = Paved Routes, ARAN not Driven

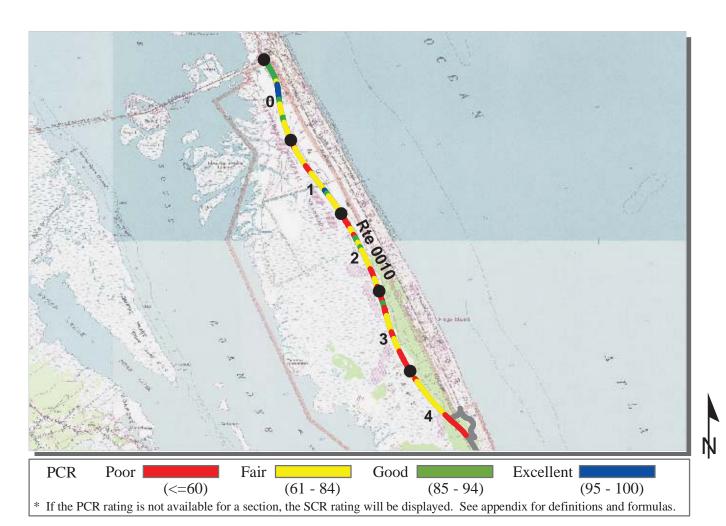
Asset C	CAHA-0	961Z	Z Subcomponent Breakd	own							
Rte. No.	FMSS No.	Sub	Route Name	Route Descript From	ion To	Concess Route	Func. Class	Paved Miles	Un- Paved Miles	Total Route Length	Manual Rated SQ/FT
0961AZ	104929		BI RD SALVO DAY USE PARKING A	ADJACENT TO ROUTE 0215 AT MP 0.05 ON LEFT				0.00	0.00	0.00	2,320
0961BZ	104929		BI RD SALVO DAY USE PARKING B	ADJACENT TO ROUTE 0215 AT MP 0.36 ON RIGHT				0.00	0.00	0.00	1,742
0961CZ	104929		BI RD SALVO DAY USE PARKING C	ADJACENT TO ROUTE 0215 AT MP 0.38 ON LEFT				0.00	0.00	0.00	1,549
0961DZ	104929		BI RD SALVO DAY USE PARKING D	ADJACENT TO ROUTE 0215 AT MP 0.40 ON RIGHT				0.00	0.00	0.00	1,636
0961EZ	104929		BI RD SALVO DAY USE PARKING E	ADJACENT TO ROUTE 0215 AT MP 0.46 ON LEFT				0.00	0.00	0.00	1,571
0961FZ	104929		BI RD SALVO DAY USE PARKING F	ADJACENT TO ROUTE 0215 AT MP 0.46 ON RIGHT				0.00	0.00	0.00	1,690
0961GZ	104929		BI RD SALVO DAY USE PARKING G	ADJACENT TO ROUTE 0215 AT MP 0.49 ON RIGHT				0.00	0.00	0.00	1,863
0961HZ	104929		BI RD SALVO DAY USE PARKING H	ADJACENT TO ROUTE 0215 AT MP 0.54 ON RIGHT				0.00	0.00	0.00	1,911
0961IZ	104929		BI RD SALVO DAY USE PARKING I	ADJACENT TO ROUTE 0215 AT MP 0.58 ON LEFT				0.00	0.00	0.00	1,551
0961JZ	104929		BI RD SALVO DAY USE PARKING J	ADJACENT TO ROUTE 0215 AT MP 0.59 ON RIGHT				0.00	0.00	0.00	7,402
0961KZ	104929		BI RD SALVO DAY USE PARKING K	ADJACENT TO ROUTE 0215 AT MP 0.65 ON LEFT				0.00	0.00	0.00	1,423
0961LZ	104929		BI RD SALVO DAY USE PARKING L	ADJACENT TO ROUTE 0215 AT MP 0.69 ON RIGHT				0.00	0.00	0.00	1,676

Asset C	CAHA-0	962Z	ZZ Subcomponent Breakde	own							
Rte.	FMSS	g du		Route Descrip	tion	ncess	SS	Paved	Un- Paved	Total Route	Manual Rated
No.	No.	Sub	Route Name	From	То	Conc	Func	Miles	Miles	Length	SQ/FT
0962AZ	104930		BI RD SALVO RESIDENCE PARKING A	ADJACENT TO ROUTE 0242 AT MP 0.11 ON RIGHT				0.00	0.00	0.00	1,285
0962BZ	104930		BI RD SALVO RESIDENCE PARKING B	ADJACENT TO ROUTE 0242 AT MP 0.12 ON LEFT				0.00	0.00	0.00	618
0962CZ	104930		BI RD SALVO RESIDENCE PARKING C	ADJACENT TO ROUTE 0242 AT MP 0.14 ON LEFT				0.00	0.00	0.00	454
_											

Cape Hatteras National Seashore



Section 5
Paved Route Condition Rating Sheets
(CRS)



ROUTE: 0010 BI RD BODIE ISLA	AND ENTR	ANCE ROAI	TOT C	AL LENGT	H: 4.94 Miles
Section Number	0	1	2	3	4
Section Length (mi)	1.00	1.00	1.00	1.00	0.94
Traffic AADT SADT ADT Date	Click on PR	may be found at COGRAMS / NP all parks have tra		ot.gov	
Cross Section Information					
Number of Lanes	5	2	2	2	2
Paved Width (ft)	91	27	27	27	27
Lane Width (ft)	13	11	11	11	11
Shoulder Width Right (ft)**	12	12	10	12	12
Shoulder Width Left (ft)**	12	12	12	11	12
Roadway Condition Information					
SCR (Surface Condition Rating)	79	55	54	42	41
PCR (Pavement Condition Rating)	85	68	65	62	61
Distress Index Values					
Alligator Cracking Index	100	97	98	90	96
Longitudinal Cracking Index	95	90	88	84	77
Tranverse Cracking Index	94	85	88	85	84
Patching Index	100	99	100	98	99
Rutting Index	91	84	81	85	82
Roughness Condition Index (RCI)	95	89	83	91	92

^{**} Shoulder widths are measured from video at 0.50 mile intervals along route tangents. Visibility of actual shoulders in video images may affect accuracy of measured shoulder widths.



ROUTE: 0011 BI RD S OLD ORE	GON INLET	ROAD	TOTA	AL LENGTH	I: 0.18 Miles	
Section Number	0					
Section Length (mi)	0.18					
Traffic AADT SADT ADT Date	Traffic data may be found at www.efl.fhwa.dot.gov Click on PROGRAMS / NPS Traffic Data (Note: Not all parks have traffic data)					
Cross Section Information						
Number of Lanes	2					
Paved Width (ft)	25					
Lane Width (ft)	11					
Shoulder Width Right (ft)**	4					
Shoulder Width Left (ft)**	5					
Roadway Condition Information						
SCR (Surface Condition Rating)	93					
PCR (Pavement Condition Rating)	94					
Distress Index Values						
Alligator Cracking Index	100					
Longitudinal Cracking Index	100					
Tranverse Cracking Index	100					
Patching Index	100					
Rutting Index	94					
Roughness Condition Index (RCI)	100					

^{**} Shoulder widths are measured from video at 0.50 mile intervals along route tangents. Visibility of actual shoulders in video images may affect accuracy of measured shoulder widths.



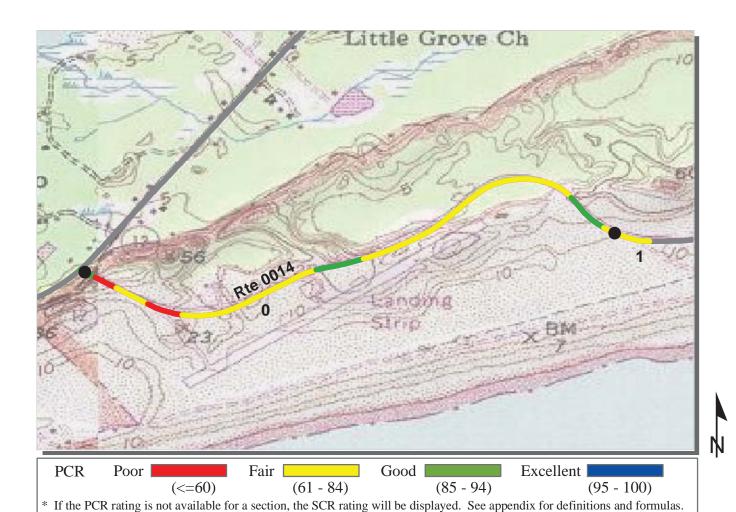
Good | **PCR** Poor Fair (61 - 84)(85 - 94)(95 - 100)(<=60)* If the PCR rating is not available for a section, the SCR rating will be displayed. See appendix for definitions and formulas.

SOUTHEAST REGION

ROUTE: 0012 HI RD LIGHTHOUSE ROAD	TOTAL LENGTH: 2.56 Miles
NOUTE: VVIZ III ND LIGHTINOUDE NOMD	

Section Number	0	1	2				
Section Length (mi)	1.00	1.00	0.56				
<i>Traffic</i> AADT	Traffic data may be found at www.efl.fhwa.dot.gov						
SADT ADT Date	Click on PROGRAMS / NPS Traffic Data (Note: Not all parks have traffic data)						
Cross Section Information							
Number of Lanes	3	3	2				
Paved Width (ft)	57	36	25				
Lane Width (ft)	29	12	10				
Shoulder Width Right (ft)**	5	12	12				
Shoulder Width Left (ft)**	7	12	8				
Roadway Condition Information							
SCR (Surface Condition Rating)	88	98	90				
PCR (Pavement Condition Rating)	92	98	90				
Distress Index Values							
Alligator Cracking Index	100	100	100				
Longitudinal Cracking Index	97	100	100				
Tranverse Cracking Index	92	100	100				
Patching Index	100	100	100				
Rutting Index	99	99	91				
Roughness Condition Index (RCI)	97	98	88				

^{**} Shoulder widths are measured from video at 0.50 mile intervals along route tangents. Visibility of actual shoulders in video images may affect accuracy of measured shoulder widths.



CAHA: CAPE HATTERAS NATIONAL SEASHORE

ROUTE: 0014 HI RD FRISCO CAMPGROUND ACCESS / BILLY MITCHELL ROAD TOTAL LENGTH: 1.06 Miles

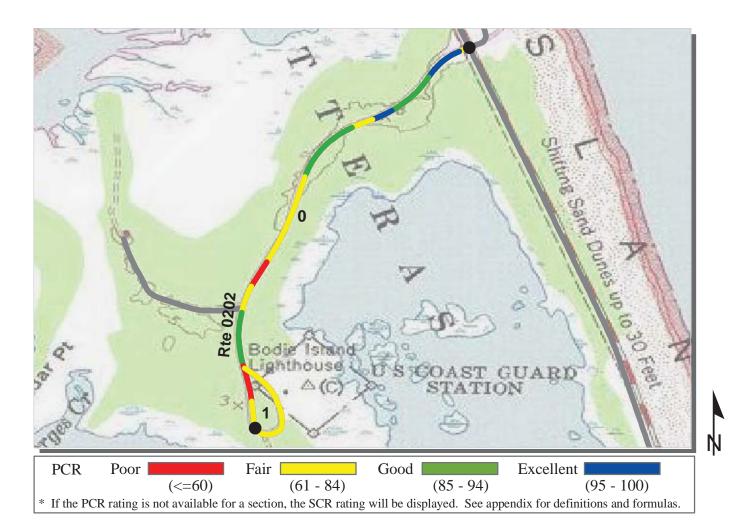
Section Number	0	1				
Section Length (mi)	1.00	0.06				
Traffic						
AADT	Traffic data may be found at www.efl.fhwa.dot.gov Click on PROGRAMS / NPS Traffic Data (Note: Not all parks have traffic data)					
SADT						
ADT Date						
Cross Section Information						
Number of Lanes	2	2				
Paved Width (ft)	23	19				
Lane Width (ft)	11	10				
Shoulder Width Right (ft)**	7	9				
Shoulder Width Left (ft)**	9	5				
Roadway Condition Information						
SCR (Surface Condition Rating)	74	81				
PCR (Pavement Condition Rating)	76	74				
Distress Index Values						
Alligator Cracking Index	100	100				
Longitudinal Cracking Index	96	100				
Tranverse Cracking Index	97	100				
Patching Index	100	100				
Rutting Index	81	81				
Roughness Condition Index (RCI)	79	63				

^{**} Shoulder widths are measured from video at 0.50 mile intervals along route tangents. Visibility of actual shoulders in video images may affect accuracy of measured shoulder widths.



ROUTE: 0201 BI RD COQUINA F Section Number	0			l	
Section Length (mi)	0.22				
Traffic	Traffic data	a may be found at	www.efl.fhwa.do	ot gov	
AADT		ROGRAMS / NPS		7go v	
SADT	(Note: Not	all parks have traf	fic data)		
ADT Date			<u> </u>		
Cross Section Information					
Number of Lanes	2				
Paved Width (ft)	19				
Lane Width (ft)	9				
Shoulder Width Right (ft)**	10				
Shoulder Width Left (ft)**	12				
Roadway Condition Information					
SCR (Surface Condition Rating)	77				
PCR (Pavement Condition Rating)	74				
Distress Index Values					
Alligator Cracking Index	100				
Longitudinal Cracking Index	100				
Tranverse Cracking Index	100				
Patching Index	100				
Rutting Index	78				
Roughness Condition Index (RCI)	67				

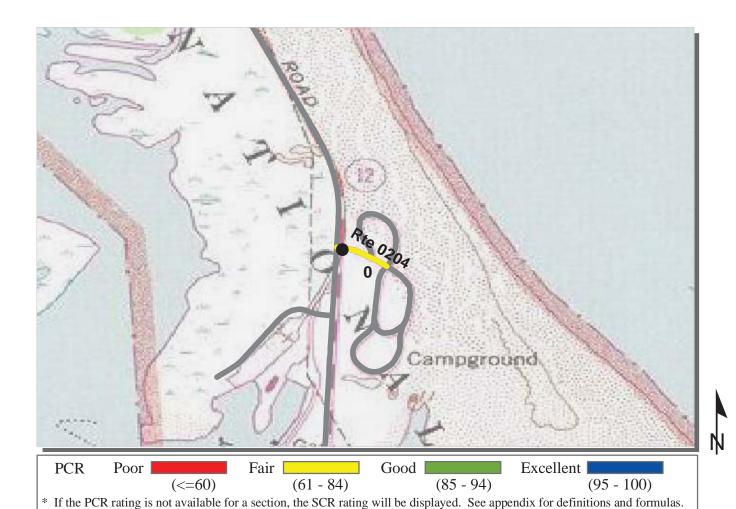
^{**} Shoulder widths are measured from video at 0.50 mile intervals along route tangents. Visibility of actual shoulders in video images may affect accuracy of measured shoulder widths.



ROUTE: 0202 BI RD BAY DRIVE	TOTAL LENGTH: 1.21 Miles

ROUTE: 0202 DI RD DAT DRIVE	101	AL LENGIT	1. 1.21 Willes			
Section Number	0	1				
Section Length (mi)	1.00	0.21				
Traffic						
AADT	Traffic data may be found at www.efl.fhwa.dot.gov Click on PROGRAMS / NPS Traffic Data (Note: Not all parks have traffic data)					
SADT						
ADT Date	(11010.11014	ii parks nave trai	iie data)			
Cross Section Information						
Number of Lanes	2	1				
Paved Width (ft)	17	17				
Lane Width (ft)	9	17				
Shoulder Width Right (ft)**	10	12				
Shoulder Width Left (ft)**	10	12				
Roadway Condition Information						
SCR (Surface Condition Rating)	75	67				
PCR (Pavement Condition Rating)	77	71				
Distress Index Values						
Alligator Cracking Index	96	100				
Longitudinal Cracking Index	96	96				
Tranverse Cracking Index	96	92				
Patching Index	99	100				
Rutting Index	89	79				
Roughness Condition Index (RCI)	80	77				

^{**} Shoulder widths are measured from video at 0.50 mile intervals along route tangents. Visibility of actual shoulders in video images may affect accuracy of measured shoulder widths.

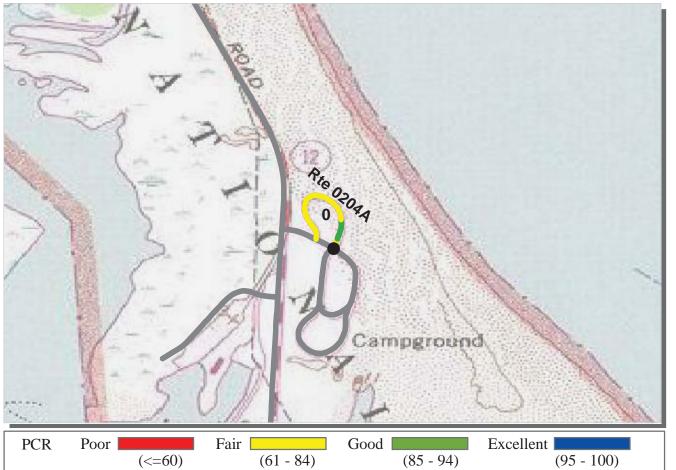


CAHA: CAPE HATTERAS NATIONAL SEASHORE

ROUTE: 0204 BI RD OREGON INLET CAMPGROUND ENTRANCE ROAD TOTAL LENGTH: 0.08 Miles

Section Number	0					
Section Length (mi)	0.08					
Traffic AADT SADT ADT Date	Traffic data may be found at www.efl.fhwa.dot.gov Click on PROGRAMS / NPS Traffic Data (Note: Not all parks have traffic data)					
Cross Section Information						
Number of Lanes	2					
Paved Width (ft)	24					
Lane Width (ft)	12					
Shoulder Width Right (ft)**	12					
Shoulder Width Left (ft)**	12					
Roadway Condition Information						
SCR (Surface Condition Rating)	68					
PCR (Pavement Condition Rating)	68					
Distress Index Values						
Alligator Cracking Index	100					
Longitudinal Cracking Index	99					
Tranverse Cracking Index	98					
Patching Index	100					
Rutting Index	70					
Roughness Condition Index (RCI)	NC					

^{**} Shoulder widths are measured from video at 0.50 mile intervals along route tangents. Visibility of actual shoulders in video images may affect accuracy of measured shoulder widths.

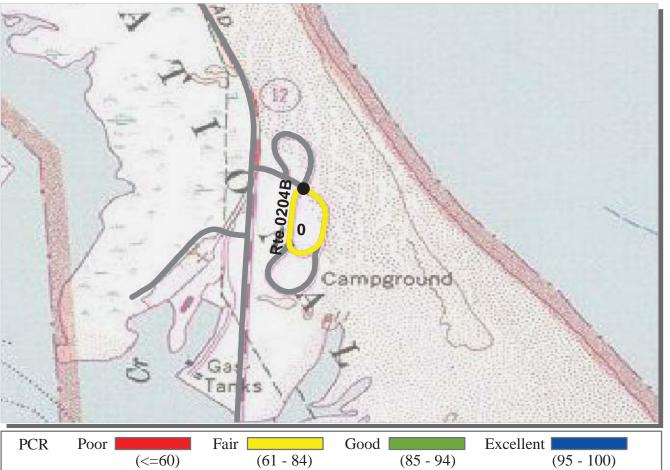


(<=60) (61 - 84) (85 - 94) (95 - 100)* If the PCR rating is not available for a section, the SCR rating will be displayed. See appendix for definitions and formulas.

SOUTHEAST REGION

ROUTE: 0204A BI RD OREGON INI	LET CAMPGI	ROUND LOO	PA TOTA	AL LENGTE	I: 0.22 Miles	
Section Number	0					
Section Length (mi)	0.22					
Traffic AADT SADT ADT Date	Traffic data may be found at www.efl.fhwa.dot.gov Click on PROGRAMS / NPS Traffic Data (Note: Not all parks have traffic data)					
Cross Section Information						
Number of Lanes	1					
Paved Width (ft)	10					
Lane Width (ft)	10					
Shoulder Width Right (ft)**	6					
Shoulder Width Left (ft)**	1					
Roadway Condition Information						
SCR (Surface Condition Rating)	82					
PCR (Pavement Condition Rating)	75					
Distress Index Values						
Alligator Cracking Index	100					
Longitudinal Cracking Index	99					
Tranverse Cracking Index	93					
Patching Index	100					
Rutting Index	90					
Roughness Condition Index (RCI)	58					

^{**} Shoulder widths are measured from video at 0.50 mile intervals along route tangents. Visibility of actual shoulders in video images may affect accuracy of measured shoulder widths.

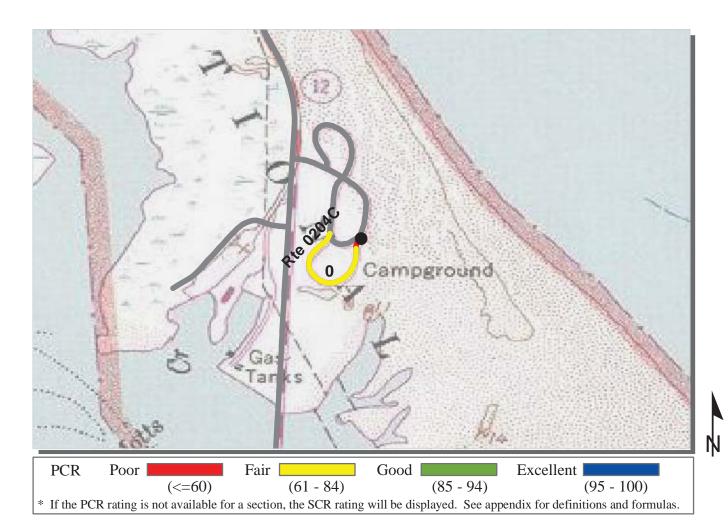


* If the PCR rating is not available for a section, the SCR rating will be displayed. See appendix for definitions and formulas.

SOUTHEAST REGION

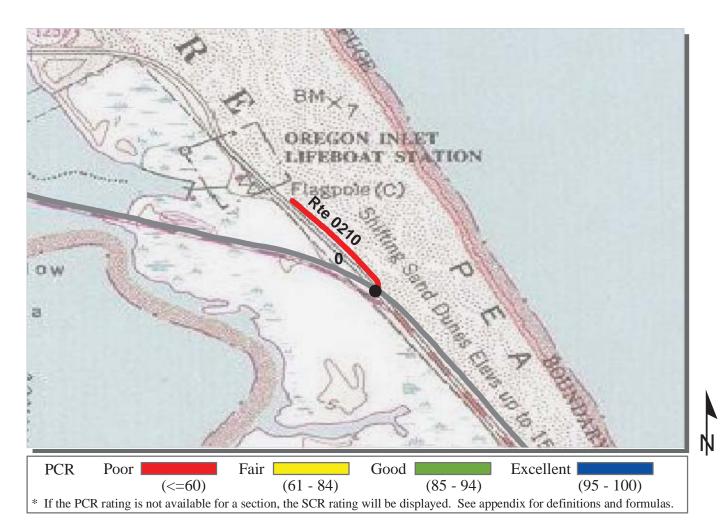
ROUTE: 0204B BI RD OREGON INI	LET CAMPGI	ROUND LOO	PB TOTA	AL LENGTE	I: 0.31 Miles	
Section Number	0					
Section Length (mi)	0.31					
Traffic AADT SADT ADT Date	Traffic data may be found at www.efl.fhwa.dot.gov Click on PROGRAMS / NPS Traffic Data (Note: Not all parks have traffic data)					
Cross Section Information						
Number of Lanes	1					
Paved Width (ft)	9					
Lane Width (ft)	9					
Shoulder Width Right (ft)**	12					
Shoulder Width Left (ft)**	12					
Roadway Condition Information						
SCR (Surface Condition Rating)	78					
PCR (Pavement Condition Rating)	70					
Distress Index Values						
Alligator Cracking Index	99					
Longitudinal Cracking Index	99					
Tranverse Cracking Index	94					
Patching Index	100					
Rutting Index	86					
Roughness Condition Index (RCI)	54					

^{**} Shoulder widths are measured from video at 0.50 mile intervals along route tangents. Visibility of actual shoulders in video images may affect accuracy of measured shoulder widths.



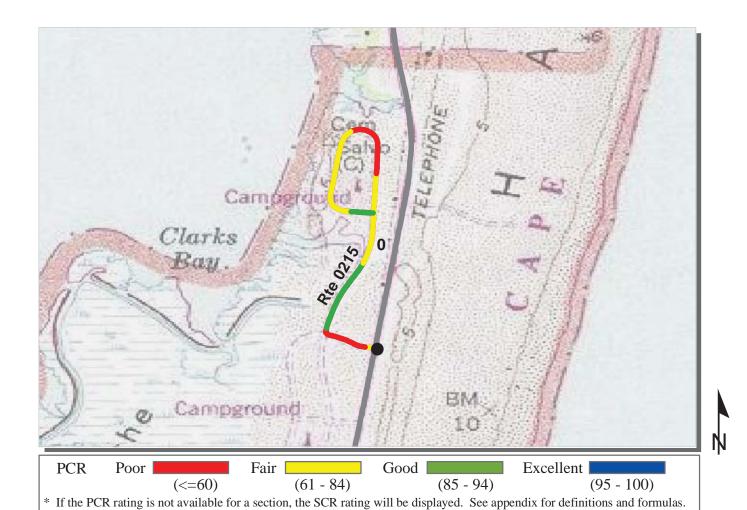
ROUTE: 0204C BI RD OREGON INLET CAMPGROUND LOOP C TOTAL LENGTH: 0.24 Miles						
Section Number	0					
Section Length (mi)	0.24					
Traffic AADT SADT ADT Date	Traffic data may be found at www.efl.fhwa.dot.gov Click on PROGRAMS / NPS Traffic Data (Note: Not all parks have traffic data)					
Cross Section Information						
Number of Lanes	1					
Paved Width (ft)	10					
Lane Width (ft)	10					
Shoulder Width Right (ft)**	5					
Shoulder Width Left (ft)**	7					
Roadway Condition Information						
SCR (Surface Condition Rating)	72					
PCR (Pavement Condition Rating)	66					
Distress Index Values						
Alligator Cracking Index	100					
Longitudinal Cracking Index	99					
Tranverse Cracking Index	93					
Patching Index	100					
Rutting Index	80					
Roughness Condition Index (RCI)	54					

^{**} Shoulder widths are measured from video at 0.50 mile intervals along route tangents. Visibility of actual shoulders in video images may affect accuracy of measured shoulder widths.



ROUTE: 0210 BI RD PEA ISLAN	D DAY USE ROAD		TOT	TOTAL LENGTH: 0.23 Miles		
Section Number	0					
Section Length (mi)	0.23					
Traffic AADT SADT ADT Date	Traffic data may be found at www.efl.fhwa.dot.gov Click on PROGRAMS / NPS Traffic Data (Note: Not all parks have traffic data)					
Cross Section Information						
Number of Lanes	2					
Paved Width (ft)	30					
Lane Width (ft)	15					
Shoulder Width Right (ft)**	11					
Shoulder Width Left (ft)**	9					
Roadway Condition Information						
SCR (Surface Condition Rating)	5					
PCR (Pavement Condition Rating)	12					
Distress Index Values						
Alligator Cracking Index	88					
Longitudinal Cracking Index	85					
Tranverse Cracking Index	78					
Patching Index	100					
Rutting Index	15					
Roughness Condition Index (RCI)	46					

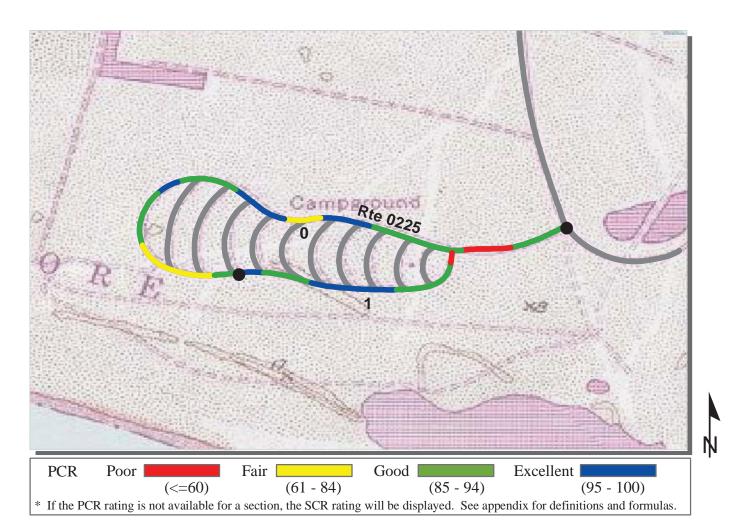
^{**} Shoulder widths are measured from video at 0.50 mile intervals along route tangents. Visibility of actual shoulders in video images may affect accuracy of measured shoulder widths.



DOUTE, 0215 DIDD CALVO DAVIJCE ACCECC	TOTAL I ENCTH, 0.75 Miles

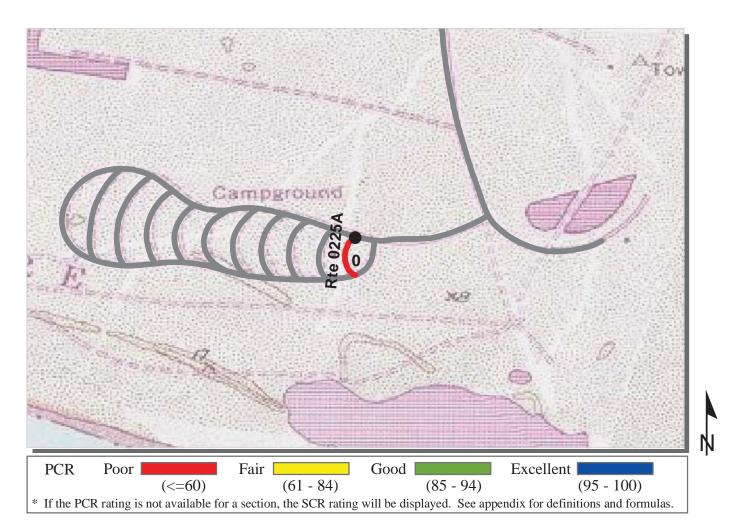
ROUTE: 0215 BI KD SALVO DAT	USE ACCI	200	101	TOTAL LENGTH: 0.75 WHIES		
Section Number	0					
Section Length (mi)	0.75					
Traffic						
AADT	Traffic data may be found at www.efl.fhwa.dot.gov Click on PROGRAMS / NPS Traffic Data (Note: Not all parks have traffic data)					
SADT						
ADT Date	(Note. Not an parks have traine data)					
Cross Section Information						
Number of Lanes	2					
Paved Width (ft)	39					
Lane Width (ft)	19					
Shoulder Width Right (ft)**	12					
Shoulder Width Left (ft)**	8					
Roadway Condition Information						
SCR (Surface Condition Rating)	73					
PCR (Pavement Condition Rating)	70					
Distress Index Values						
Alligator Cracking Index	93					
Longitudinal Cracking Index	99					
Tranverse Cracking Index	99					
Patching Index	100					
Rutting Index	83					
Roughness Condition Index (RCI)	66					

^{**} Shoulder widths are measured from video at 0.50 mile intervals along route tangents. Visibility of actual shoulders in video images may affect accuracy of measured shoulder widths.



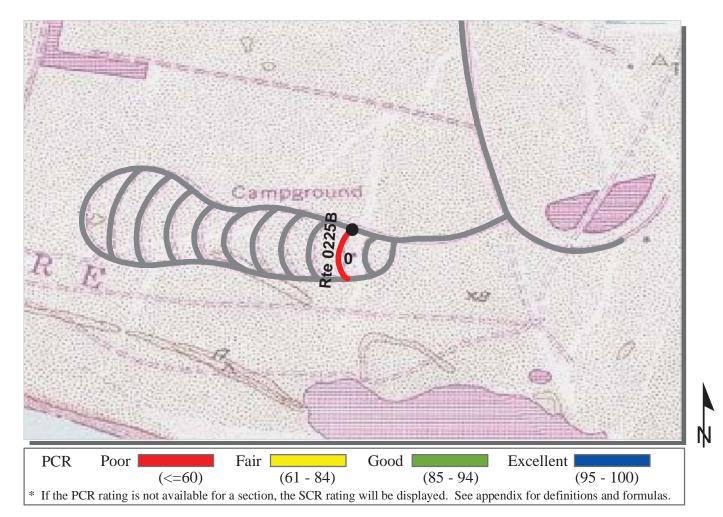
ROUTE: 0225 HI RD CAPE POINT CAMPGROUND PERIMETER LOOP ROAD TOTAL LENGTH: 1.40 Miles						
Section Number	0	1				
Section Length (mi)	1.00	0.40				
Traffic AADT SADT ADT Date	Traffic data may be found at www.efl.fhwa.dot.gov Click on PROGRAMS / NPS Traffic Data (Note: Not all parks have traffic data)					
Cross Section Information						
Number of Lanes	2	1				
Paved Width (ft)	20	12				
Lane Width (ft)	10	12				
Shoulder Width Right (ft)**	6	8				
Shoulder Width Left (ft)**	5	12				
Roadway Condition Information						
SCR (Surface Condition Rating)	89	94				
PCR (Pavement Condition Rating)	85	90				
Distress Index Values						
Alligator Cracking Index	100	100				
Longitudinal Cracking Index	100	100				
Tranverse Cracking Index	99	99				
Patching Index	100	100				
Rutting Index	91	94				
Roughness Condition Index (RCI)	78	85				

^{**} Shoulder widths are measured from video at 0.50 mile intervals along route tangents. Visibility of actual shoulders in video images may affect accuracy of measured shoulder widths.



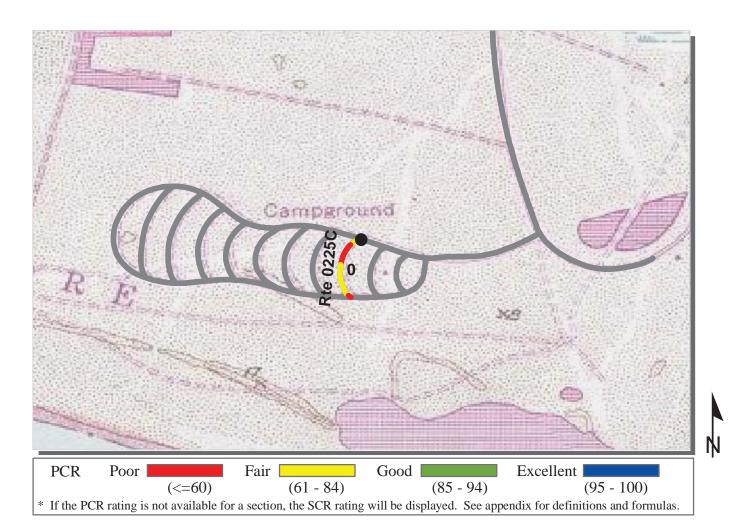
ROUTE: 0225A HI RD CAPE POINT CAMPGROUND CROSSOVER A TOTAL LENGTH: 0.09 Mil					
Section Number	0				
Section Length (mi)	0.09				
Traffic AADT SADT ADT Date	Traffic data may be found at www.efl.fhwa.dot.gov Click on PROGRAMS / NPS Traffic Data (Note: Not all parks have traffic data)				
Cross Section Information					
Number of Lanes	1				
Paved Width (ft)	12				
Lane Width (ft)	12				
Shoulder Width Right (ft)**	12				
Shoulder Width Left (ft)**	12				
Roadway Condition Information					
SCR (Surface Condition Rating)	51				
PCR (Pavement Condition Rating)	51				
Distress Index Values					
Alligator Cracking Index	94				
Longitudinal Cracking Index	90				
Tranverse Cracking Index	73				
Patching Index	100				
Rutting Index	95				
Roughness Condition Index (RCI)	NC				

^{**} Shoulder widths are measured from video at 0.50 mile intervals along route tangents. Visibility of actual shoulders in video images may affect accuracy of measured shoulder widths.



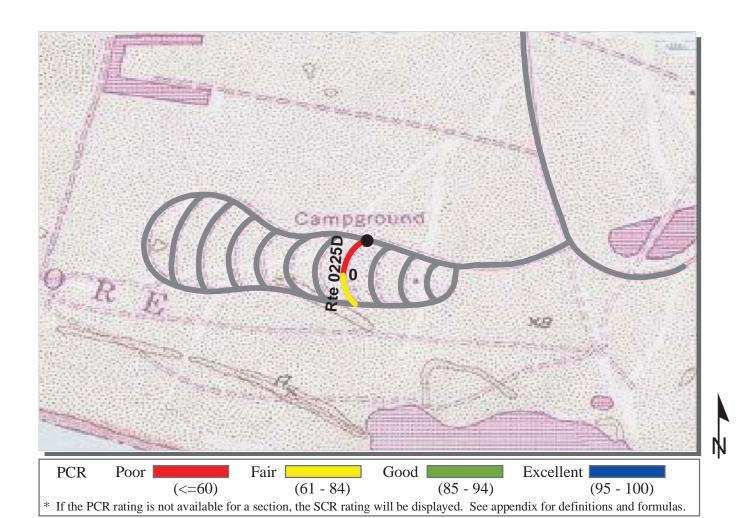
ROUTE: 0225B HI RD CAPE POINT CA	MPGROUND (CROSSOVER I	B TOT.	TOTAL LENGTH: 0.11 Miles		
Section Number	0					
Section Length (mi)	0.11					
Traffic	Traffic data	any ha found at y	verse of flores de	-t		
AADT	Traffic data may be found at www.efl.fhwa.dot.gov Click on PROGRAMS / NPS Traffic Data (Note: Not all parks have traffic data)					
SADT						
ADT Date	,	(1100. 110t an parks have dame data)				
Cross Section Information						
Number of Lanes	1					
Paved Width (ft)	11					
Lane Width (ft)	11					
Shoulder Width Right (ft)**	12					
Shoulder Width Left (ft)**	12					
Roadway Condition Information						
SCR (Surface Condition Rating)	43					
PCR (Pavement Condition Rating)	42					
Distress Index Values						
Alligator Cracking Index	96					
Longitudinal Cracking Index	87					
Tranverse Cracking Index	64					
Patching Index	100					
Rutting Index	95					
Roughness Condition Index (RCI)	59					

^{**} Shoulder widths are measured from video at 0.50 mile intervals along route tangents. Visibility of actual shoulders in video images may affect accuracy of measured shoulder widths.



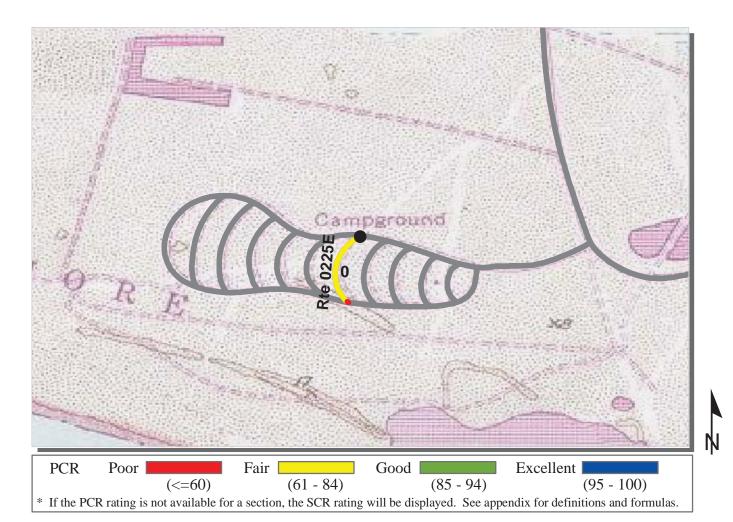
ROUTE: 0225C HI RD CAPE POINT CA	MPGROUND (CROSSOVER	C TOTA	AL LENGTE	I: 0.13 Miles	
Section Number	0					
Section Length (mi)	0.13					
Traffic AADT SADT ADT Date	Traffic data may be found at www.efl.fhwa.dot.gov Click on PROGRAMS / NPS Traffic Data (Note: Not all parks have traffic data)					
Cross Section Information						
Number of Lanes	1					
Paved Width (ft)	12					
Lane Width (ft)	12					
Shoulder Width Right (ft)**	12					
Shoulder Width Left (ft)**	12					
Roadway Condition Information						
SCR (Surface Condition Rating)	55					
PCR (Pavement Condition Rating)	58					
Distress Index Values						
Alligator Cracking Index	99					
Longitudinal Cracking Index	91					
Tranverse Cracking Index	73					
Patching Index	100					
Rutting Index	92					
Roughness Condition Index (RCI)	70					

^{**} Shoulder widths are measured from video at 0.50 mile intervals along route tangents. Visibility of actual shoulders in video images may affect accuracy of measured shoulder widths.



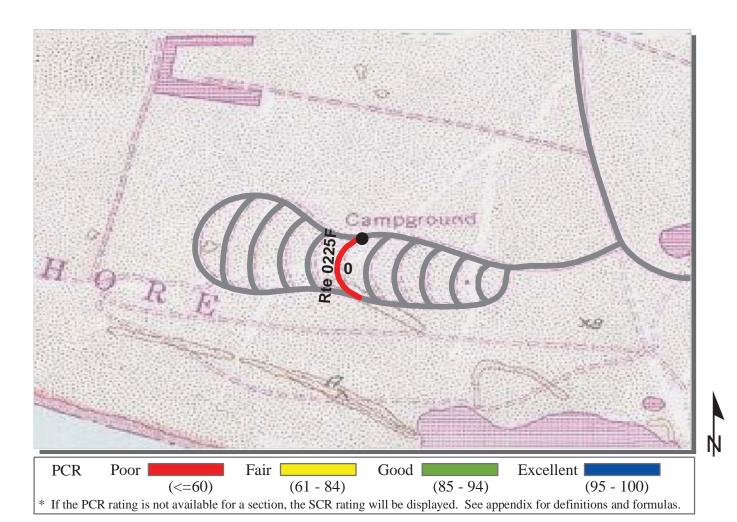
ROUTE: 0225D HI RD CAPE POINT CA	MPGROUND (CROSSOVER	D TOT	AL LENGTH	I: 0.14 Miles	
Section Number	0					
Section Length (mi)	0.14					
Traffic AADT SADT ADT Date	Traffic data may be found at www.efl.fhwa.dot.gov Click on PROGRAMS / NPS Traffic Data (Note: Not all parks have traffic data)					
Cross Section Information						
Number of Lanes	1					
Paved Width (ft)	12					
Lane Width (ft)	12					
Shoulder Width Right (ft)**	12					
Shoulder Width Left (ft)**	12					
Roadway Condition Information						
SCR (Surface Condition Rating)	60					
PCR (Pavement Condition Rating)	61					
Distress Index Values						
Alligator Cracking Index	100					
Longitudinal Cracking Index	90					
Tranverse Cracking Index	81					
Patching Index	100					
Rutting Index	90					
Roughness Condition Index (RCI)	65					

^{**} Shoulder widths are measured from video at 0.50 mile intervals along route tangents. Visibility of actual shoulders in video images may affect accuracy of measured shoulder widths.



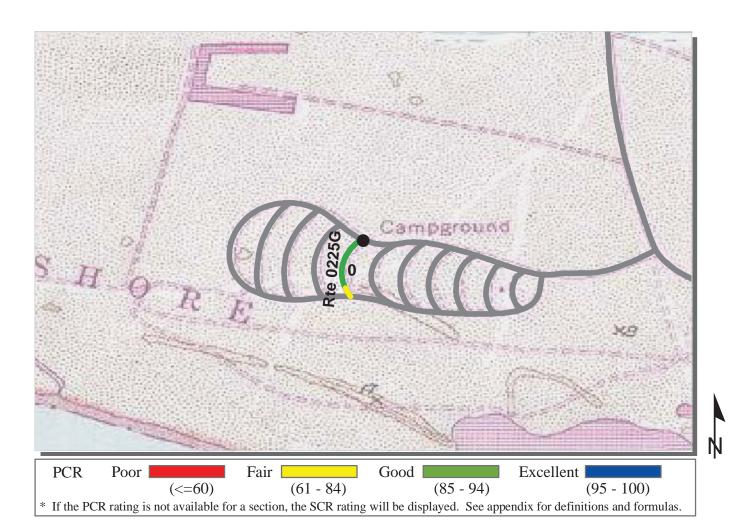
Section Number	0						
Section Length (mi)	0.15						
Traffic AADT SADT ADT Date	Traffic data may be found at www.efl.fhwa.dot.gov Click on PROGRAMS / NPS Traffic Data (Note: Not all parks have traffic data)						
Cross Section Information							
Number of Lanes	1						
Paved Width (ft)	12						
Lane Width (ft)	12						
Shoulder Width Right (ft)**	12						
Shoulder Width Left (ft)**	12						
Roadway Condition Information							
SCR (Surface Condition Rating)	67						
PCR (Pavement Condition Rating)	65						
Distress Index Values							
Alligator Cracking Index	97						
Longitudinal Cracking Index	93						
Tranverse Cracking Index	85						
Patching Index	100						
Rutting Index	93						
Roughness Condition Index (RCI)	57						

^{**} Shoulder widths are measured from video at 0.50 mile intervals along route tangents. Visibility of actual shoulders in video images may affect accuracy of measured shoulder widths.



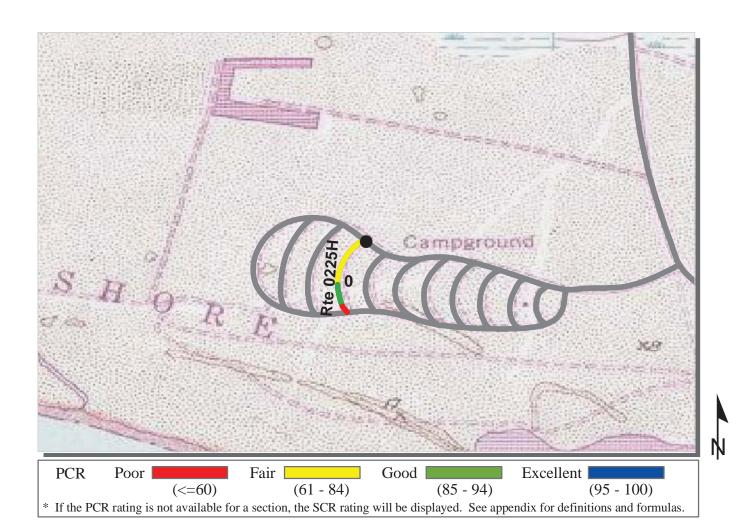
ROUTE: 0225F HI RD CAPE POINT CA	MPGROUND (CROSSOVER I	TOTA	AL LENGTE	I: 0.14 Miles		
Section Number	0						
Section Length (mi)	0.14						
Traffic AADT SADT ADT Date	Traffic data may be found at www.efl.fhwa.dot.gov Click on PROGRAMS / NPS Traffic Data (Note: Not all parks have traffic data)						
Cross Section Information							
Number of Lanes	1						
Paved Width (ft)	12						
Lane Width (ft)	12						
Shoulder Width Right (ft)**	12						
Shoulder Width Left (ft)**	12						
Roadway Condition Information							
SCR (Surface Condition Rating)	48						
PCR (Pavement Condition Rating)	51						
Distress Index Values							
Alligator Cracking Index	89						
Longitudinal Cracking Index	93						
Tranverse Cracking Index	80						
Patching Index	100						
Rutting Index	86						
Roughness Condition Index (RCI)	66						

^{**} Shoulder widths are measured from video at 0.50 mile intervals along route tangents. Visibility of actual shoulders in video images may affect accuracy of measured shoulder widths.



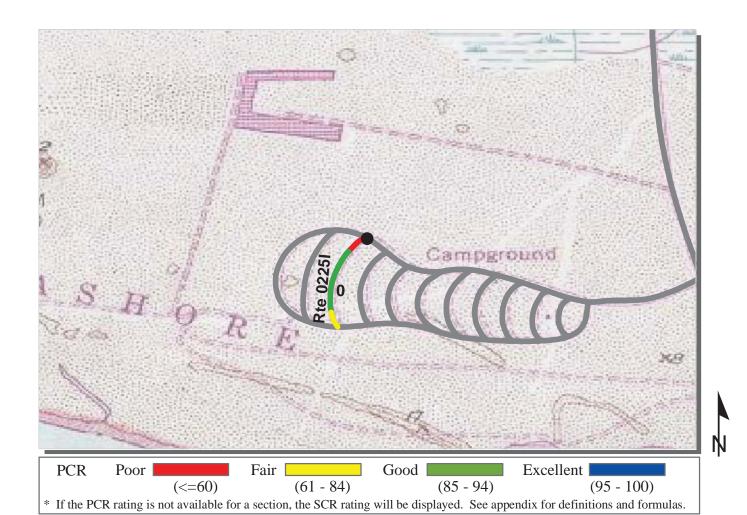
ROUTE: 0225G HI RD CAPE POINT CA	MPGROUND	CROSSOVER	G TOTA	AL LENGTH	H: 0.12 Miles	
Section Number	0					
Section Length (mi)	0.12					
Traffic AADT SADT ADT Date	Traffic data may be found at www.efl.fhwa.dot.gov Click on PROGRAMS / NPS Traffic Data (Note: Not all parks have traffic data)					
Cross Section Information						
Number of Lanes	1					
Paved Width (ft)	12					
Lane Width (ft)	12					
Shoulder Width Right (ft)**	12					
Shoulder Width Left (ft)**	12					
Roadway Condition Information						
SCR (Surface Condition Rating)	83					
PCR (Pavement Condition Rating)	84					
Distress Index Values						
Alligator Cracking Index	98					
Longitudinal Cracking Index	97					
Tranverse Cracking Index	89					
Patching Index	100					
Rutting Index	99					
Roughness Condition Index (RCI)	93					

^{**} Shoulder widths are measured from video at 0.50 mile intervals along route tangents. Visibility of actual shoulders in video images may affect accuracy of measured shoulder widths.



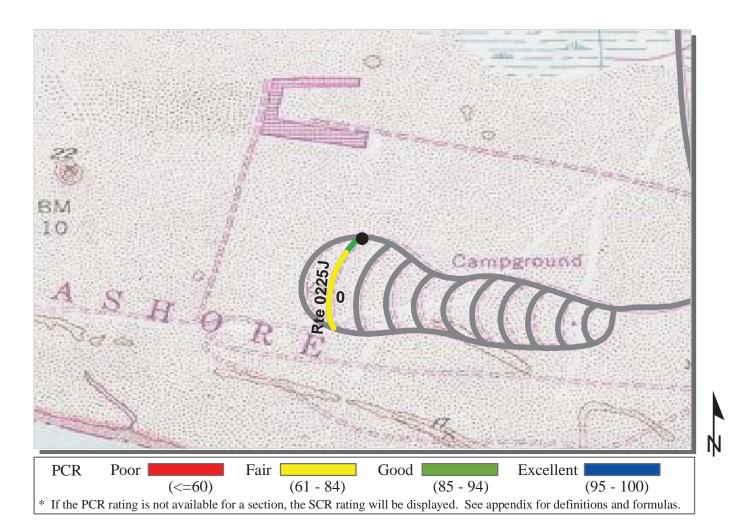
Section Number	0					
Section Length (mi)	0.16					
Traffic AADT SADT ADT Date	Traffic data may be found at www.efl.fhwa.dot.gov Click on PROGRAMS / NPS Traffic Data (Note: Not all parks have traffic data)					
Cross Section Information						
Number of Lanes	1					
Paved Width (ft)	12					
Lane Width (ft)	12					
Shoulder Width Right (ft)**	12					
Shoulder Width Left (ft)**	12					
Roadway Condition Information						
SCR (Surface Condition Rating)	75					
PCR (Pavement Condition Rating)	78					
Distress Index Values						
Alligator Cracking Index	99					
Longitudinal Cracking Index	97					
Tranverse Cracking Index	86					
Patching Index	100					
Rutting Index	94					
Roughness Condition Index (RCI)	84					

^{**} Shoulder widths are measured from video at 0.50 mile intervals along route tangents. Visibility of actual shoulders in video images may affect accuracy of measured shoulder widths.



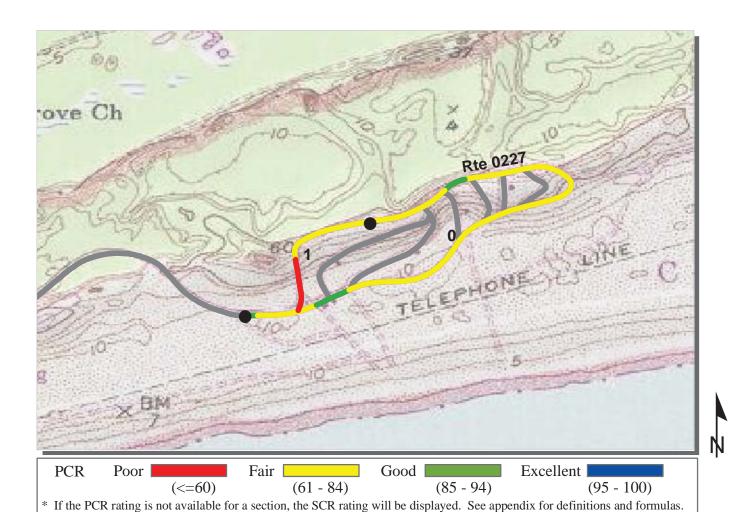
ROUTE: 02251 HI RD CAPE POINT CAP	MPGROUND C	ROSSOVER I	TOTA	AL LENGTE	I: 0.19 Miles	
Section Number	0					
Section Length (mi)	0.19					
Traffic AADT SADT ADT Date	Traffic data may be found at www.efl.fhwa.dot.gov Click on PROGRAMS / NPS Traffic Data (Note: Not all parks have traffic data)					
Cross Section Information						
Number of Lanes	1					
Paved Width (ft)	11					
Lane Width (ft)	11					
Shoulder Width Right (ft)**	12					
Shoulder Width Left (ft)**	12					
Roadway Condition Information						
SCR (Surface Condition Rating)	73					
PCR (Pavement Condition Rating)	77					
Distress Index Values						
Alligator Cracking Index	97					
Longitudinal Cracking Index	97					
Tranverse Cracking Index	87					
Patching Index	100					
Rutting Index	93					
Roughness Condition Index (RCI)	95					

^{**} Shoulder widths are measured from video at 0.50 mile intervals along route tangents. Visibility of actual shoulders in video images may affect accuracy of measured shoulder widths.



ROUTE: 0225J HI RD CAPE POINT CAI	MPGROUND (CROSSOVER J	TOT	AL LENGTH	H: 0.19 Miles	
Section Number	0					
Section Length (mi)	0.19					
Traffic AADT SADT ADT Date	Traffic data may be found at www.efl.fhwa.dot.gov Click on PROGRAMS / NPS Traffic Data (Note: Not all parks have traffic data)					
Cross Section Information						
Number of Lanes	1					
Paved Width (ft)	12					
Lane Width (ft)	12					
Shoulder Width Right (ft)**	12					
Shoulder Width Left (ft)**	12					
Roadway Condition Information						
SCR (Surface Condition Rating)	81					
PCR (Pavement Condition Rating)	81					
Distress Index Values						
Alligator Cracking Index	100					
Longitudinal Cracking Index	98					
Tranverse Cracking Index	89					
Patching Index	100					
Rutting Index	95					
Roughness Condition Index (RCI)	81					

^{**} Shoulder widths are measured from video at 0.50 mile intervals along route tangents. Visibility of actual shoulders in video images may affect accuracy of measured shoulder widths.

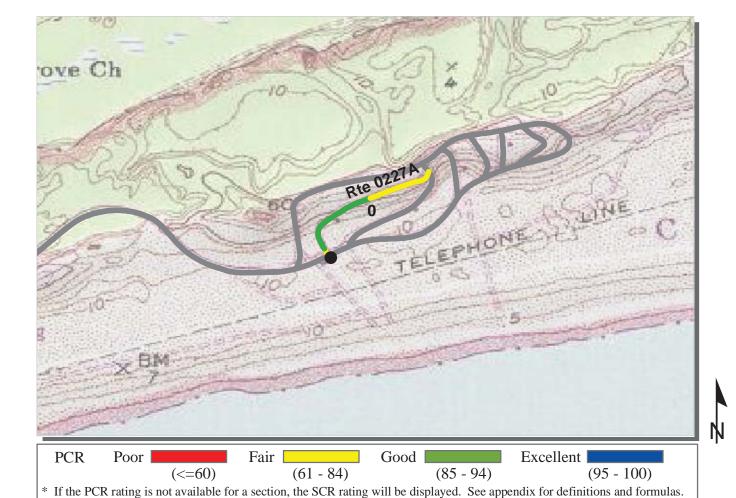


CAHA: CAPE HATTERAS NATIONAL SEASHORE

ROUTE: 0227 HI RD FRISCO CAMPGROUND PERIMETER LOOP ROAD TOTAL LENGTH: 1,25 Miles

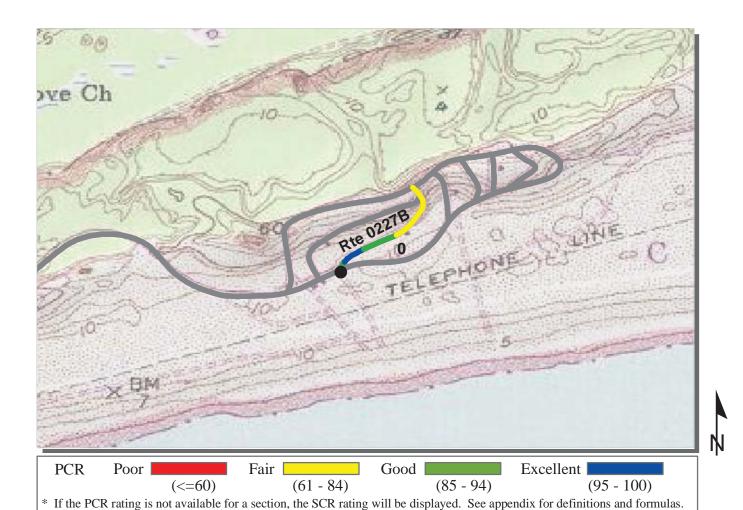
Section Number	0	1				
Section Length (mi)	1.00	0.25				
Traffic AADT SADT ADT Date	Traffic data may be found at www.efl.fhwa.dot.gov Click on PROGRAMS / NPS Traffic Data (Note: Not all parks have traffic data)					
Cross Section Information						
Number of Lanes	2	1				
Paved Width (ft)	22	12				
Lane Width (ft)	10	12				
Shoulder Width Right (ft)**	8	3				
Shoulder Width Left (ft)**	10	2				
Roadway Condition Information						
SCR (Surface Condition Rating)	88	78				
PCR (Pavement Condition Rating)	78	67				
Distress Index Values						
Alligator Cracking Index	100	100				
Longitudinal Cracking Index	98	98				
Tranverse Cracking Index	98	96				
Patching Index	100	100				
Rutting Index	91	84				
Roughness Condition Index (RCI)	63	50				

^{**} Shoulder widths are measured from video at 0.50 mile intervals along route tangents. Visibility of actual shoulders in video images may affect accuracy of measured shoulder widths.



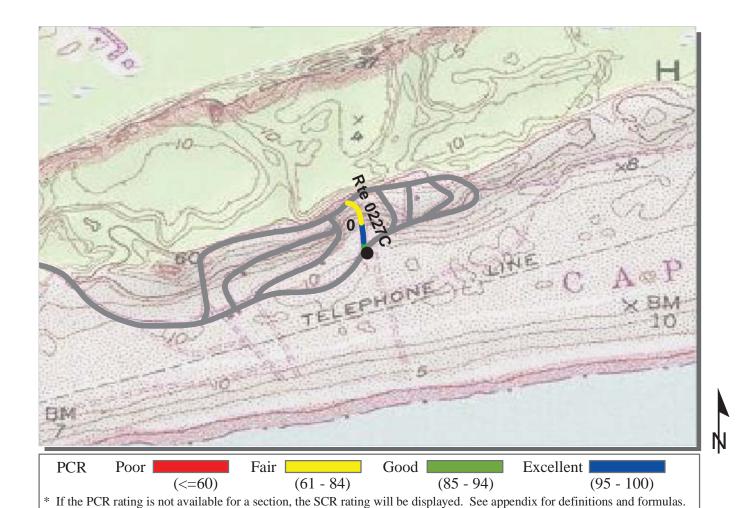
ROUTE: 0227A HI RD FRISCO CAM	IPGROUND (CROSSOVER	A TOTA	AL LENGTE	I: 0.27 Miles		
Section Number	0						
Section Length (mi)	0.27						
Traffic AADT SADT ADT Date	Traffic data may be found at www.efl.fhwa.dot.gov Click on PROGRAMS / NPS Traffic Data (Note: Not all parks have traffic data)						
Cross Section Information							
Number of Lanes	1						
Paved Width (ft)	13						
Lane Width (ft)	13						
Shoulder Width Right (ft)**	4						
Shoulder Width Left (ft)**	4						
Roadway Condition Information							
SCR (Surface Condition Rating)	92						
PCR (Pavement Condition Rating)	82						
Distress Index Values							
Alligator Cracking Index	100						
Longitudinal Cracking Index	99						
Tranverse Cracking Index	98						
Patching Index	100						
Rutting Index	95						
Roughness Condition Index (RCI)	59						

^{**} Shoulder widths are measured from video at 0.50 mile intervals along route tangents. Visibility of actual shoulders in video images may affect accuracy of measured shoulder widths.



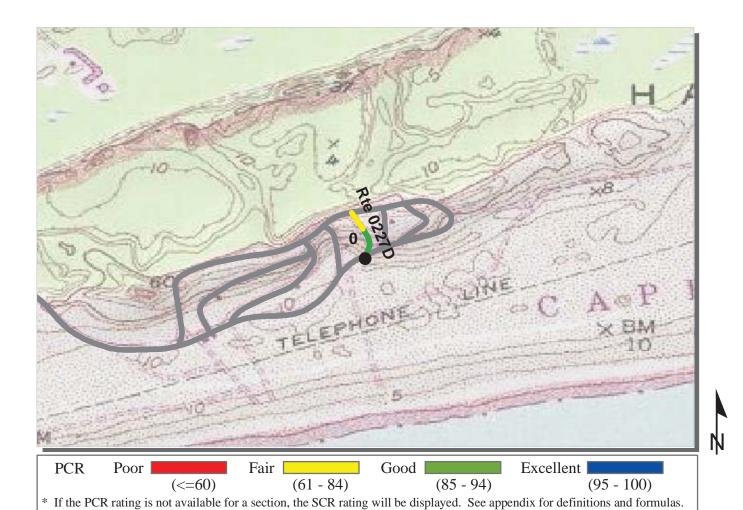
ROUTE: 0227B HI RD FRISCO CAMPGROUND CROSSOVER B TOTAL LENGTH:							
Section Number	0						
Section Length (mi)	0.23						
Traffic AADT SADT ADT Date	Traffic data may be found at www.efl.fhwa.dot.gov Click on PROGRAMS / NPS Traffic Data (Note: Not all parks have traffic data)						
Cross Section Information							
Number of Lanes	1						
Paved Width (ft)	13						
Lane Width (ft)	13						
Shoulder Width Right (ft)**	4						
Shoulder Width Left (ft)**	4						
Roadway Condition Information							
SCR (Surface Condition Rating)	95						
PCR (Pavement Condition Rating)	84						
Distress Index Values							
Alligator Cracking Index	100						
Longitudinal Cracking Index	99						
Tranverse Cracking Index	99						
Patching Index	100						
Rutting Index	98						
Roughness Condition Index (RCI)	56						

^{**} Shoulder widths are measured from video at 0.50 mile intervals along route tangents. Visibility of actual shoulders in video images may affect accuracy of measured shoulder widths.



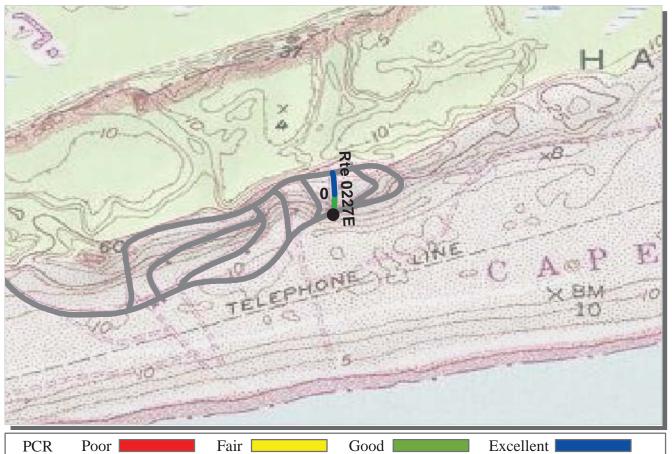
ROUTE: 0227C HI RD FRISCO CAM	IPGROUND (CROSSOVER	C TOTA	AL LENGTH	H: 0.10 Miles	
Section Number	0					
Section Length (mi)	0.10					
Traffic AADT SADT ADT Date	Traffic data may be found at www.efl.fhwa.dot.gov Click on PROGRAMS / NPS Traffic Data (Note: Not all parks have traffic data)					
Cross Section Information						
Number of Lanes	1					
Paved Width (ft)	12					
Lane Width (ft)	12					
Shoulder Width Right (ft)**	7					
Shoulder Width Left (ft)**	4					
Roadway Condition Information						
SCR (Surface Condition Rating)	95					
PCR (Pavement Condition Rating)	88					
Distress Index Values						
Alligator Cracking Index	100					
Longitudinal Cracking Index	99					
Tranverse Cracking Index	98					
Patching Index	100					
Rutting Index	98					
Roughness Condition Index (RCI)	48					

^{**} Shoulder widths are measured from video at 0.50 mile intervals along route tangents. Visibility of actual shoulders in video images may affect accuracy of measured shoulder widths.



Section Number	0				
Section Length (mi)	0.09				
Traffic	Traffic da	ta may be found at	www off fhwa d	ot gov	
AADT	1	PROGRAMS / NPS		ot.gov	
SADT		t all parks have traf			
ADT Date		1			
Cross Section Information					
Number of Lanes	1				
Paved Width (ft)	15				
Lane Width (ft)	15				
Shoulder Width Right (ft)**	4				
Shoulder Width Left (ft)**	5				
Roadway Condition Information					
SCR (Surface Condition Rating)	90				
PCR (Pavement Condition Rating)	81				
Distress Index Values					
Alligator Cracking Index	100				
Longitudinal Cracking Index	99				
Tranverse Cracking Index	96				
Patching Index	100				
Rutting Index	95				
Roughness Condition Index (RCI)	37				

^{**} Shoulder widths are measured from video at 0.50 mile intervals along route tangents. Visibility of actual shoulders in video images may affect accuracy of measured shoulder widths.

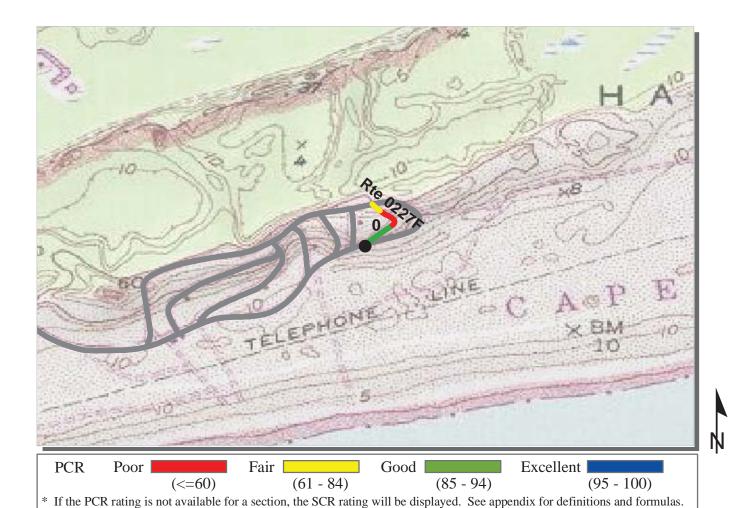


(<=60) (61 - 84) (85 - 94) (95 - 100)* If the PCR rating is not available for a section, the SCR rating will be displayed. See appendix for definitions and formulas.

SOUTHEAST REGION

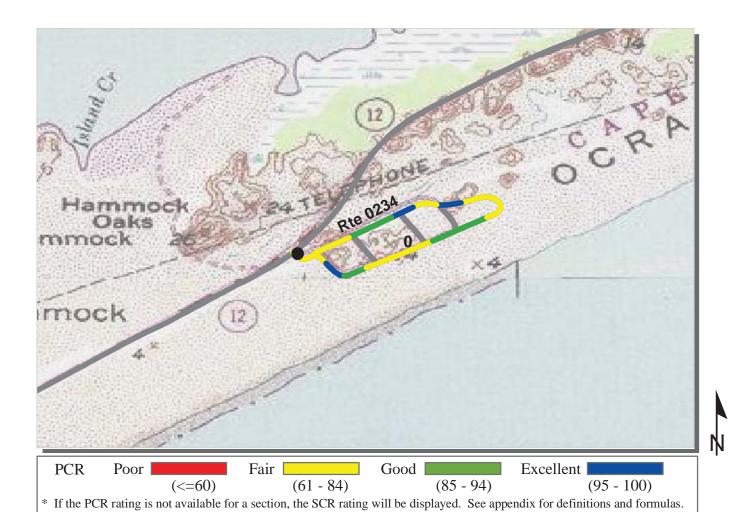
ROUTE: 0227E HI RD FRISCO CAM	IPGROUND (CROSSOVER	E TOT	AL LENGTI	H: 0.08 Miles	
Section Number	0					
Section Length (mi)	0.08					
Traffic AADT SADT ADT Date	Traffic data may be found at www.efl.fhwa.dot.gov Click on PROGRAMS / NPS Traffic Data (Note: Not all parks have traffic data)					
Cross Section Information						
Number of Lanes	1					
Paved Width (ft)	15					
Lane Width (ft)	15					
Shoulder Width Right (ft)**	5					
Shoulder Width Left (ft)**	6					
Roadway Condition Information						
SCR (Surface Condition Rating)	95					
PCR (Pavement Condition Rating)	95					
Distress Index Values						
Alligator Cracking Index	100					
Longitudinal Cracking Index	98					
Tranverse Cracking Index	98					
Patching Index	100					
Rutting Index	99					
Roughness Condition Index (RCI)	NC					

^{**} Shoulder widths are measured from video at 0.50 mile intervals along route tangents. Visibility of actual shoulders in video images may affect accuracy of measured shoulder widths.



Section Number	0					
Section Length (mi)	0.11					
Traffic AADT SADT ADT Date	Traffic data may be found at www.efl.fhwa.dot.gov Click on PROGRAMS / NPS Traffic Data (Note: Not all parks have traffic data)					
Cross Section Information						
Number of Lanes	1					
Paved Width (ft)	19					
Lane Width (ft)	19					
Shoulder Width Right (ft)**	10					
Shoulder Width Left (ft)**	12					
Roadway Condition Information						
SCR (Surface Condition Rating)	90					
PCR (Pavement Condition Rating)	80					
Distress Index Values						
Alligator Cracking Index	100					
Longitudinal Cracking Index	100					
Tranverse Cracking Index	98					
Patching Index	100					
Rutting Index	92					
Roughness Condition Index (RCI)	40					

^{**} Shoulder widths are measured from video at 0.50 mile intervals along route tangents. Visibility of actual shoulders in video images may affect accuracy of measured shoulder widths.



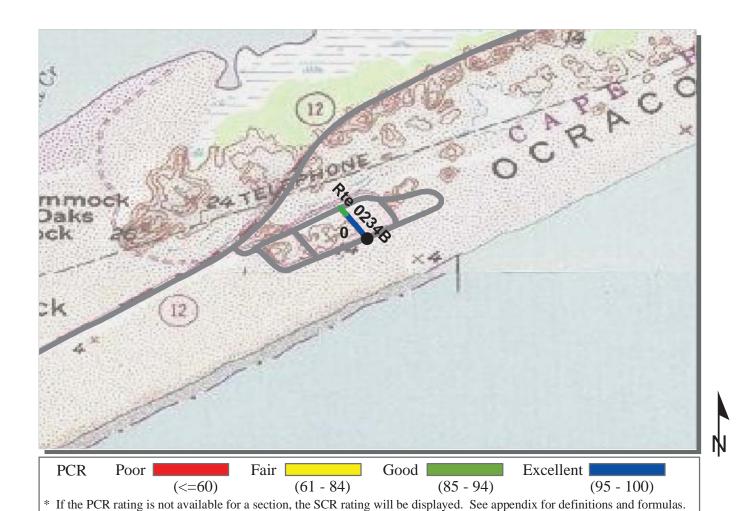
ROUTE: 0234 OI RD OCRACOKE CAMPGR	OUND PERIME	TER LOOP RO	AD TOTA	AL LENGTE	I: 0.74 Miles	
Section Number	0					
Section Length (mi)	0.74					
Traffic AADT SADT ADT Date	Traffic data may be found at www.efl.fhwa.dot.gov Click on PROGRAMS / NPS Traffic Data (Note: Not all parks have traffic data)					
Cross Section Information						
Number of Lanes	2					
Paved Width (ft)	46					
Lane Width (ft)	14					
Shoulder Width Right (ft)**	12					
Shoulder Width Left (ft)**	12					
Roadway Condition Information						
SCR (Surface Condition Rating)	91					
PCR (Pavement Condition Rating)	84					
Distress Index Values						
Alligator Cracking Index	100					
Longitudinal Cracking Index	100					
Tranverse Cracking Index	100					
Patching Index	100					
Rutting Index	92					
Roughness Condition Index (RCI)	70					

^{**} Shoulder widths are measured from video at 0.50 mile intervals along route tangents. Visibility of actual shoulders in video images may affect accuracy of measured shoulder widths.



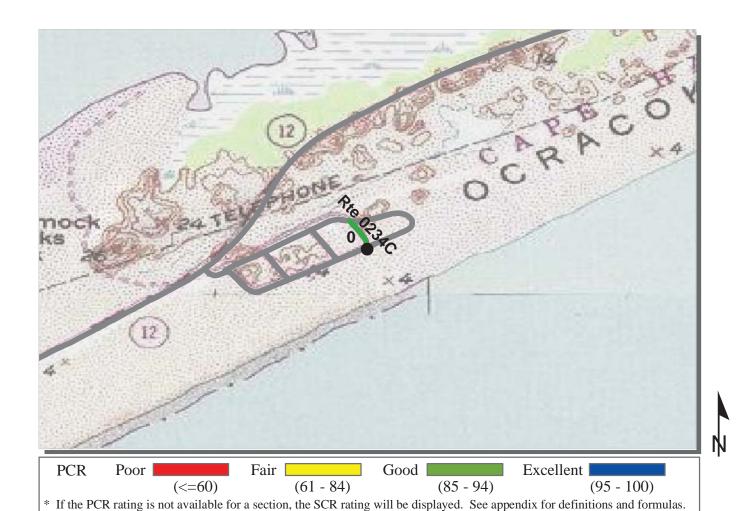
ROUTE: 0234A OI RD OCRACOKE CA	MPGROUND (CROSSOVER A	TOT	AL LENGTH	H: 0.06 Miles	
Section Number	0					
Section Length (mi)	0.06					
Traffic AADT SADT ADT Date	Traffic data may be found at www.efl.fhwa.dot.gov Click on PROGRAMS / NPS Traffic Data (Note: Not all parks have traffic data)					
Cross Section Information						
Number of Lanes	2					
Paved Width (ft)	15					
Lane Width (ft)	8					
Shoulder Width Right (ft)**	4					
Shoulder Width Left (ft)**	9					
Roadway Condition Information						
SCR (Surface Condition Rating)	90					
PCR (Pavement Condition Rating)	90					
Distress Index Values						
Alligator Cracking Index	100					
Longitudinal Cracking Index	100					
Tranverse Cracking Index	100					
Patching Index	100					
Rutting Index	90					
Roughness Condition Index (RCI)	NC					

^{**} Shoulder widths are measured from video at 0.50 mile intervals along route tangents. Visibility of actual shoulders in video images may affect accuracy of measured shoulder widths.



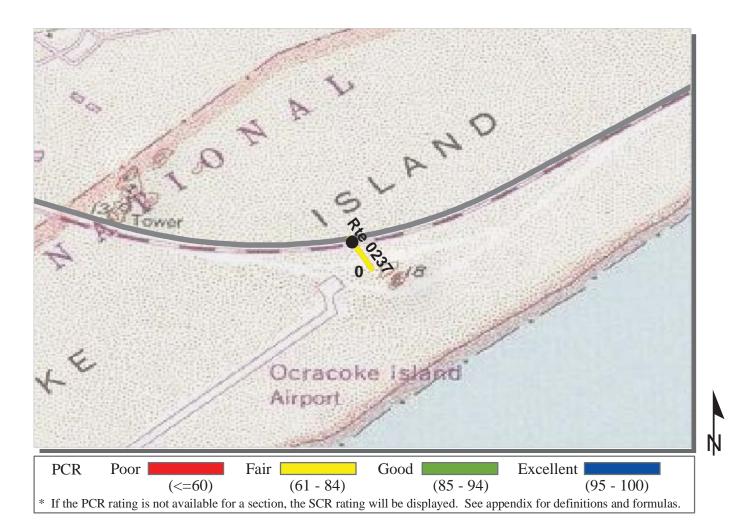
ROUTE: 0234B OI RD OCRACOKE CAI	MPGROUND C	CROSSOVER B	TOT	AL LENGTE	I: 0.07 Miles	
Section Number	0					
Section Length (mi)	0.07					
Traffic AADT SADT ADT Date	Traffic data may be found at www.efl.fhwa.dot.gov Click on PROGRAMS / NPS Traffic Data (Note: Not all parks have traffic data)					
Cross Section Information						
Number of Lanes	2					
Paved Width (ft)	15					
Lane Width (ft)	8					
Shoulder Width Right (ft)**	11					
Shoulder Width Left (ft)**	12					
Roadway Condition Information						
SCR (Surface Condition Rating)	95					
PCR (Pavement Condition Rating)	89					
Distress Index Values						
Alligator Cracking Index	100					
Longitudinal Cracking Index	100					
Tranverse Cracking Index	100					
Patching Index	100					
Rutting Index	95					
Roughness Condition Index (RCI)	32					

^{**} Shoulder widths are measured from video at 0.50 mile intervals along route tangents. Visibility of actual shoulders in video images may affect accuracy of measured shoulder widths.



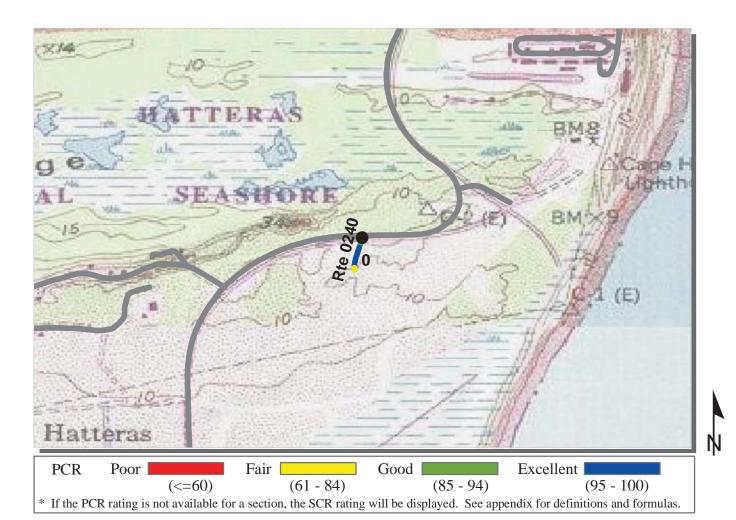
ROUTE: 0234C OI RD OCRACOKE CA	MPGROUND (CROSSOVER O	TOT.	TOTAL LENGTH: 0.06 Miles		
Section Number	0					
Section Length (mi)	0.06					
Traffic						
AADT	Traffic data may be found at www.efl.fhwa.dot.gov Click on PROGRAMS / NPS Traffic Data (Note: Not all parks have traffic data)					
SADT						
ADT Date						
Cross Section Information						
Number of Lanes	2					
Paved Width (ft)	15					
Lane Width (ft)	8					
Shoulder Width Right (ft)**	6					
Shoulder Width Left (ft)**	12					
Roadway Condition Information						
SCR (Surface Condition Rating)	92					
PCR (Pavement Condition Rating)	92					
Distress Index Values						
Alligator Cracking Index	100					
Longitudinal Cracking Index	99					
Tranverse Cracking Index	99					
Patching Index	100					
Rutting Index	93					
Roughness Condition Index (RCI)	NC					

^{**} Shoulder widths are measured from video at 0.50 mile intervals along route tangents. Visibility of actual shoulders in video images may affect accuracy of measured shoulder widths.



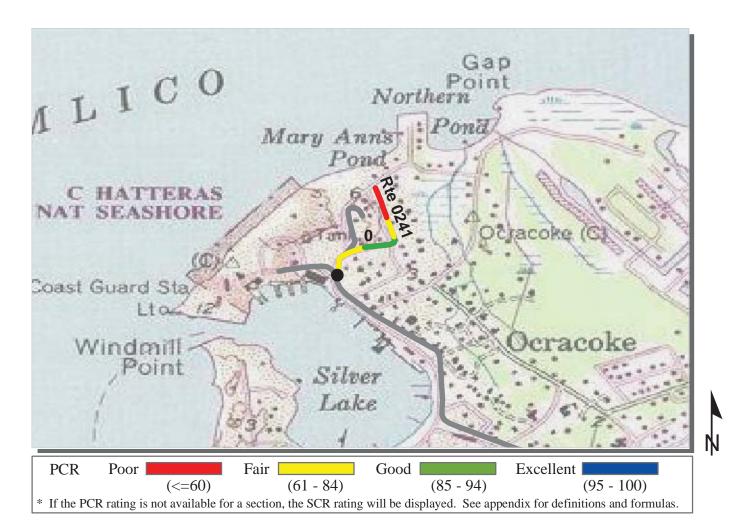
ROUTE: 0237 OI RD RAMP 52 PA	ARKING AR	EA ACCESS	TOTA	AL LENGTH	I: 0.06 Miles	
Section Number	0					
Section Length (mi)	0.06					
Traffic AADT SADT ADT Date	Traffic data may be found at www.efl.fhwa.dot.gov Click on PROGRAMS / NPS Traffic Data (Note: Not all parks have traffic data)					
Cross Section Information						
Number of Lanes	2					
Paved Width (ft)	18					
Lane Width (ft)	9					
Shoulder Width Right (ft)**	6					
Shoulder Width Left (ft)**	4					
Roadway Condition Information						
SCR (Surface Condition Rating)	83					
PCR (Pavement Condition Rating)	83					
Distress Index Values						
Alligator Cracking Index	100					
Longitudinal Cracking Index	100					
Tranverse Cracking Index	98					
Patching Index	100					
Rutting Index	86					
Roughness Condition Index (RCI)	NC					

^{**} Shoulder widths are measured from video at 0.50 mile intervals along route tangents. Visibility of actual shoulders in video images may affect accuracy of measured shoulder widths.



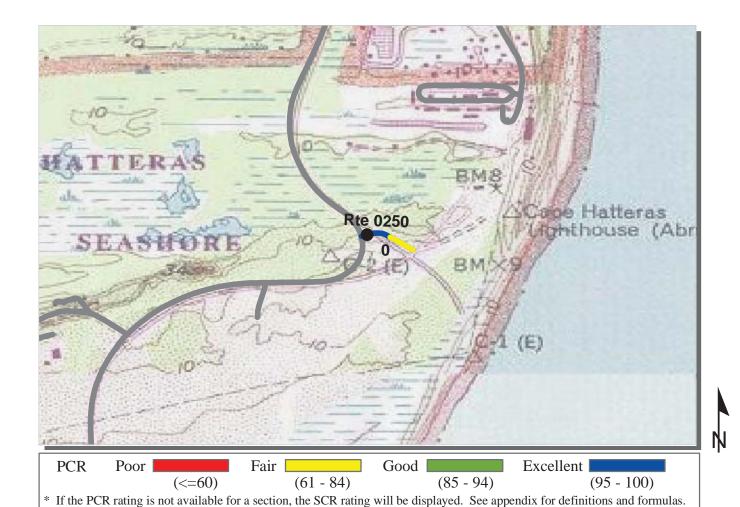
Section Number	0					
Section Length (mi)	0.07	1				
Traffic AADT SADT ADT Date	Traffic data may be found at www.efl.fhwa.dot.gov Click on PROGRAMS / NPS Traffic Data (Note: Not all parks have traffic data)					
Cross Section Information						
Number of Lanes	3					
Paved Width (ft)	42					
Lane Width (ft)	13					
Shoulder Width Right (ft)**	11					
Shoulder Width Left (ft)**	12					
Roadway Condition Information						
SCR (Surface Condition Rating)	97					
PCR (Pavement Condition Rating)	94					
Distress Index Values						
Alligator Cracking Index	100					
Longitudinal Cracking Index	100					
Tranverse Cracking Index	100					
Patching Index	100					
Rutting Index	97					
Roughness Condition Index (RCI)	69					

^{**} Shoulder widths are measured from video at 0.50 mile intervals along route tangents. Visibility of actual shoulders in video images may affect accuracy of measured shoulder widths.



ROUTE: 0241 OI RD OCRACOK	E RESIDENC	CE ROAD	TOT	AL LENGTE	I: 0.24 Miles	
Section Number	0					
Section Length (mi)	0.24					
Traffic AADT SADT ADT Date	Traffic data may be found at www.efl.fhwa.dot.gov Click on PROGRAMS / NPS Traffic Data (Note: Not all parks have traffic data)					
Cross Section Information						
Number of Lanes	2					
Paved Width (ft)	20					
Lane Width (ft)	10					
Shoulder Width Right (ft)**	6					
Shoulder Width Left (ft)**	12					
Roadway Condition Information						
SCR (Surface Condition Rating)	64					
PCR (Pavement Condition Rating)	64					
Distress Index Values						
Alligator Cracking Index	96					
Longitudinal Cracking Index	97					
Tranverse Cracking Index	98					
Patching Index	99					
Rutting Index	74					
Roughness Condition Index (RCI)	86					

^{**} Shoulder widths are measured from video at 0.50 mile intervals along route tangents. Visibility of actual shoulders in video images may affect accuracy of measured shoulder widths.



ROUTE: 0250 HI RD OLD SITE ROAD	TOTAL LENGTH: 0.08 Miles

Section Number	0					
Section Length (mi)	0.08					
Traffic						
AADT		2	www.efl.fhwa.de	ot.gov		
SADT	Click on PROGRAMS / NPS Traffic Data (Note: Not all parks have traffic data)					
ADT Date	(1100011100 41	· paras navo aras	Tre data)			
Cross Section Information						
Number of Lanes	3					
Paved Width (ft)	41					
Lane Width (ft)	11					
Shoulder Width Right (ft)**	7					
Shoulder Width Left (ft)**	6					
Roadway Condition Information						
SCR (Surface Condition Rating)	74					
PCR (Pavement Condition Rating)	75					
Distress Index Values						
Alligator Cracking Index	100					
Longitudinal Cracking Index	98					
Tranverse Cracking Index	95					
Patching Index	100					
Rutting Index	81					
Roughness Condition Index (RCI)	69					

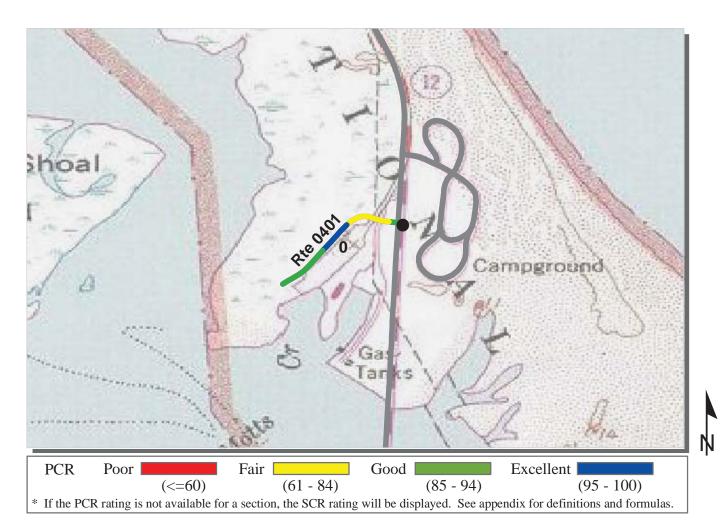
^{**} Shoulder widths are measured from video at 0.50 mile intervals along route tangents. Visibility of actual shoulders in video images may affect accuracy of measured shoulder widths.



ROUTE: 0400 BI RD PARK SERVICE ROAD	TOTAL LENGTH: 0.39 Miles
KOUTE. 0400 DIKDTAKK SEKTICE KOAD	TOTAL LENGTH. 0.39 MILES

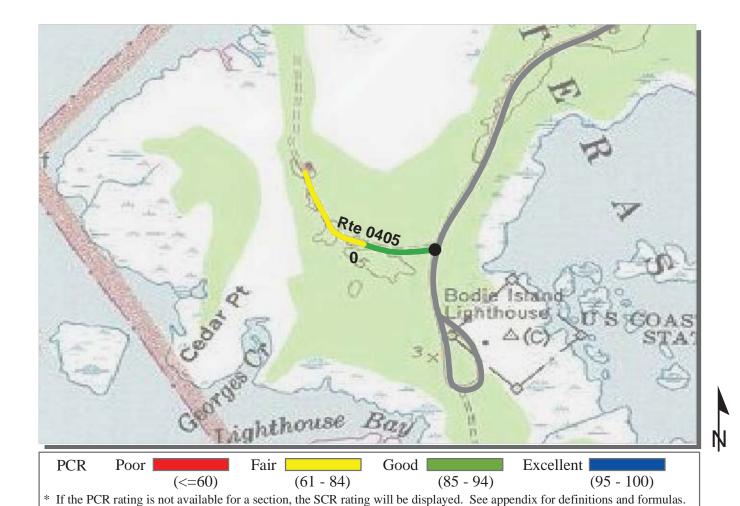
KUUTE: U4UU DI KU PAKK SEKV	ICE KOAD		101	AL LENGIT	1. 0.37 Miles
Section Number	0				
Section Length (mi)	0.39				
Traffic					
AADT		nay be found at v OGRAMS / NPS		ot.gov	
SADT		l parks have traf			
ADT Date	(110te. 110t al	ii parks nave trai	ne data)		
Cross Section Information					
Number of Lanes	2				
Paved Width (ft)	22				
Lane Width (ft)	11				
Shoulder Width Right (ft)**	12				
Shoulder Width Left (ft)**	12				
Roadway Condition Information					
SCR (Surface Condition Rating)	82				
PCR (Pavement Condition Rating)	80				
Distress Index Values					
Alligator Cracking Index	100				
Longitudinal Cracking Index	99				
Tranverse Cracking Index	96				
Patching Index	100				
Rutting Index	88				
Roughness Condition Index (RCI)	71				

^{**} Shoulder widths are measured from video at 0.50 mile intervals along route tangents. Visibility of actual shoulders in video images may affect accuracy of measured shoulder widths.



Section Number	0				
Section Length (mi)	0.25				
Traffic AADT SADT ADT Date	Traffic data may be found at www.efl.fhwa.dot.gov Click on PROGRAMS / NPS Traffic Data (Note: Not all parks have traffic data)				
Cross Section Information					
Number of Lanes	2				
Paved Width (ft)	63				
Lane Width (ft)	34				
Shoulder Width Right (ft)**	12				
Shoulder Width Left (ft)**	12				
Roadway Condition Information					
SCR (Surface Condition Rating)	84				
PCR (Pavement Condition Rating)	85				
Distress Index Values					
Alligator Cracking Index	100				
Longitudinal Cracking Index	100				
Tranverse Cracking Index	100				
Patching Index	100				
Rutting Index	85				
Roughness Condition Index (RCI)	93				

^{**} Shoulder widths are measured from video at 0.50 mile intervals along route tangents. Visibility of actual shoulders in video images may affect accuracy of measured shoulder widths.

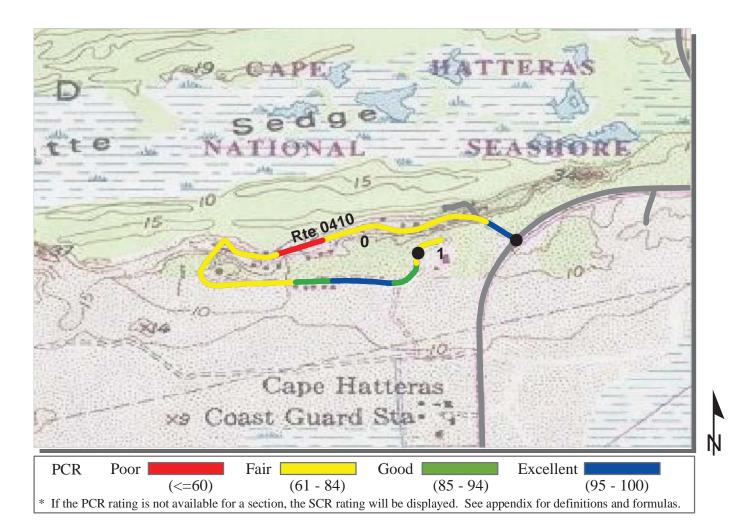


CAHA: CAPE HATTERAS NATIONAL SEASHORE

ROUTE: 0405 BI RD BODIE ISLAND SUB DISTRICT BONE YARD ROAD TOTAL LENGTH: 0.30 Miles

Section Number	0				
Section Length (mi)	0.30				
Traffic AADT SADT ADT Date	Traffic data may be found at www.efl.fhwa.dot.gov Click on PROGRAMS / NPS Traffic Data (Note: Not all parks have traffic data)				
Cross Section Information					
Number of Lanes	1				
Paved Width (ft)	8				
Lane Width (ft)	8				
Shoulder Width Right (ft)**	6				
Shoulder Width Left (ft)**	7				
Roadway Condition Information					
SCR (Surface Condition Rating)	75				
PCR (Pavement Condition Rating)	64				
Distress Index Values					
Alligator Cracking Index	96				
Longitudinal Cracking Index	99				
Tranverse Cracking Index	97				
Patching Index	100				
Rutting Index	83				
Roughness Condition Index (RCI)	44				

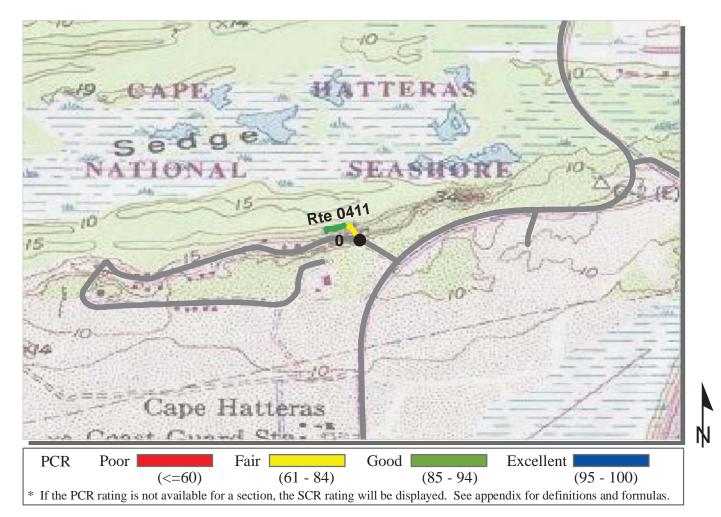
^{**} Shoulder widths are measured from video at 0.50 mile intervals along route tangents. Visibility of actual shoulders in video images may affect accuracy of measured shoulder widths.



DOUTE, 0410 HIDD LOCCEDIEAD LANE	TOTAL I ENCELL 1 06 Miles
ROUTE: 0410 HI RD LOGGERHEAD LANE	TOTAL LENGTH: 1.06 Miles

Section Number	0	1			
Section Length (mi)	1.00	0.06			
Traffic AADT SADT	Traffic data may be found at www.efl.fhwa.dot.gov Click on PROGRAMS / NPS Traffic Data (Note: Not all parks have traffic data)				
ADT Date		_			
Cross Section Information					
Number of Lanes	2	1			
Paved Width (ft)	19	9			
Lane Width (ft)	9	9			
Shoulder Width Right (ft)**	12	9			
Shoulder Width Left (ft)**	12	8			
Roadway Condition Information					
SCR (Surface Condition Rating)	82	78			
PCR (Pavement Condition Rating)	76	78			
Distress Index Values					
Alligator Cracking Index	100	94			
Longitudinal Cracking Index	99	99			
Tranverse Cracking Index	99	99			
Patching Index	100	100			
Rutting Index	85	86			
Roughness Condition Index (RCI)	65	NC			

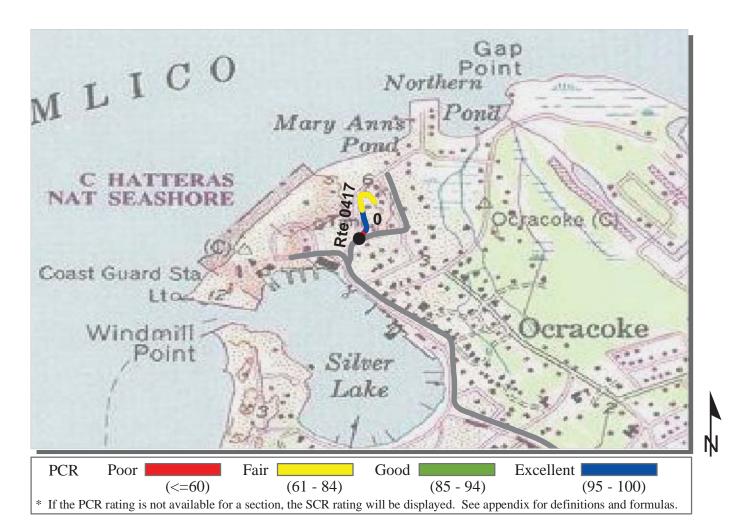
^{**} Shoulder widths are measured from video at 0.50 mile intervals along route tangents. Visibility of actual shoulders in video images may affect accuracy of measured shoulder widths.



ROUTE: 0411 HI RD CABIN ROAD	TOTAL LENGTH: 0.07 Miles

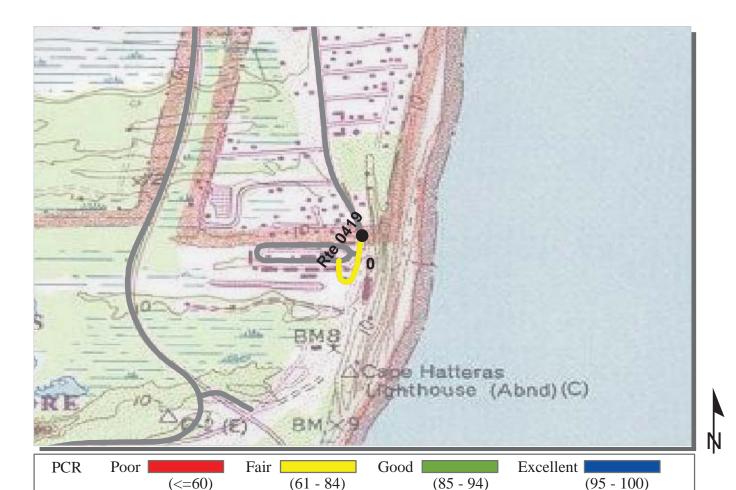
Section Number	0				
Section Length (mi)	0.07				
Traffic AADT SADT ADT Date	Traffic data may be found at www.efl.fhwa.dot.gov Click on PROGRAMS / NPS Traffic Data (Note: Not all parks have traffic data)				
Cross Section Information					
Number of Lanes	2				
Paved Width (ft)	15				
Lane Width (ft)	8				
Shoulder Width Right (ft)**	5				
Shoulder Width Left (ft)**	6				
Roadway Condition Information					
SCR (Surface Condition Rating)	85				
PCR (Pavement Condition Rating)	85				
Distress Index Values					
Alligator Cracking Index	100				
Longitudinal Cracking Index	99				
Tranverse Cracking Index	98				
Patching Index	100				
Rutting Index	88				
Roughness Condition Index (RCI)	NC				

^{**} Shoulder widths are measured from video at 0.50 mile intervals along route tangents. Visibility of actual shoulders in video images may affect accuracy of measured shoulder widths.



ROUTE: 0417 OI RD OCRACOK	AL LENGTE	I: 0.12 Miles			
Section Number	0				
Section Length (mi)	0.12				
Traffic AADT SADT ADT Date	Traffic data may be found at www.efl.fhwa.dot.gov Click on PROGRAMS / NPS Traffic Data (Note: Not all parks have traffic data)				
Cross Section Information					
Number of Lanes	1				
Paved Width (ft)	12				
Lane Width (ft)	12				
Shoulder Width Right (ft)**	5				
Shoulder Width Left (ft)**	9				
Roadway Condition Information					
SCR (Surface Condition Rating)	76				
PCR (Pavement Condition Rating)	76				
Distress Index Values					
Alligator Cracking Index	100				
Longitudinal Cracking Index	99				
Tranverse Cracking Index	100				
Patching Index	99				
Rutting Index	78				
Roughness Condition Index (RCI)	NC				

^{**} Shoulder widths are measured from video at 0.50 mile intervals along route tangents. Visibility of actual shoulders in video images may affect accuracy of measured shoulder widths.

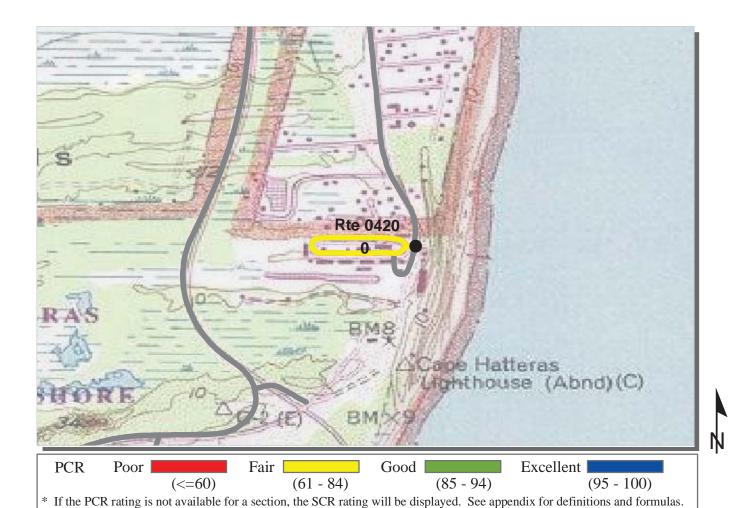


* If the PCR rating is not available for a section, the SCR rating will be displayed. See appendix for definitions and formulas.

SOUTHEAST REGION

ROUTE: 0419 HI RD NEWMAN SCH	OUTE: 0419 HI RD NEWMAN SCHOONER ENTRANCE ROAD TOTAL LENGTH: 0.14 Miles						
Section Number	0						
Section Length (mi)	0.14						
Traffic AADT SADT ADT Date	Traffic data may be found at www.efl.fhwa.dot.gov Click on PROGRAMS / NPS Traffic Data (Note: Not all parks have traffic data)						
Cross Section Information							
Number of Lanes	2						
Paved Width (ft)	18						
Lane Width (ft)	9						
Shoulder Width Right (ft)**	2						
Shoulder Width Left (ft)**	3						
Roadway Condition Information							
SCR (Surface Condition Rating)	82						
PCR (Pavement Condition Rating)	82						
Distress Index Values							
Alligator Cracking Index	100						
Longitudinal Cracking Index	100						
Tranverse Cracking Index	100						
Patching Index	100						
Rutting Index	82						
Roughness Condition Index (RCI)	NC						

^{**} Shoulder widths are measured from video at 0.50 mile intervals along route tangents. Visibility of actual shoulders in video images may affect accuracy of measured shoulder widths.



ROUTE: 0420 HI RD NEWMAN S	OUTE: 0420 HI RD NEWMAN SCHOONER LOOP ROAD TOTAL LENGTH: 0.35 Miles						
Section Number	0						
Section Length (mi)	0.35						
Traffic AADT SADT ADT Date	Traffic data may be found at www.efl.fhwa.dot.gov Click on PROGRAMS / NPS Traffic Data (Note: Not all parks have traffic data)						
Cross Section Information							
Number of Lanes	1						
Paved Width (ft)	33						
Lane Width (ft)	33						
Shoulder Width Right (ft)**	0						
Shoulder Width Left (ft)**	11						
Roadway Condition Information							
SCR (Surface Condition Rating)	79						
PCR (Pavement Condition Rating)	74						
Distress Index Values							
Alligator Cracking Index	100						
Longitudinal Cracking Index	99						
Tranverse Cracking Index	100						
Patching Index	100						
Rutting Index	81						
Roughness Condition Index (RCI)	63						

^{**} Shoulder widths are measured from video at 0.50 mile intervals along route tangents. Visibility of actual shoulders in video images may affect accuracy of measured shoulder widths.

Cape Hatteras National Seashore



Section 6
Manually Rated Paved Route
Condition Rating Sheets (MRR)

CAPE HATTERAS NATIONAL SEASHORE Route 0208

BI RD OREGON INLET MARINA ACCESS AND PARKING

FROM ROUTE 0401 AT MP 0.04 ON LEFT

TO END

Route	Public /									
Number	NonPublic	Date Visited		Date Visited		Date Visited		Area (sq ft)	Lane Miles *	Surface Type
0208	PUBLIC	1/12	2/2007	144,404	2.49	AS				
			Fire							
Culverts	Drop Inlets	Gates	Hydrants	Curb & Gutter	Curb	PCR				
				CONCRETE CURB						
0	6	0	3	AND GUTTER	NO CURB	FAIR/73				

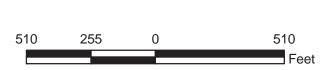
^{*} Lane miles are based on 11' lane widths











CAPE HATTERAS NATIONAL SEASHORE Route 0209

BI RD OREGON INLET SMALL BOAT ACCESS AND PARKING

FROM ROUTE 0401 AT MP 0.05 ON LEFT

TO END

Route	Public /					
Number	NonPublic	Date Visited		Area (sq ft)	Lane Miles *	Surface Type
0209	PUBLIC	1/12/2007		129,345	2.23	AS
			Fire			
Culverts	Drop Inlets	Gates	Hydrants	Curb & Gutter	Curb	PCR
				NO CURB AND		
0	0	0	0	GUTTER	NO CURB	GOOD/90

^{*} Lane miles are based on 11' lane widths











CAPE HATTERAS NATIONAL SEASHORE **Route 0215A**


BI RD SALVO DAY USE ACCESS ROAD A

FROM ROUTE 0215 AT MP 0.09 ON LEFT

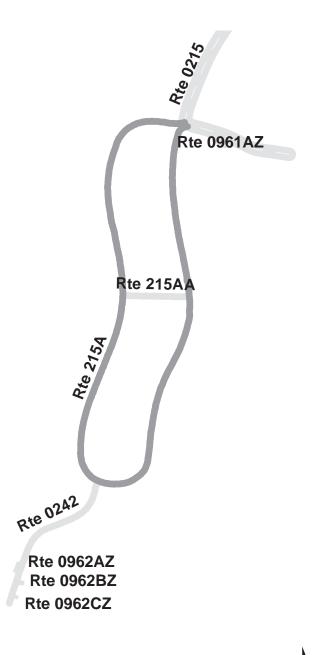
TO ROUTE 0215 AT MP 0.09 ON LEFT

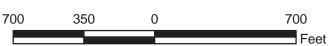
Route	Public /					
Number	NonPublic	Date Visited		Area (sq ft)	Lane Miles *	Surface Type
0215A	PUBLIC	1/13/2007		42,134	0.73	AS
			Fire			
Culverts	Drop Inlets	Gates	Hydrants	Curb & Gutter	Curb	PCR
				NO CURB AND		
0	0	0	0	GUTTER	NO CURB	GOOD/90

^{*} Lane miles are based on 11' lane widths










CAPE HATTERAS NATIONAL SEASHORE Route 0215AA

BI RD SALVO DAY USE ACCESS ROAD CROSSOVER

FROM ROUTE 0215A AT MP 0.2 ON LEFT TO ROUTE 0215A AT MP 0.6 ON LEFT

Route	Public /					
Number	NonPublic	Date Visited		Area (sq ft)	Lane Miles *	Surface Type
0215AA	PUBLIC	1/13/2007		2,772	0.05	AS
			Fire			
Culverts	Drop Inlets	Gates	Hydrants	Curb & Gutter	Curb	PCR
				NO CURB AND		
0	0	0	0	GUTTER	NO CURB	GOOD/90

^{*} Lane miles are based on 11' lane widths



700

350

0

700

BI RD SALVO CAMPGROUND RESIDENCE ROAD

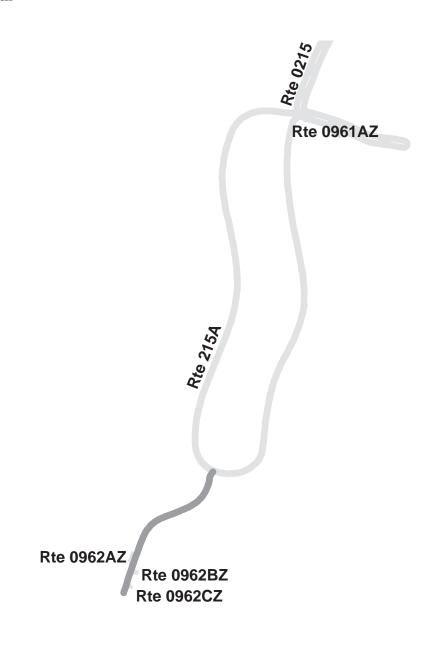
FROM ROUTE 0215A AT MP 0.38 ON RIGHT

TO END

Route	Public /					
Number	NonPublic	Date	Visited	Area (sq ft)	Lane Miles *	Surface Type
0242	NONPUBLIC	1/12/2007		7,762	0.13	AS
			Fire			
Culverts	Drop Inlets	Gates	Hydrants	Curb & Gutter	Curb	PCR
				NO CURB AND		
0	0	0	0	GUTTER	NO CURB	POOR/45

760

^{*} Lane miles are based on 11' lane widths



BI RD BODIE ISLAND RANGER STATION ACCESS

FROM ROUTE 5012H AT MP 0.26 ON LEFT

TO RESIDENCE NO.100

Route	Public /					
Number	NonPublic	Date	Visited	Area (sq ft)	Lane Miles *	Surface Type
0403	NONPUBLIC	1/0/1900		0	0.00	AS
			Fire			
Culverts	Drop Inlets	Gates	Hydrants	Curb & Gutter	Curb	PCR
0	0	0	0	N/A	N/A	NC/-1

^{*} Lane miles are based on 11' lane widths

NO CONDITION ASSESSMENT AT CYCLE 4 VISIT, AREA IS IN PROCESS OF REMOVAL

Rte 0404

BI RD COAST GUARD STATION AT COQUINA BEACH ACCESS

FROM ROUTE 5012H AT MP 0.37 ON LEFT

TO END OF LOOP

Route	Public /					
Number	NonPublic	Date	Visited	Area (sq ft)	Lane Miles *	Surface Type
0404	PUBLIC	1/0/1900		0	0.00	AS
			Fire			
Culverts	Drop Inlets	Gates	Hydrants	Curb & Gutter	Curb	PCR
0	0	0	0	N/A	N/A	NC/-1

^{*} Lane miles are based on 11' lane widths

Rte 0403

NO CONDITION ASSESSMENT AT CYCLE 4 VISIT, AREA IS IN PROCESS OF REMOVAL







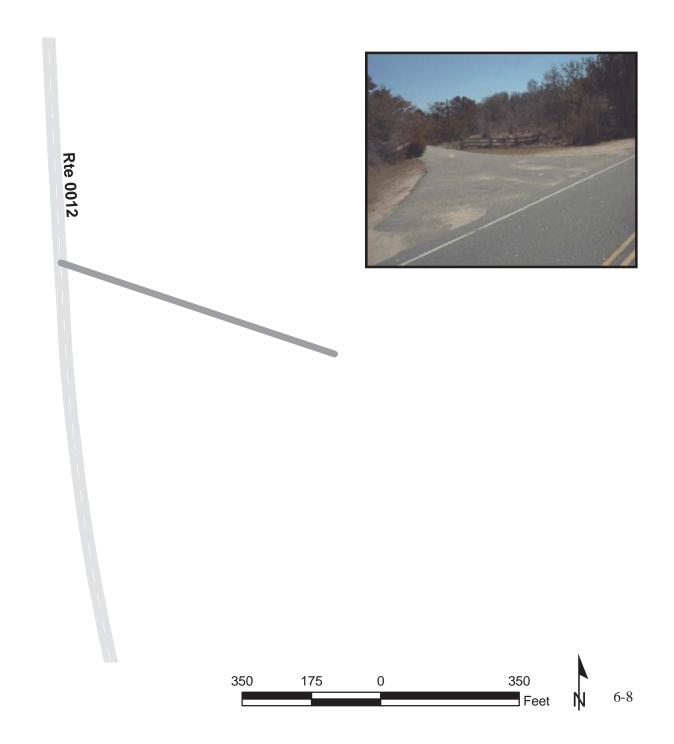
HI RD LORAN STATION ROAD

FROM ROUTE 0012 AT MP 1.91 ON LEFT

TO END AT MARSH

Route	Public /					
Number	NonPublic	Date	Visited	Area (sq ft)	Lane Miles *	Surface Type
0418	NONPUBLIC	1/9/2007		6,653	0.12	AS
			Fire			
Culverts	Drop Inlets	Gates	Hydrants	Curb & Gutter	Curb	PCR
				NO CURB AND		
0	0	0	0	GUTTER	NO CURB	FAIR/73

^{*} Lane miles are based on 11' lane widths



Cape Hatteras National Seashore




Section 7
Parking Area Condition Rating Sheets

BI RD WHALEBONE INFORMATION STATION ACCESS

FROM ROUTE 0010 (BI RD BODIE ISLAND ENTRANCE ROAD) AT MP 0.09 (ON RIGHT) TO ROUTE 0010 (BI RD BODIE ISLAND ENTRANCE ROAD) AT MP 0.18 (ON RIGHT)

Route	Public /					
Number	NonPublic	Date	Visited	Area (sq ft)	Lane Miles *	Surface Type
0901	PUBLIC	1/12/2007		14,094	0.24	AS
			Fire			
Culverts	Drop Inlets	Gates	Hydrants	Curb & Gutter	Curb	PCR
				NO CURB AND		
0	0	0	0	GUTTER	NO CURB	GOOD/90

^{*} Lane miles are based on 11' lane widths



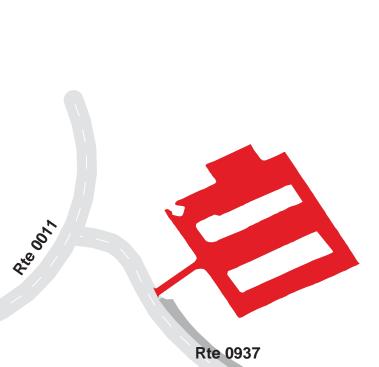
280

BI RD BODIE ISLAND MAINTENANCE AREA

FROM ROUTE 0400 (BI RD PARK SERVICE ROAD) AT MP 0.03 (ON LEFT) TO PARKING

Route	Public /					
Number	NonPublic	Date	Visited	Area (sq ft)	Lane Miles *	Surface Type
0902	NONPUBLIC	1/9/2007		46,419	0.80	AS
			Fire			
Culverts	Drop Inlets	Gates	Hydrants	Curb & Gutter	Curb	PCR
				NO CURB AND	CONCRETE	
1	0	1	2	GUTTER	CURB	POOR/45

^{*} Lane miles are based on 11' lane widths





Rte 0400



Rte 0956AZ

BI RD BODIE ISLAND LIGHTHOUSE PARKING AREAS

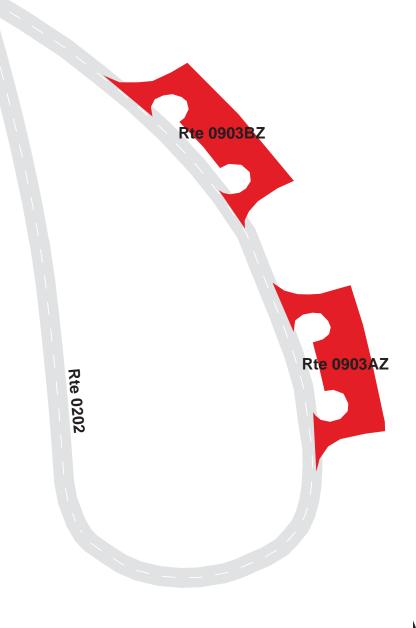
FROM ROUTE 0202 (BI RD BAY DRIVE) AT MP 1.08 (ON RIGHT)

TO ROUTE 0202 (BI RD BAY DRIVE) AT MP 1.17 (ON RIGHT)

Summary Record

Route	Public /					
Number	NonPublic	Date	Visited	Area (sq ft)	Lane Miles *	Surface Type
0903ZZ	PUBLIC	1/9	0/2007	22,269	0.38	AS
			Fire			
Culverts	Drop Inlets	Gates	Hydrants	Curb & Gutter	Curb	PCR
				NO CURB AND	ASPHALT	
1 0	0	0	0	GUTTER	CURB	SUMMARY/45

^{*} Lane miles are based on 11' lane widths




BI RD BODIE ISLAND LIGHTHOUSE PARKING AREA A

FROM ROUTE 0202 (BI RD BAY DRIVE) AT MP 1.08 (ON RIGHT) TO ROUTE 0202 (BI RD BAY DRIVE) AT MP 1.11 (ON RIGHT)

Subcomponent Record

Route	Public /					
Number	NonPublic	Date Visited		Area (sq ft)	Lane Miles *	Surface Type
0903AZ	PUBLIC	1/9	0/2007	11,259	0.19	AS
			Fire			
Culverts	Drop Inlets	Gates	Hydrants	Curb & Gutter	Curb	PCR
				NO CURB AND	ASPHALT	
	ĺ 0	0	0	GUTTER	CURB	POOR/45

^{*} Lane miles are based on 11' lane widths



170

85

BI RD BODIE ISLAND LIGHTHOUSE PARKING AREA B


FROM ROUTE 0202 (BI RD BAY DRIVE) AT MP 1.13 (ON RIGHT)

TO ROUTE 0202 (BI RD BAY DRIVE) AT MP 1.17 (ON RIGHT)

Subcomponent Record

Route	Public /					
Number	NonPublic	Date	Visited	Area (sq ft)	Lane Miles *	Surface Type
0903BZ	PUBLIC	1/9/2007		11,010	0.19	AS
			Fire			
Culverts	Drop Inlets	Gates	Hydrants	Curb & Gutter	Curb	PCR
				NO CURB AND	ASPHALT	
0	0	0	0	GUTTER	CURB	POOR/45

^{*} Lane miles are based on 11' lane widths




BI RD OREGON INLET BRIDGE PARKING ACCESS

FROM ROUTE 5012H (HI RD STATE ROUTE 12) AT MP 6.01 (ON LEFT) TO ROUTE 5012H (HI RD STATE ROUTE 12) AT MP 6.03 (ON LEFT)

Route	Public /					
Number	NonPublic	Date	Visited	Area (sq ft)	Lane Miles *	Surface Type
0906	PUBLIC	1/1:	2/2007	48,538	0.84	AS
			Fire			
Culverts	Drop Inlets	Gates	Hydrants	Curb & Gutter	Curb	PCR
				NO CURB AND	CONCRETE	
0	0	0	0	GUTTER	CURB	FAIR/73

^{*} Lane miles are based on 11' lane widths






BI RD PEA ISLAND OBSERVATION TURNOUT NO 2 FROM ROUTE 5012H (HI RD STATE ROUTE 12) AT MP 9.7 (ON LEFT) TO ROUTE 5012H (HI RD STATE ROUTE 12) AT MP 9.74 (ON LEFT)

Route	Public /					
Number	NonPublic	Date Visited		Area (sq ft)	Lane Miles *	Surface Type
0908	PUBLIC	1/12/2007		13,060	0.23	OC
			Fire			
Culverts	Drop Inlets	Gates	Hydrants	Curb & Gutter	Curb	PCR
				NO CURB AND		
0	0	0	0	GUTTER	NO CURB	FAIR/73

^{*} Lane miles are based on 11' lane widths




BI RD RAMP 23 PARKING

FROM ROUTE 5012H (HI RD STATE ROUTE 12) AT MP 23.04 (ON LEFT) TO ROUTE 5012H (HI RD STATE ROUTE 12) AT MP 23.09 (ON LEFT)

Route	Public /					
Number	NonPublic	Date	Visited	Area (sq ft)	Lane Miles *	Surface Type
0909	PUBLIC	1/12/2007		10,006	0.17	AS
			Fire			
Culverts	Drop Inlets	Gates	Hydrants	Curb & Gutter	Curb	PCR
				NO CURB AND		
0	0	0	0	GUTTER	NO CURB	POOR/45

^{*} Lane miles are based on 11' lane widths



130

65

130

7-8

HI RD RAMP 27 PARKING

FROM ROUTE 5012H (HI RD STATE ROUTE 12) AT MP 27.40 (ON LEFT) TO ROUTE 5012H (HI RD STATE ROUTE 12) AT MP 27.44 (ON LEFT)

Route	Public /					
Number	NonPublic	Date Visited		Area (sq ft)	Lane Miles *	Surface Type
0910	PUBLIC	1/1:	2/2007	14,956	0.26	AS
			Fire			
Culverts	Drop Inlets	Gates	Hydrants	Curb & Gutter	Curb	PCR
				NO CURB AND		
0	0	0	0	GUTTER	NO CURB	GOOD/90

^{*} Lane miles are based on 11' lane widths







HI RD RAMP 30 PARKING

FROM ROUTE 5012H (HI RD STATE ROUTE 12) AT MP 29.54 (ON LEFT) TO ROUTE 5012H (HI RD STATE ROUTE 12) AT MP 29.59 (ON LEFT)

Route	Public /					
Number	NonPublic	Date Visited		Area (sq ft)	Lane Miles *	Surface Type
0911	PUBLIC	1/1:	2/2007	13,929	0.24	AS
			Fire			
Culverts	Drop Inlets	Gates	Hydrants	Curb & Gutter	Curb	PCR
				NO CURB AND		
0	0	0	0	GUTTER	NO CURB	GOOD/90

^{*} Lane miles are based on 11' lane widths







200

100

HI RD RAMP 34 PARKING

FROM ROUTE 5012H (HI RD STATE ROUTE 12) AT MP 33.8 (ON LEFT) TO ROUTE 5012H (HI RD STATE ROUTE 12) AT MP 33.84 (ON LEFT)

Route	Public /					
Number	NonPublic	Date Visited		Area (sq ft)	Lane Miles *	Surface Type
0912	PUBLIC	1/12/2007		13,858	0.24	AS
			Fire			
Culverts	Drop Inlets	Gates	Hydrants	Curb & Gutter	Curb	PCR
				NO CURB AND		
0	0	0	0	GUTTER	NO CURB	GOOD/90

^{*} Lane miles are based on 11' lane widths



7-11

HI RD RAMP 38 PARKING

FROM ROUTE 5012H (HI RD STATE ROUTE 12) AT MP 37.84 (ON LEFT) TO ROUTE 5012H (HI RD STATE ROUTE 12) AT MP 37.88 (ON LEFT)

Route	Public /					
Number	NonPublic	Date	Visited	Area (sq ft)	Lane Miles *	Surface Type
0913	PUBLIC	1/12	2/2007	13,371	0.23	AS
			Fire			
Culverts	Drop Inlets	Gates	Hydrants	Curb & Gutter	Curb	PCR
				NO CURB AND		
0	0	0	0	GUTTER	NO CURB	FAIR/73

^{*} Lane miles are based on 11' lane widths







HI RD HAULOVER DAY USE AREA PARKING

FROM ROUTE 5012H (HI RD STATE ROUTE 12) AT MP 39.39 (ON RIGHT) TO PARKING

Route	Public /					
Number	NonPublic	Date Visited		Area (sq ft)	Lane Miles *	Surface Type
0914	PUBLIC	1/12/2007		48,529	0.84	AS
			Fire			
Culverts	Drop Inlets	Gates	Hydrants	Curb & Gutter	Curb	PCR
				NO CURB AND		
0	0	0	0	GUTTER	NO CURB	GOOD/90

^{*} Lane miles are based on 11' lane widths



HI RD OLD LIGHTHOUSE PARKING

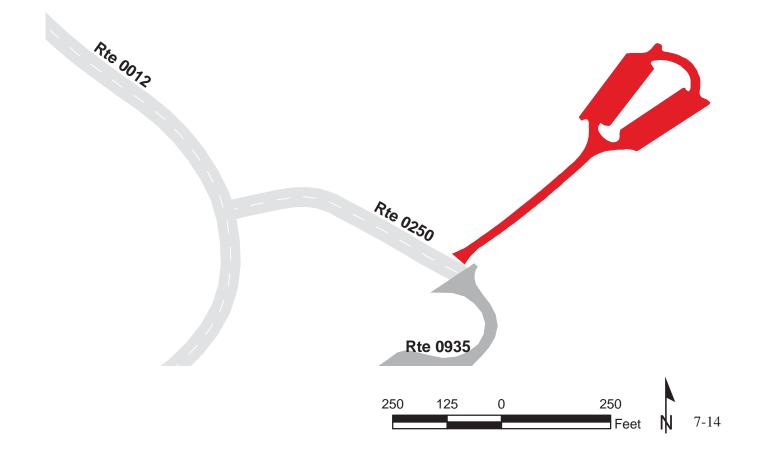
FROM ROUTE 0250 (HI RD OLD SITE ROAD) AT MP 0.08 (ON LEFT) TO PARKING

Route	Public /					
Number	NonPublic	Date Visited		Area (sq ft)	Lane Miles *	Surface Type
0916	PUBLIC	1/1:	2/2007	33,587	0.58	AS
			Fire			
Culverts	Drop Inlets	Gates	Hydrants	Curb & Gutter	Curb	PCR
				CONCRETE CURB		
0	0	0	0	AND GUTTER	NO CURB	POOR/45

^{*} Lane miles are based on 11' lane widths







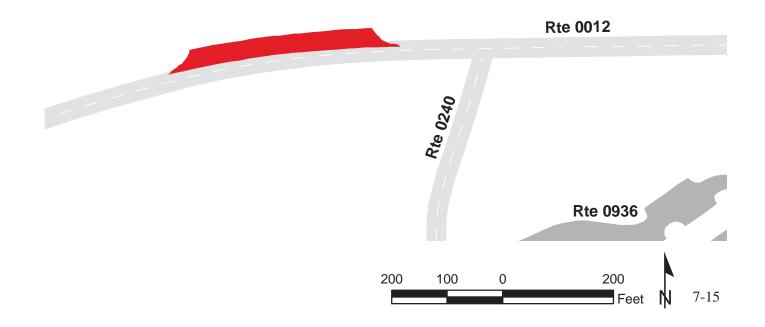
HI RD BUXTON WOODS TRAILHEAD PARKING ADJACENT TO ROUTE 0012 (HI RD LIGHTHOUSE ROAD) AT MP 1.07 (ON RIGHT) TO PARKING

Route	Public /					
Number	NonPublic	Date Visited		Area (sq ft)	Lane Miles *	Surface Type
0917	PUBLIC	1/12/2007		10,290	0.18	AS
			Fire			
Culverts	Drop Inlets	Gates	Hydrants	Curb & Gutter	Curb	PCR
				NO CURB AND		
0	0	0	0	GUTTER	NO CURB	GOOD/90

^{*} Lane miles are based on 11' lane widths







HI RD BUXTON MAINTENANCE ACCESS

FROM ROUTE 0410 (HI RD LOGGERHEAD LANE) AT MP 0.14 (ON LEFT) TO ROUTE 0410 (HI RD LOGGERHEAD LANE) AT MP 1.06 (SIDE N/A)

Route	Public /					
Number	NonPublic	Date Visited		Area (sq ft)	Lane Miles *	Surface Type
0918	NONPUBLIC	1/12/2007		28,860	0.50	AS
			Fire			
Culverts	Drop Inlets	Gates	Hydrants	Curb & Gutter	Curb	PCR
				NO CURB AND	ASPHALT	
0	0	2	1	GUTTER	CURB	FAIR/73

^{*} Lane miles are based on 11' lane widths



HI RD BUXTON WOODS DUMP STATION

FROM ROUTE 0012 (HI RD LIGHTHOUSE ROAD) AT MP 1.47 (ON LEFT) TO ROUTE 0012 (HI RD LIGHTHOUSE ROAD) AT MP 1.52 (ON LEFT)

Route	Public /					
Number	NonPublic	Date Visited		Area (sq ft)	Lane Miles *	Surface Type
0919	NONPUBLIC	1/12/2007		7,664	0.13	AS
			Fire			
Culverts	Drop Inlets	Gates	Hydrants	Curb & Gutter	Curb	PCR
				NO CURB AND		
0	0	0	0	GUTTER	NO CURB	POOR/45

^{*} Lane miles are based on 11' lane widths








HI RD CAPE HATTERAS RANGER STATION PARKING FROM ROUTE 0012 (HI RD LIGHTHOUSE ROAD) AT MP 1.64 (ON RIGHT) TO PARKING

Route	Public /					
Number	NonPublic	Date Visited		Area (sq ft)	Lane Miles *	Surface Type
0920	PUBLIC	1/1:	2/2007	29,814	0.51	AS
			Fire			
Culverts	Drop Inlets	Gates	Hydrants	Curb & Gutter	Curb	PCR
				NO CURB AND		
0	0	0	1	GUTTER	NO CURB	POOR/45

^{*} Lane miles are based on 11' lane widths



HI RD RAMP 43 PARKING


FROM ROUTE 0012 (HI RD LIGHTHOUSE ROAD) AT MP 2.56 (SIDE N/A) TO PARKING

Route	Public /					
Number	NonPublic	Date Visited		Area (sq ft)	Lane Miles *	Surface Type
0921	PUBLIC	1/1	1/2007	18,386	0.32	AS
			Fire			
Culverts	Drop Inlets	Gates	Hydrants	Curb & Gutter	Curb	PCR
				NO CURB AND	CONCRETE	
0	0	0	0	GUTTER	CURB	POOR/45

^{*} Lane miles are based on 11' lane widths







130


Rte 0012

HI RD RAMP 45 PARKING

FROM ROUTE 0225 (HI RD CAPE POINT CAMPGROUND PERIMETER LOOP ROAD) AT MP 0.87 (ON RIGHT) TO END OF LOOP

Route	Public /					
Number	NonPublic	Date Visited		Area (sq ft)	Lane Miles *	Surface Type
0922	PUBLIC	1/1	2/2007	22,509	0.39	AS
			Fire			
Culverts	Drop Inlets	Gates	Hydrants	Curb & Gutter	Curb	PCR
				NO CURB AND	ASPHALT AND	
0	0	0	0	GUTTER	CONCRETE	FAIR/73

^{*} Lane miles are based on 11' lane widths





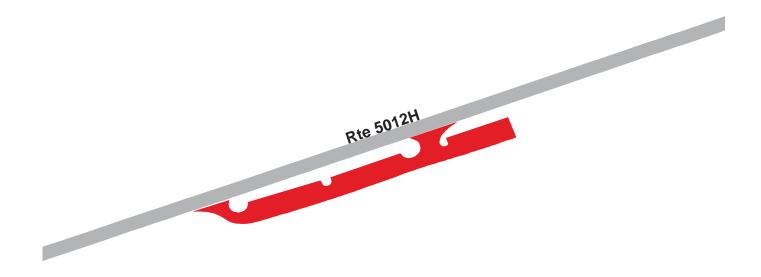


HI RD FRISCO DAY USE AREA PARKING

FROM ROUTE 5012H AT MP 49.88 ON LEFT TO ROUTE 5012H AT MP 49.98 ON LEFT

Route	Public /					
Number	NonPublic	Date	Visited	Area (sq ft)	Lane Miles *	Surface Type
0923	PUBLIC	1/1	0/2007	35,283	0.61	AS
			Fire			
Culverts	Drop Inlets	Gates	Hydrants	Curb & Gutter	Curb	PCR
				NO CURB AND		
0	0	0	0	GUTTER	NO CURB	FAIR/73

^{*} Lane miles are based on 11' lane widths







HI RD SANDY BAY SOUNDSIDE PARKING

FROM ROUTE 5012H AT MP 50.64 ON RIGHT TO ROUTE 5012H AT MP 50.73 ON RIGHT

Route	Public /					
Number	NonPublic	Date	Visited	Area (sq ft)	Lane Miles *	Surface Type
0924	PUBLIC	1/1	0/2007	21,511	0.37	AS
			Fire			
Culverts	Drop Inlets	Gates	Hydrants	Curb & Gutter	Curb	PCR
				NO CURB AND		
0	0	0	0	GUTTER	NO CURB	EXCELLENT/97

280

^{*} Lane miles are based on 11' lane widths




Rte 5012H



OI RD PARKING ACCESS AT HATTERAS INLET FERRY (OCRACOKE) FROM ROUTE 50120 AT MP 2.34 ON OCRACOKE ISLAND

Route	Public /					
Number	NonPublic	Date	Visited	Area (sq ft)	Lane Miles *	Surface Type
0926	PUBLIC	1/1	0/2007	15,481	0.27	AS
			Fire			
Culverts	Drop Inlets	Gates	Hydrants	Curb & Gutter	Curb	PCR
				NO CURB AND		
0	0	0	0	GUTTER	NO CURB	POOR/45

^{*} Lane miles are based on 11' lane widths



200

OI RD RAMP 59 PARKING FROM ROUTE 5012O ON OCRACOKE ISLAND

Route	Public /					
Number	NonPublic	Date	Visited	Area (sq ft)	Lane Miles *	Surface Type
0927	PUBLIC	1/1	0/2007	12,089	0.21	AS
			Fire			
Culverts	Drop Inlets	Gates	Hydrants	Curb & Gutter	Curb	PCR
				NO CURB AND		
0	0	0	0	GUTTER	NO CURB	FAIR/73

^{*} Lane miles are based on 11' lane widths

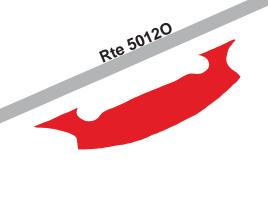


OI RD TURNOUT AT MP 64 FROM ROUTE 5012O ON OCRACOKE ISLAND

Route	Public /					
Number	NonPublic	Date	Visited	Area (sq ft)	Lane Miles *	Surface Type
0928	PUBLIC	1/1	0/2007	17,169	0.30	AS
			Fire			
Culverts	Drop Inlets	Gates	Hydrants	Curb & Gutter	Curb	PCR
				NO CURB AND		
0	0	0	0	GUTTER	NO CURB	FAIR/73

^{*} Lane miles are based on 11' lane widths





OI RD PONY PEN ACCESS PARKING AREAS FROM ROUTE 50120 ON RIGHT AND LEFT SIDES

Summary Record

Route	Public /					
Number	NonPublic	Date	Visited	Area (sq ft)	Lane Miles *	Surface Type
0929ZZ	PUBLIC	1/1	0/2007	17,316	0.30	AS
			Fire			
Culverts	Drop Inlets	Gates	Hydrants	Curb & Gutter	Curb	PCR
				NO CURB AND		
0	0	0	0	GUTTER	NO CURB	SUMMARY/90

^{*} Lane miles are based on 11' lane widths



OI RD PONY PEN ACCESS PARKING A


FROM ROUTE 5012O AT MP 64.58 ON RIGHT

TO ROUTE 5012O AT MP 64.61 ON RIGHT

Subcomponent Record

Route	Public /					
Number	NonPublic	Date	Visited	Area (sq ft)	Lane Miles *	Surface Type
0929AZ	PUBLIC	1/1	0/2007	10,817	0.19	AS
			Fire			
Culverts	Drop Inlets	Gates	Hydrants	Curb & Gutter	Curb	PCR
				NO CURB AND		
0	0	0	0	GUTTER	NO CURB	GOOD/90

^{*} Lane miles are based on 11' lane widths



OI RD PONY PEN ACCESS PARKING B

FROM ROUTE 5012O AT MP 64.58 ON LEFT

TO ROUTE 5012O AT MP 64.60 ON LEFT

Subcomponent Record

Route	Public /					
Number	NonPublic	Date	Visited	Area (sq ft)	Lane Miles *	Surface Type
0929BZ	PUBLIC	1/1	0/2007	6,499	0.11	AS
			Fire			
Culverts	Drop Inlets	Gates	Hydrants	Curb & Gutter	Curb	PCR
				NO CURB AND		
0	l 0	Λ	0	GUTTER	NO CURB	GOOD/90

^{*} Lane miles are based on 11' lane widths




OI RD TRAILER DUMP STATION ROAD/ HAMMOCK HILL

FROM ROUTE 5012O AT MP 67.99 ON RIGHT TO ROUTE 5012O AT MP 68.03 ON RIGHT

Route	Public /					
Number	NonPublic	Date	Visited	Area (sq ft)	Lane Miles *	Surface Type
0930	PUBLIC	1/1	0/2007	18,986	0.33	AS
			Fire			
Culverts	Drop Inlets	Gates	Hydrants	Curb & Gutter	Curb	PCR
				NO CURB AND		
0	0	0	0	GUTTER	NO CURB	FAIR/73

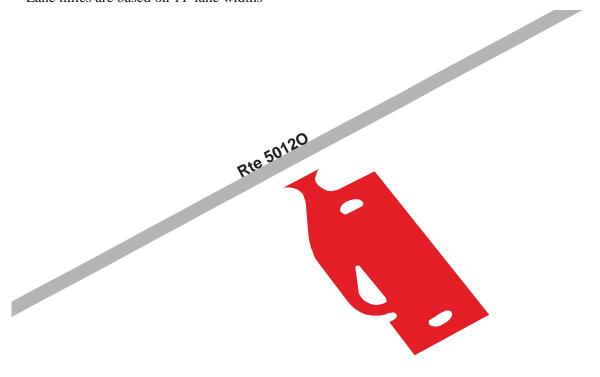
^{*} Lane miles are based on 11' lane widths



OI RD OCRACOKE DAY USE PARKING AREA ACCESS FROM ROUTE 50120 ON OCRACOKE ISLAND

Route	Public /					
Number	NonPublic	Date	Visited	Area (sq ft)	Lane Miles *	Surface Type
0931	PUBLIC	1/1	0/2007	49,378	0.85	AS
			Fire			
Culverts	Drop Inlets	Gates	Hydrants	Curb & Gutter	Curb	PCR
				NO CURB AND		
1	0	0	0	GUTTER	NO CURB	FAIR/73

^{*} Lane miles are based on 11' lane widths







OI RD OCRACOKE MAINTENANCE PARKING ADJACENT TO ROUTE 0241 AT MP 0.08 ON LEFT

Route	Public /					
Number	NonPublic	Date Visited		Area (sq ft)	Lane Miles *	Surface Type
0932	NONPUBLIC	1/1	0/2007	27,347	0.47	AS
			Fire			
Culverts	Drop Inlets	Gates	Hydrants	Curb & Gutter	Curb	PCR
				NO CURB AND		
0	0	4	0	GUTTER	NO CURB	GOOD/90

^{*} Lane miles are based on 11' lane widths



7-31

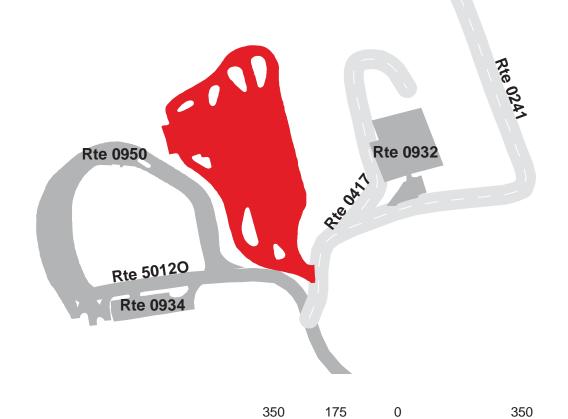
OI RD OCRACOKE BOAT RAMP ACCESS AND PARKING ADJACENT TO ROUTE 0241 AT MP 0.02 ON LEFT

Route	Public /					
Number	NonPublic	Date Visited		Area (sq ft)	Lane Miles *	Surface Type
0933	PUBLIC	1/10/2007		117,726	2.03	AS
			Fire			
Culverts	Drop Inlets	Gates	Hydrants	Curb & Gutter	Curb	PCR
				NO CURB AND		
0	0	0	0	GUTTER	NO CURB	FAIR/73

^{*} Lane miles are based on 11' lane widths



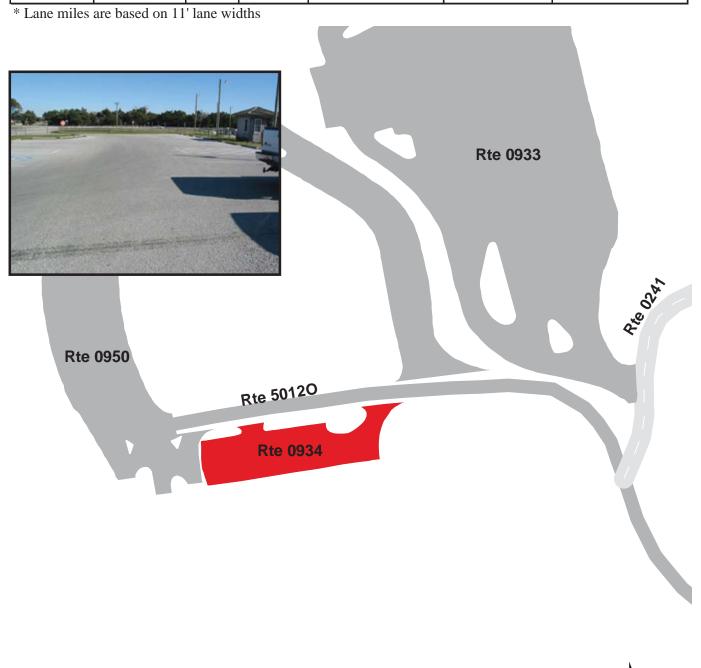




OI RD OCRACOKE VISITOR CENTER PARKING ACCESS

FROM ROUTE 5012O AT MP 72.24 ON LEFT TO ROUTE 5012O AT MP 72.27 ON LEFT


Route	Public /					
Number	NonPublic	Date Visited		Area (sq ft)	Lane Miles *	Surface Type
0934	PUBLIC	1/1	0/2007	11,592	0.20	AS
			Fire			
Culverts	Drop Inlets	Gates	Hydrants	Curb & Gutter	Curb	PCR
				NO CURB AND		
0	0	0	0	GUTTER	NO CURB	FAIR/73



HI RD OLD LIGHTHOUSE SITE OVERFLOW PARKING AT END OF ROUTE 0250

Route	Public /					
Number	NonPublic	Date Visited		Area (sq ft)	Lane Miles *	Surface Type
0935	PUBLIC	1/12/2007		73,782	1.27	AS
			Fire			
Culverts	Drop Inlets	Gates	Hydrants	Curb & Gutter	Curb	PCR
				NO CURB AND		
0	0	0	0	GUTTER	NO CURB	POOR/45

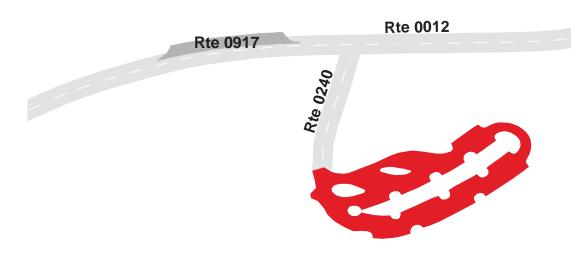
^{*} Lane miles are based on 11' lane widths



HI RD CAPE HATTERAS LIGHTHOUSE PARKING AT END OF ROUTE 0240

Route	Public /					
Number	NonPublic	Date Visited		Area (sq ft)	Lane Miles *	Surface Type
0936	PUBLIC	1/12	2/2007	71,464	1.23	AS
			Fire			
Culverts	Drop Inlets	Gates	Hydrants	Curb & Gutter	Curb	PCR
				CONCRETE CURB		
0	0	0	1	AND GUTTER	NO CURB	GOOD/90

^{*} Lane miles are based on 11' lane widths



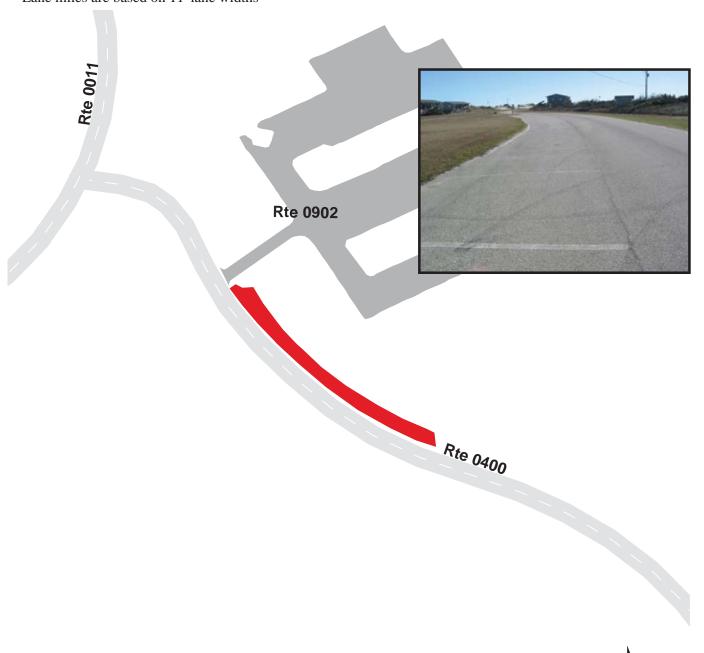




BI RD MAINTENANCE OVERFLOW PARKING ADJACENT TO ROUTE 0400 AT MP 0.07 ON LEFT

Route	Public /					
Number	NonPublic	Date Visited		Area (sq ft)	Lane Miles *	Surface Type
0937	NONPUBLIC	1/9/2007		4,211	0.07	AS
			Fire			
Culverts	Drop Inlets	Gates	Hydrants	Curb & Gutter	Curb	PCR
				NO CURB AND		
0	0	0	0	GUTTER	NO CURB	GOOD/90

^{*} Lane miles are based on 11' lane widths




160

80

BI RD NEW INLET BOAT RAMP PARKING ADJACENT TO ROUTE 5012H AT MP 12.96 ON RIGHT

Route	Public /					
Number	NonPublic	Date Visited		Area (sq ft)	Lane Miles *	Surface Type
0938	PUBLIC	1/9	0/2007	13,710	0.24	AS
			Fire			
Culverts	Drop Inlets	Gates	Hydrants	Curb & Gutter	Curb	PCR
				NO CURB AND		
0	0	0	0	GUTTER	NO CURB	GOOD/90



HI RD FISH CLEANING STATION PARKING ADJACENT TO ROUTE 0012 AT MP 2.40 ON LEFT

Route	Public /					
Number	NonPublic	Date Visited		Area (sq ft)	Lane Miles *	Surface Type
0939	PUBLIC	1/12/2007		5,769	0.10	AS
			Fire			
Culverts	Drop Inlets	Gates	Hydrants	Curb & Gutter	Curb	PCR
				NO CURB AND		
0	0	0	0	GUTTER	NO CURB	GOOD/90

^{*} Lane miles are based on 11' lane widths



Rte 0012

HI RD FRISCO AIRSTRIP REFUELING PARKING ADJACENT TO ROUTE 0014 AT MP 0.39 ON

Route	Public /					
Number	NonPublic	Date Visited		Area (sq ft)	Lane Miles *	Surface Type
0940	PUBLIC	1/1	0/2007	8,817	0.15	AS
			Fire			
Culverts	Drop Inlets	Gates	Hydrants	Curb & Gutter	Curb	PCR
				NO CURB AND	CONCRETE	
0	0	0	0	GUTTER	CURB	FAIR/73


^{*} Lane miles are based on 11' lane widths



HI RD FRISCO CAMPGROUND PARKING A ADJACENT TO ROUTE 0227 AT MP 0.18 ON RIGHT

Route	Public /					
Number	NonPublic	Date Visited		Area (sq ft)	Lane Miles *	Surface Type
0941	PUBLIC	1/11/2007		1,998	0.03	AS
			Fire			
Culverts	Drop Inlets	Gates	Hydrants	Curb & Gutter	Curb	PCR
				NO CURB AND		
0	0	0	0	GUTTER	NO CURB	GOOD/90

^{*} Lane miles are based on 11' lane widths






HI RD FRISCO CAMPGROUND PARKING B ADJACENT TO ROUTE 0227 AT MP 0.41 ON RIGHT

Route	Public /					
Number	NonPublic	Date Visited		Area (sq ft)	Lane Miles *	Surface Type
0942	PUBLIC	1/11/2007		1,791	0.03	AS
			Fire			
Culverts	Drop Inlets	Gates	Hydrants	Curb & Gutter	Curb	PCR
				NO CURB AND		
0	0	0	0	GUTTER	NO CURB	GOOD/90

^{*} Lane miles are based on 11' lane widths



HI RD RAMP 55 PARKING

FROM ROUTE 5012H AT MP 54.17 ON LEFT TO ROUTE 5012H AT MP 54.22 ON LEFT

Route	Public /					
Number	NonPublic	Date	Visited	Area (sq ft)	Lane Miles *	Surface Type
0943	PUBLIC	1/1	0/2007	15,171	0.26	AS
			Fire			
Culverts	Drop Inlets	Gates	Hydrants	Curb & Gutter	Curb	PCR
				NO CURB AND		
0	0	0	0	GUTTER	NO CURB	FAIR/73

^{*} Lane miles are based on 11' lane widths

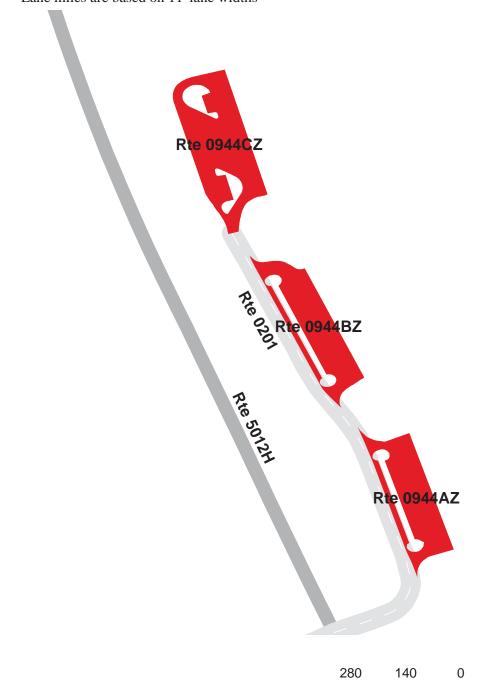


BI RD COQUINA BEACH PARKING AREAS ADJACENT TO ROUTE 0201 ON RIGHT SIDE AND END

Summary Record

Route	Public /					
Number	NonPublic	Date Visited		Area (sq ft)	Lane Miles *	Surface Type
0944ZZ	PUBLIC	1/1:	2/2007	90,584	1.56	AS
			Fire			
Culverts	Drop Inlets	Gates	Hydrants	Curb & Gutter	Curb	PCR
				NO CURB AND		
0	0	0	0	GUTTER	NO CURB	SUMMARY/90

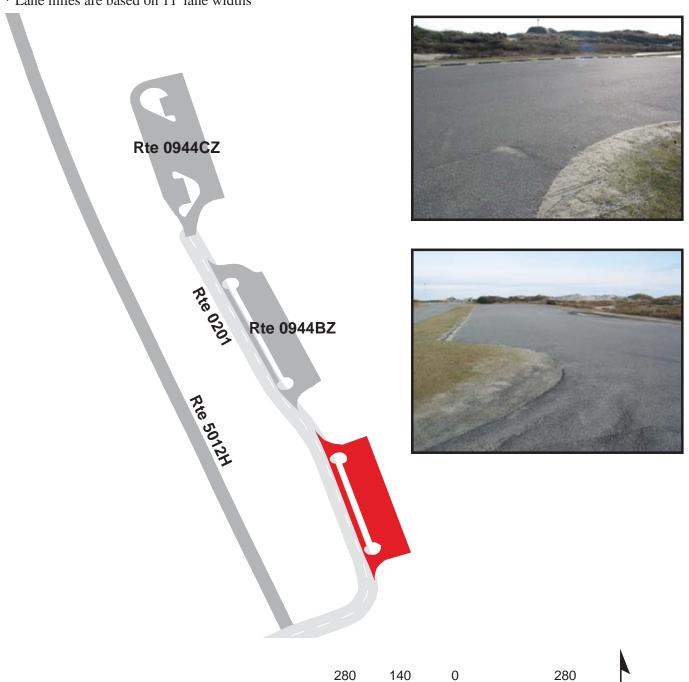
^{*} Lane miles are based on 11' lane widths



BI RD COQUINA BEACH PARKING A ADJACENT TO ROUTE 0201 AT MP 0.08 ON RIGHT

Route	Public /					
Number	NonPublic	Date Visited		Area (sq ft)	Lane Miles *	Surface Type
0944AZ	PUBLIC	1/12/2007		25,494	0.44	AS
			Fire			
Culverts	Drop Inlets	Gates	Hydrants	Curb & Gutter	Curb	PCR
				NO CURB AND		
0	0	0	0	GUTTER	NO CURB	GOOD/90

^{*} Lane miles are based on 11' lane widths



BI RD COQUINA BEACH PARKING B ADJACENT TO ROUTE 0201 AT MP 0.17 ON RIGHT

Route	Public /					
Number	NonPublic	Date	Visited	Area (sq ft)	Lane Miles *	Surface Type
0944BZ	PUBLIC	1/12/2007		27,273	0.47	AS
			Fire			
Culverts	Drop Inlets	Gates	Hydrants	Curb & Gutter	Curb	PCR
				NO CURB AND		
0	0	0	0	GUTTER	NO CURB	GOOD/90


^{*} Lane miles are based on 11' lane widths



BI RD COQUINA BEACH PARKING C AT END OF ROUTE 0201

Route	Public /					
Number	NonPublic	Date	Visited	Area (sq ft)	Lane Miles *	Surface Type
0944CZ	PUBLIC	1/12/2007		37,817	0.65	AS
			Fire			
Culverts	Drop Inlets	Gates	Hydrants	Curb & Gutter	Curb	PCR
				NO CURB AND		
0	0	0	0	GUTTER	NO CURB	GOOD/90

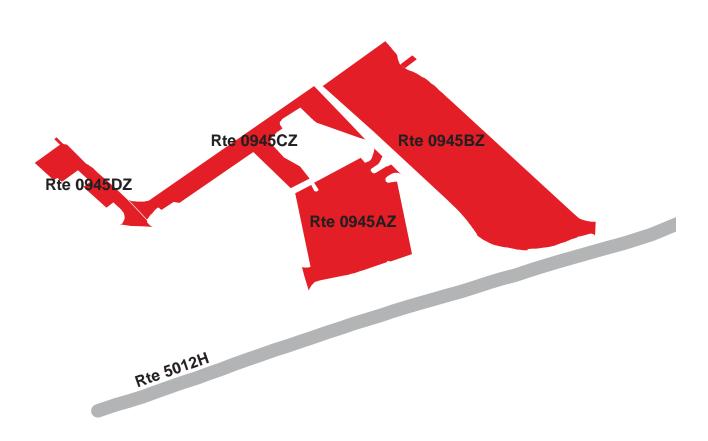
^{*} Lane miles are based on 11' lane widths



HI RD HATTERAS TO OCRACOKE ISLAND FERRY AND DOCK PARKING AREAS ADJACENT TO ROUTE 5012H

Route	Public /					
Number	NonPublic	Date	Visited	Area (sq ft)	Lane Miles *	Surface Type
0945ZZ	PUBLIC	1/12/2007		157,973	2.72	AS
			Fire			
Culverts	Drop Inlets	Gates	Hydrants	Curb & Gutter	Curb	PCR
				NO CURB AND		
0	3	1	5	GUTTER	NO CURB	SUMMARY/90

^{*} Lane miles are based on 11' lane widths



HI RD HATTERAS TO OCRACOKE ISLAND FERRY AND DOCK PARKING A FROM ROUTE 0954BZ

TO PARKING

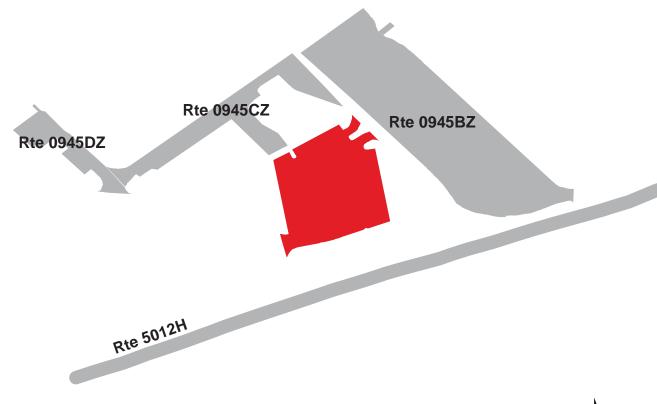
Summary Record

Route	Public /					
Number	NonPublic	Date	Visited	Area (sq ft)	Lane Miles *	Surface Type
0945AZ	PUBLIC	1/12/2007		41,685	0.72	AS
			Fire			
Culverts	Drop Inlets	Gates	Hydrants	Curb & Gutter	Curb	PCR
				NO CURB AND		
0	2	0	2	GUTTER	NO CURB	GOOD/90

^{*} Lane miles are based on 11' lane widths



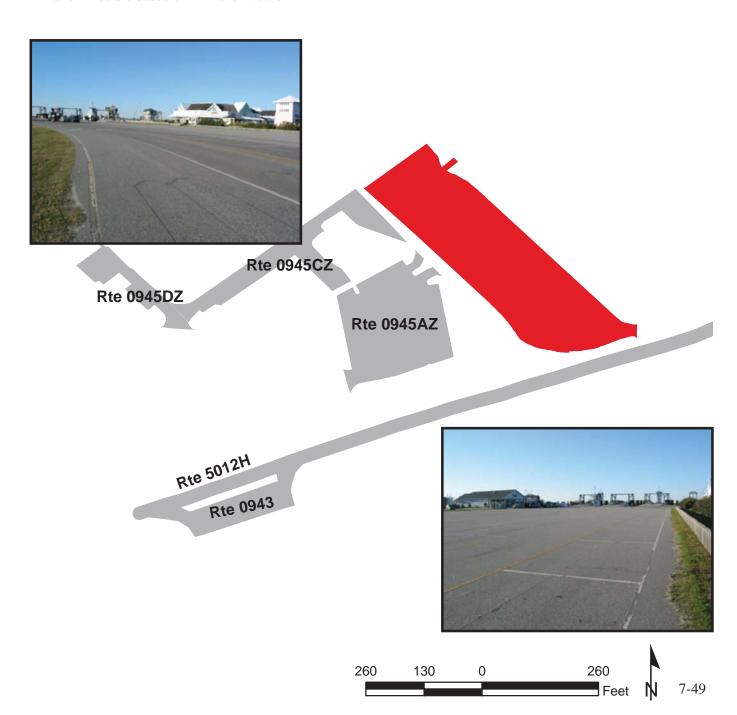




HI RD HATTERAS TO OCRACOKE ISLAND FERRY AND DOCK PARKING B ADJACENT TO ROUTE 5012H AT MP 54.04 ON RIGHT

Route	Public /					
Number	NonPublic	Date	Visited	Area (sq ft)	Lane Miles *	Surface Type
0945BZ	PUBLIC	1/12/2007		83,465	1.44	AS
			Fire			
Culverts	Drop Inlets	Gates	Hydrants	Curb & Gutter	Curb	PCR
				NO CURB AND		
0	0	0	0	GUTTER	NO CURB	GOOD/90

^{*} Lane miles are based on 11' lane widths



HI RD HATTERAS TO OCRACOKE ISLAND FERRY AND DOCK PARKING C

FROM ROUTE 0954BZ

TO ROUTE 0954DZ

Subcomponent Record

Route	Public /					
Number	NonPublic	Date	Visited	Area (sq ft)	Lane Miles *	Surface Type
0945CZ	PUBLIC	1/12	2/2007	22,840	0.39	AS
			Fire			
Culverts	Drop Inlets	Gates	Hydrants	Curb & Gutter	Curb	PCR
				NO CURB AND		
0	0	0	3	GUTTER	NO CURB	GOOD/90

^{*} Lane miles are based on 11' lane widths



Rte 0945DZ

Rte 0945BZ

Rte 0945AZ

Rte 5012H Rte 0943





HI RD HATTERAS TO OCRACOKE ISLAND FERRY AND DOCK PARKING D

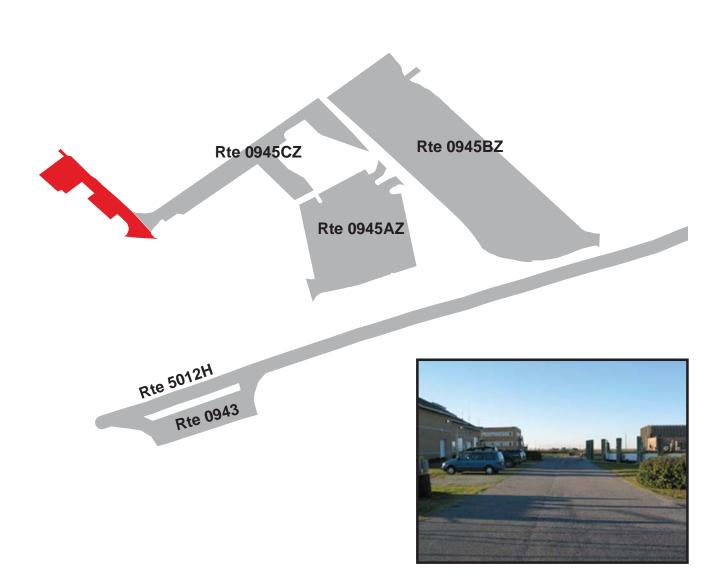
FROM ROUTE 0954CZ

TO PARKING

Subcomponent Record

Route	Public /					
Number	NonPublic	Date	Visited	Area (sq ft)	Lane Miles *	Surface Type
0945DZ	PUBLIC	1/1:	2/2007	9,984	0.17	AS
			Fire			
Culverts	Drop Inlets	Gates	Hydrants	Curb & Gutter	Curb	PCR
				NO CURB AND		
0	1	1	0	GUTTER	NO CURB	GOOD/90

^{*} Lane miles are based on 11' lane widths



270

135


270

7-51

OI RD OCRACOKE ISLAND AIRPORT TERMINAL PARKING ADJACENT TO ROUTE 0237 AT MP 0.05 ON RIGHT

Route	Public /					
Number	NonPublic	Date Visited		Area (sq ft)	Lane Miles *	Surface Type
0946	PUBLIC	1/11/2007		6,622	0.11	AS
			Fire			
Culverts	Drop Inlets	Gates	Hydrants	Curb & Gutter	Curb	PCR
				NO CURB AND		
0	0	0	0	GUTTER	NO CURB	GOOD/90

^{*} Lane miles are based on 11' lane widths



Rte 50120



OI RD OCRACOKE CAMPGROUND OVERFLOW PARKING ADJACENT TO ROUTE 0234 AT MP 0.02 ON RIGHT

Route	Public /					
Number	NonPublic	Date	Visited	Area (sq ft)	Lane Miles *	Surface Type
0947	PUBLIC	1/1	0/2007	17,905	0.31	AS
			Fire			
Culverts	Drop Inlets	Gates	Hydrants	Curb & Gutter	Curb	PCR
				NO CURB AND		
0	0	0	0	GUTTER	NO CURB	GOOD/90

^{*} Lane miles are based on 11' lane widths



HI RD RAMP 49 PARKING ADJACENT TO ROUTE 0014 AT MP 1.01 ON RIGHT

Route	Public /					
Number	NonPublic	Date	Visited	Area (sq ft)	Lane Miles *	Surface Type
0948	PUBLIC	1/10/2007		2,675	0.05	AS
			Fire			
Culverts	Drop Inlets	Gates	Hydrants	Curb & Gutter	Curb	PCR
				NO CURB AND		
0	0	0	0	GUTTER	NO CURB	GOOD/90

^{*} Lane miles are based on 11' lane widths




Rte 0014

HI RD FRISCO AIRPORT TERMINAL PARKING

FROM ROUTE 0014 AT MP 0.14 ON RIGHT TO ROUTE 0014 AT MP 0.16 ON RIGHT

Route	Public /					
Number	NonPublic	Date	Visited	Area (sq ft)	Lane Miles *	Surface Type
0949	PUBLIC	1/10/2007		9,050	0.16	AS
			Fire			
Culverts	Drop Inlets	Gates	Hydrants	Curb & Gutter	Curb	PCR
				NO CURB AND		
0	0	0	1	GUTTER	NO CURB	FAIR/73

^{*} Lane miles are based on 11' lane widths







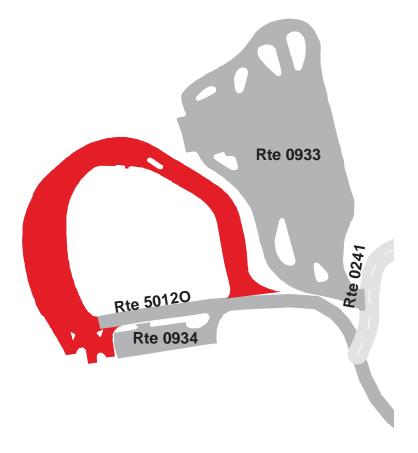
OI RD OCRACOKE TO CEDER ISLAND FERRY PARKING AREA

FROM ROUTE 5012O AT MP 72.23 ON RIGHT TO ROUTE 5012O AT END

Route	Public /					
Number	NonPublic	Date	Visited	Area (sq ft)	Lane Miles *	Surface Type
0950	PUBLIC	1/10	0/2007	63,410	1.09	AS
			Fire			
Culverts	Drop Inlets	Gates	Hydrants	Curb & Gutter	Curb	PCR
				NO CURB AND		
0	2	3	0	GUTTER	NO CURB	FAIR/73

^{*} Lane miles are based on 11' lane widths








OI RD OCRACOKE TO HATTERAS ISLAND FERRY PARKING AREA ADJACENT TO OCRACOKE ISLAND FERRY DOCK

Route	Public /					
Number	NonPublic	Date	Visited	Area (sq ft)	Lane Miles *	Surface Type
0951	PUBLIC	1/11/2007		59,539	1.03	AS
			Fire			
Culverts	Drop Inlets	Gates	Hydrants	Curb & Gutter	Curb	PCR
				NO CURB AND		
0	0	3	0	GUTTER	NO CURB	GOOD/90

^{*} Lane miles are based on 11' lane widths

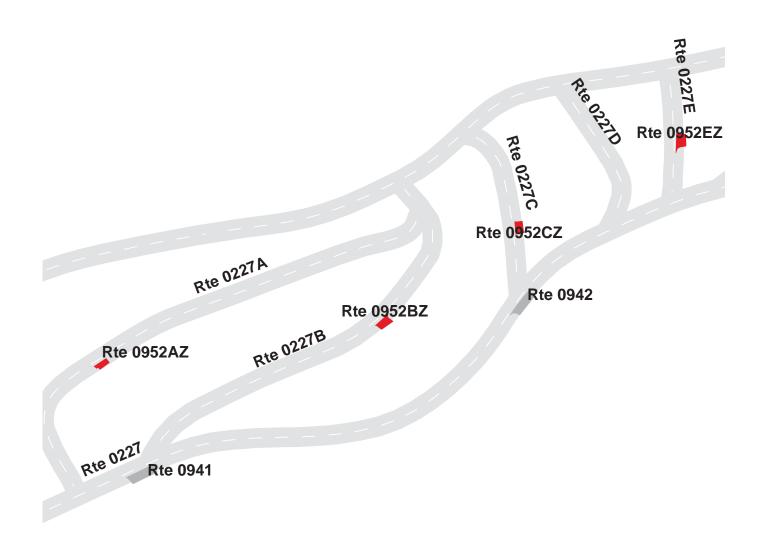


HI RD FRISCO CAMPGROUND COMFORT STATION PARKING AREAS

ADJACENT TO ROUTE 0227A, 0227B, 0227C, AND 0227E

Route	Public /					
Number	NonPublic	Date	Visited	Area (sq ft)	Lane Miles *	Surface Type
0952ZZ	PUBLIC	1/1	1/2007	3,439	0.06	AS
			Fire			
Culverts	Drop Inlets	Gates	Hydrants	Curb & Gutter	Curb	PCR
				NO CURB AND		
0	0	0	0	GUTTER	NO CURB	SUMMARY/90

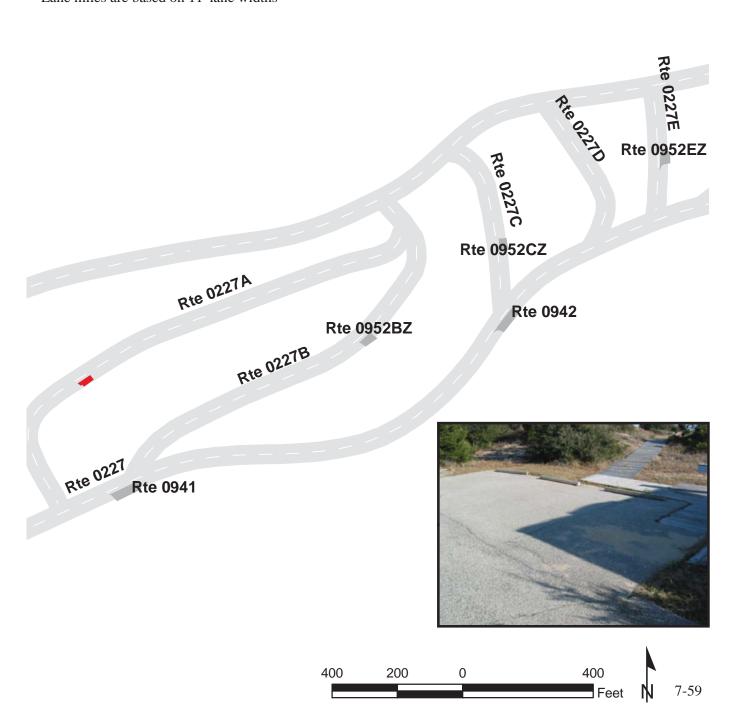
^{*} Lane miles are based on 11' lane widths



HI RD FRISCO CAMPGROUND COMFORT STATION PARKING A ADJACENT TO ROUTE 0227A AT MP 0.10 ON RIGHT

Route	Public /					
Number	NonPublic	Date	Visited	Area (sq ft)	Lane Miles *	Surface Type
0952AZ	PUBLIC	1/11/2007		639	0.01	AS
			Fire			
Culverts	Drop Inlets	Gates	Hydrants	Curb & Gutter	Curb	PCR
				NO CURB AND		
0	0	0	0	GUTTER	NO CURB	GOOD/90

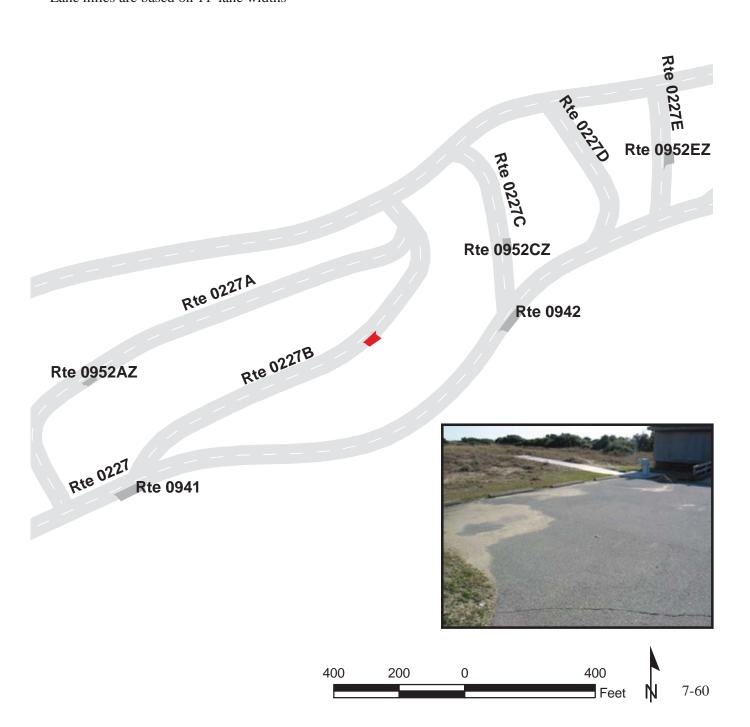
^{*} Lane miles are based on 11' lane widths



HI RD FRISCO CAMPGROUND COMFORT STATION PARKING B ADJACENT TO ROUTE 0227B AT MP 0.15 ON RIGHT

Route	Public /					
Number	NonPublic	Date	Visited	Area (sq ft)	Lane Miles *	Surface Type
0952BZ	PUBLIC	1/1	1/2007	938	0.02	AS
			Fire			
Culverts	Drop Inlets	Gates	Hydrants	Curb & Gutter	Curb	PCR
				NO CURB AND		
0	0	0	0	GUTTER	NO CURB	GOOD/90

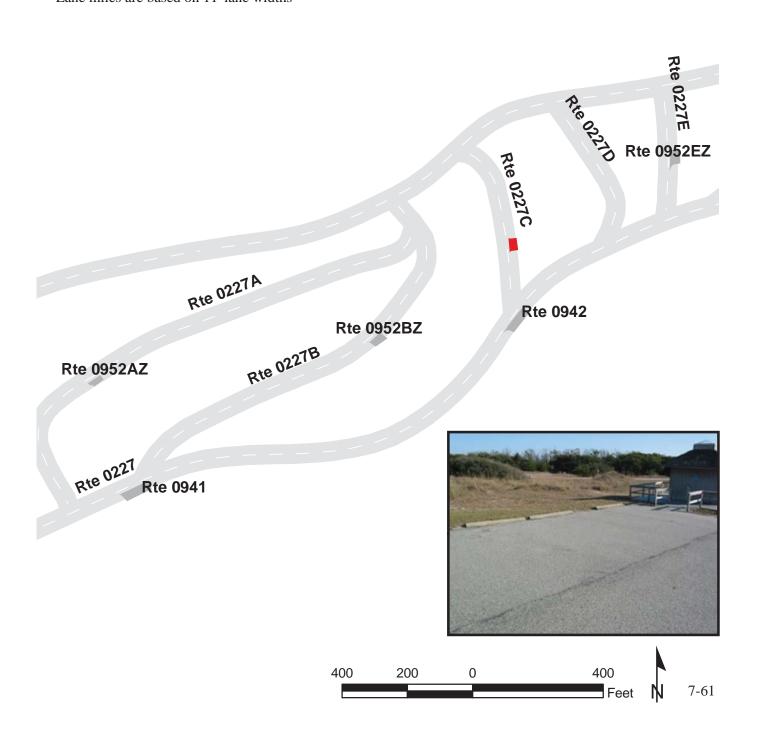
^{*} Lane miles are based on 11' lane widths



HI RD FRISCO CAMPGROUND COMFORT STATION PARKING C ADJACENT TO ROUTE 0227C AT MP 0.04 ON RIGHT

Route	Public /					
Number	NonPublic	Date	Visited	Area (sq ft)	Lane Miles *	Surface Type
0952CZ	PUBLIC	1/1	1/2007	777	0.01	AS
			Fire			
Culverts	Drop Inlets	Gates	Hydrants	Curb & Gutter	Curb	PCR
				NO CURB AND	ASPHALT	
0	0	0	0	GUTTER	CURB	GOOD/90

^{*} Lane miles are based on 11' lane widths



HI RD FRISCO CAMPGROUND COMFORT STATION PARKING E ADJACENT TO ROUTE 0227E AT MP 0.04 ON RIGHT

Route	Public /					
Number	NonPublic	Date	Visited	Area (sq ft)	Lane Miles *	Surface Type
0952EZ	PUBLIC	1/1	1/2007	1,085	0.02	AS
			Fire			
Culverts	Drop Inlets	Gates	Hydrants	Curb & Gutter	Curb	PCR
				NO CURB AND	ASPHALT	
0	0	0	0	GUTTER	CURB	GOOD/90

^{*} Lane miles are based on 11' lane widths

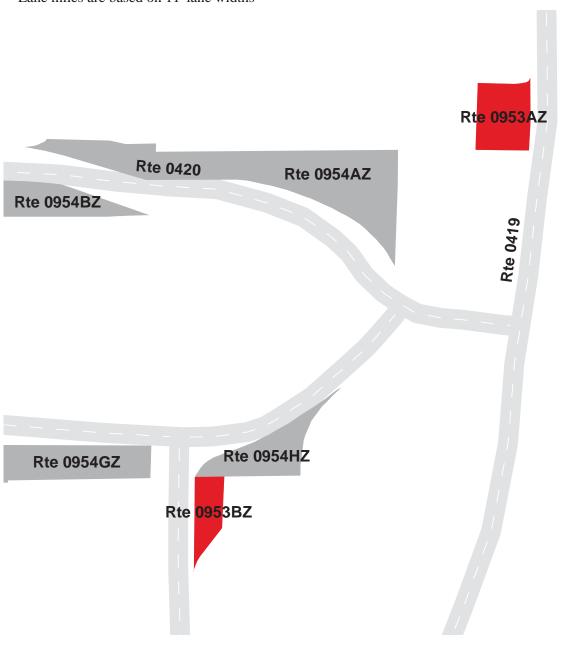


HI RD SCHOONER ENTRANCE ROAD PARKING AREAS ADJACENT TO ROUTE 0419 ON RIGHT SIDE

Subcomponent Record

Route	Public /					
Number	NonPublic	Date	Visited	Area (sq ft)	Lane Miles *	Surface Type
0953ZZ	NONPUBLIC	1/11/2007		1,670	0.03	AS
			Fire			
Culverts	Drop Inlets	Gates	Hydrants	Curb & Gutter	Curb	PCR
				NO CURB AND		
0	0	1	1	GUTTER	NO CURB	SUMMARY/90

^{*} Lane miles are based on 11' lane widths



70

HI RD SCHOONER ENTRANCE ROAD PARKING A ADJACENT TO ROUTE 0419 AT MP 0.013 ON RIGHT

Summary Record

Route	Public /					
Number	NonPublic	Date Visited		Area (sq ft)	Lane Miles *	Surface Type
0953AZ	NONPUBLIC	1/11/2007		1,076	0.02	AS
			Fire			
Culverts	Drop Inlets	Gates	Hydrants	Curb & Gutter	Curb	PCR
				NO CURB AND		
0	0	1	1	GUTTER	NO CURB	GOOD/90

^{*} Lane miles are based on 11' lane widths



70

35

HI RD SCHOONER ENTRANCE ROAD PARKING B ADJACENT TO ROUTE 0419 AT MP 0.135 ON RIGHT

Subcomponent Record

Route	Public /					
Number	NonPublic	Date	Visited	Area (sq ft)	Lane Miles *	Surface Type
0953BZ	NONPUBLIC	1/1	1/2007	594	0.01	AS
			Fire			
Culverts	Drop Inlets	Gates	Hydrants	Curb & Gutter	Curb	PCR
				NO CURB AND	ASPHALT	
0	0	0	0	GUTTER	CURB	GOOD/90

^{*} Lane miles are based on 11' lane widths



70

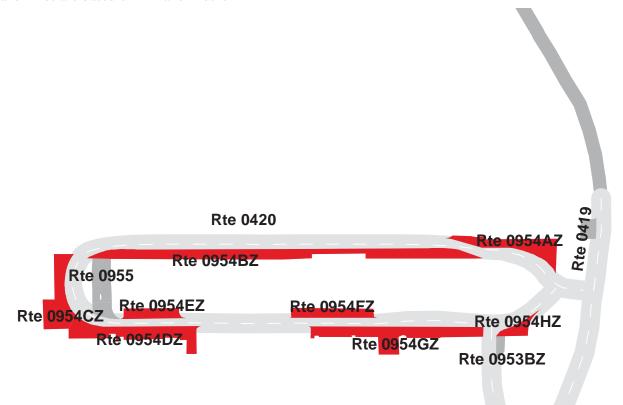
35

HI RD SCHOONER LOOP ROAD PARKING AREAS ADJACENT TO ROUTE 0420 ON LEFT AND RIGHT SIDES

Summary Record

Route	Public /					
Number	NonPublic	Date	Visited	Area (sq ft)	Lane Miles *	Surface Type
0954ZZ	NONPUBLIC	1/11/2007		39,939	0.69	AS
			Fire			
Culverts	Drop Inlets	Gates	Hydrants	Curb & Gutter	Curb	PCR
				NO CURB AND		
0	0	0	0	GUTTER	NO CURB	SUMMARY/90

^{*} Lane miles are based on 11' lane widths



HI RD SCHOONER LOOP ROAD PARKING A ADJACENT TO ROUTE 0420 AT MP 0.03 ON RIGHT

Subcomponent Record

Route	Public /					
Number	NonPublic	Date	Visited	Area (sq ft)	Lane Miles *	Surface Type
0954AZ	NONPUBLIC	1/11/2007		4,268	0.07	AS
			Fire			
Culverts	Drop Inlets	Gates	Hydrants	Curb & Gutter	Curb	PCR
				NO CURB AND		
0	0	0	0	GUTTER	NO CURB	GOOD/90

^{*} Lane miles are based on 11' lane widths



Rte 0955 Rte 0954BZ

Rte 0954CZ

Rte 0954EZ Rte 0420 Rte 0954FZ

Rte 0954DZ Rte 0954BZ

Rte 0954BZ

Rte 0954BZ

Rte 0954BZ

Rte 0954BZ

CAPE HATTERAS NATIONAL SEASHORE Route 0954BZ

HI RD SCHOONER LOOP ROAD PARKING B ADJACENT TO ROUTE 0420 AT MP 0.10 ON LEFT

Subcomponent Record

Route	Public /					
Number	NonPublic	Date	Visited	Area (sq ft)	Lane Miles *	Surface Type
0954BZ	NONPUBLIC	1/11/2007		11,706	0.20	AS
			Fire			
Culverts	Drop Inlets	Gates	Hydrants	Curb & Gutter	Curb	PCR
				NO CURB AND		
0	0	0	0	GUTTER	NO CURB	GOOD/90

^{*} Lane miles are based on 11' lane widths



Rte 0954AZ

Rte 0955

Rte 0954CZ

Rte 0954EZ Rte 0420 Rte 0954FZ

Rte 0954HZ

Rte 0954DZ

Rte 0954GZ

Rte 0953BZ



CAPE HATTERAS NATIONAL SEASHORE Route 0954CZ

HI RD SCHOONER LOOP ROAD PARKING C ADJACENT TO ROUTE 0420 AT MP 0.18 ON RIGHT

Subcomponent Record

Route	Public /					
Number	NonPublic	Date Visited		Area (sq ft)	Lane Miles *	Surface Type
0954CZ	NONPUBLIC	1/11/2007		4,727	0.08	AS
			Fire			
Culverts	Drop Inlets	Gates	Hydrants	Curb & Gutter	Curb	PCR
				NO CURB AND		
0	0	0	0	GUTTER	NO CURB	GOOD/90

^{*} Lane miles are based on 11' lane widths



Rte 0954AZ

Rte 0954BZ

Rte 0954EZ Rte 0420 Rte 0954FZ

Rte 0954GZ

Rte 0954HZ

Rte 0953BZ

Rte 0954DZ



CAPE HATTERAS NATIONAL SEASHORE Route 0954DZ

HI RD SCHOONER LOOP ROAD PARKING D ADJACENT TO ROUTE 0420 AT MP 0.21 ON RIGHT

Subcomponent Record

Route	Public /					
Number	NonPublic	Date	Visited	Area (sq ft)	Lane Miles *	Surface Type
0954DZ	NONPUBLIC	1/1	1/2007	6,153	0.11	AS
			Fire			
Culverts	Drop Inlets	Gates	Hydrants	Curb & Gutter	Curb	PCR
				NO CURB AND		
0	0	0	0	GUTTER	NO CURB	GOOD/90

^{*} Lane miles are based on 11' lane widths



Ate 5230

Rte 0954AZ

Rte 0955

Rte 0954BZ

Rte 0954CZ

Rte 0954EZ

Rte 0420

Rte 0954FZ

Rte 0954GZ

Rte 0953BZ

CAPE HATTERAS NATIONAL SEASHORE Route 0954EZ

HI RD SCHOONER LOOP ROAD PARKING E ADJACENT TO ROUTE 0420 AT MP 0.21 ON LEFT

Subcomponent Record

Route	Public /					
Number	NonPublic	Date	Visited	Area (sq ft)	Lane Miles *	Surface Type
0954EZ	NONPUBLIC	1/1	1/2007	1,951	0.03	AS
			Fire			
Culverts	Drop Inlets	Gates	Hydrants	Curb & Gutter	Curb	PCR
				NO CURB AND		
0	0	0	0	GUTTER	NO CURB	GOOD/90

^{*} Lane miles are based on 11' lane widths



Rte 5230

Rte 0954AZ

Rte 0955

Rte 0954BZ

Rte 0954CZ

Rte 0420 Rte 0954FZ

Rte 0954HZ

Rte 0954BZ

Rte 0954BZ

Rte 0954BZ

CAPE HATTERAS NATIONAL SEASHORE Route 0954FZ

HI RD SCHOONER LOOP ROAD PARKING F ADJACENT TO ROUTE 0420 AT MP 0.26 ON LEFT

Route	Public /					
Number	NonPublic	Date	Visited	Area (sq ft)	Lane Miles *	Surface Type
0954FZ	NONPUBLIC	1/11/2007		2,660	0.05	AS
			Fire			
Culverts	Drop Inlets	Gates	Hydrants	Curb & Gutter	Curb	PCR
				NO CURB AND		
0	0	0	0	GUTTER	NO CURB	GOOD/90

^{*} Lane miles are based on 11' lane widths





CAPE HATTERAS NATIONAL SEASHORE Route 0954GZ

HI RD SCHOONER LOOP ROAD PARKING G ADJACENT TO ROUTE 0420 AT MP 0.29 ON RIGHT

Subcomponent Record

Route	Public /					
Number	NonPublic	Date	Visited	Area (sq ft)	Lane Miles *	Surface Type
0954GZ	NONPUBLIC	1/11/2007		7,312	0.13	AS
			Fire			
Culverts	Drop Inlets	Gates	Hydrants	Curb & Gutter	Curb	PCR
				NO CURB AND		
0	0	0	0	GUTTER	NO CURB	GOOD/90

^{*} Lane miles are based on 11' lane widths





CAPE HATTERAS NATIONAL SEASHORE Route 0954HZ

HI RD SCHOONER LOOP ROAD PARKING H ADJACENT TO ROUTE 0420 AT MP 0.32 ON RIGHT

Subcomponent Record

Route	Public /					
Number	NonPublic	Date	Visited	Area (sq ft)	Lane Miles *	Surface Type
0954HZ	NONPUBLIC	1/1	1/2007	1,163	0.02	AS
			Fire			
Culverts	Drop Inlets	Gates	Hydrants	Curb & Gutter	Curb	PCR
				NO CURB AND		
0	0	0	0	GUTTER	NO CURB	GOOD/90

^{*} Lane miles are based on 11' lane widths



Rte 0954BZ
Rte 0955
Rte 0954CZ
Rte 0954CZ
Rte 0954EZ

CAPE HATTERAS NATIONAL SEASHORE Route 0955

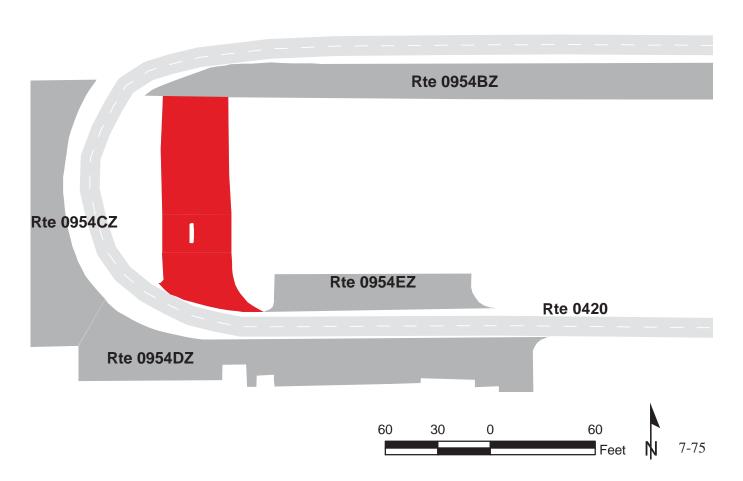
HI RD SCHOONER LOOP ROAD FUEL STATION

FROM ROUTE 0420 AT MP 0.160 ON LEFT TO ROUTE 0420 AT MP 0.197 ON LEFT

Route	Public /					
Number	NonPublic	Date	Visited	Area (sq ft)	Lane Miles *	Surface Type
0955	NONPUBLIC	1/11/2007		3,832	0.07	AS
			Fire			
Culverts	Drop Inlets	Gates	Hydrants	Curb & Gutter	Curb	PCR
				NO CURB AND		
0	0	0	0	GUTTER	NO CURB	GOOD/90

^{*} Lane miles are based on 11' lane widths





CAPE HATTERAS NATIONAL SEASHORE Route 0956ZZ

BI RD PARK SERVICE ROAD PARKING AREAS ADJACENT TO ROUTE 0400 ON LEFT AND RIGHT SIDES

Summary Record

Route	Public /					
Number	NonPublic	Date	Visited	Area (sq ft)	Lane Miles *	Surface Type
0956ZZ	PUBLIC	1/1:	2/2007	7,467	0.13	AS
			Fire			
Culverts	Drop Inlets	Gates	Hydrants	Curb & Gutter	Curb	PCR
				NO CURB AND		
0	0	0	0	GUTTER	NO CURB	SUMMARY/83.09

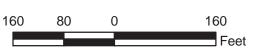
^{*} Lane miles are based on 11' lane widths



Rte 0956BZ

Pre Sorak

Rte 0956EZ



CAPE HATTERAS NATIONAL SEASHORE Route 0956AZ

BI RD PARK SERVICE ROAD PARKING A

FROM ROUTE 0400 AT MP 0.19 ON RIGHT TO ROUTE 0400 AT MP 0.21 ON RIGHT

Subcomponent Record

Route	Public /					
Number	NonPublic	Date	Visited	Area (sq ft)	Lane Miles *	Surface Type
0956AZ	PUBLIC	1/1:	2/2007	3,028	0.05	AS
			Fire			
Culverts	Drop Inlets	Gates	Hydrants	Curb & Gutter	Curb	PCR
				NO CURB AND		
0	0	0	0	GUTTER	NO CURB	FAIR/73

^{*} Lane miles are based on 11' lane widths



Rte 0956BZ

Rte 0956CZ



Pic OOTO

Rte 0956EZ



CAPE HATTERAS NATIONAL SEASHORE Route 0956BZ

BI RD PARK SERVICE ROAD PARKING B ADJACENT TO ROUTE 0400 AT MP 0.28 ON LEFT

Subcomponent Record

Route	Public /					
Number	NonPublic	Date	Visited	Area (sq ft)	Lane Miles *	Surface Type
0956BZ	PUBLIC	1/1:	2/2007	1,001	0.02	AS
			Fire			
Culverts	Drop Inlets	Gates	Hydrants	Curb & Gutter	Curb	PCR
				NO CURB AND		
0	0	0	0	GUTTER	NO CURB	GOOD/90

^{*} Lane miles are based on 11' lane widths

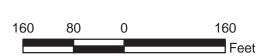
Rte 0956AZ





160070

Rte 0956EZ



CAPE HATTERAS NATIONAL SEASHORE Route 0956CZ

BI RD PARK SERVICE ROAD PARKING C ADJACENT TO ROUTE 0400 AT MP 0.31 ON LEFT

Subcomponent Record

Route	Public /					
Number	NonPublic	Date	Visited	Area (sq ft)	Lane Miles *	Surface Type
0956CZ	PUBLIC	1/1:	2/2007	1,099	0.02	AS
			Fire			
Culverts	Drop Inlets	Gates	Hydrants	Curb & Gutter	Curb	PCR
				NO CURB AND		
0	0	0	0	GUTTER	NO CURB	GOOD/90

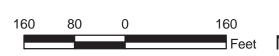
^{*} Lane miles are based on 11' lane widths

Rte 0956AZ

Rte 0956BZ



Rte 0956EZ



CAPE HATTERAS NATIONAL SEASHORE Route 0956DZ

BI RD PARK SERVICE ROAD PARKING D ADJACENT TO ROUTE 0400 AT MP 0.37 ON RIGHT

Subcomponent Record

Route	Public /					
Number	NonPublic	Date Visited		Area (sq ft)	Lane Miles *	Surface Type
0956DZ	PUBLIC	1/1:	2/2007	1,350	0.02	AS
			Fire			
Culverts	Drop Inlets	Gates	Hydrants	Curb & Gutter	Curb	PCR
				NO CURB AND		
0	0	0	0	GUTTER	NO CURB	GOOD/90

^{*} Lane miles are based on 11' lane widths

Rte 0956AZ

Rte 0956BZ

Rte 0956CZ



Pre 0070

S S Rte 0956EZ



CAPE HATTERAS NATIONAL SEASHORE Route 0956EZ

BI RD PARK SERVICE ROAD PARKING E ADJACENT TO ROUTE 0400 AT MP 0.39 ON RIGHT

Subcomponent Record

Route	Public /					
Number	NonPublic	Date	Visited	Area (sq ft)	Lane Miles *	Surface Type
0956EZ	PUBLIC	1/1:	2/2007	989	0.02	AS
			Fire			
Culverts	Drop Inlets	Gates	Hydrants	Curb & Gutter	Curb	PCR
				NO CURB AND		
0	0	0	0	GUTTER	NO CURB	GOOD/90

^{*} Lane miles are based on 11' lane widths

Rte 0956AZ

Rte 0956BZ

Rte 0956CZ



0070

AKE SO TAKE



CAPE HATTERAS NATIONAL SEASHORE **Route 0957**

BI RD OREGAN INLET CAMPGROUND ENTRANCE STATION PARKING ADJACENT TO ROUTE 0204 AT MP 0.05 ON RIGHT

Route	Public /					
Number	NonPublic	Date	Visited	Area (sq ft)	Lane Miles *	Surface Type
0957	PUBLIC	1/1:	2/2007	5,148	0.09	AS
			Fire			
Culverts	Drop Inlets	Gates	Hydrants	Curb & Gutter	Curb	PCR
				NO CURB AND		
0	0	0	0	GUTTER	NO CURB	GOOD/90



CAPE HATTERAS NATIONAL SEASHORE Route 0960


BI RD PEA ISLAND COMFORT STATION PARKING ADJACENT TO ROUTE 5012H AT MP 9.98 ON RIGHT

Route	Public /					
Number	NonPublic	Date	Visited	Area (sq ft)	Lane Miles *	Surface Type
0960	PUBLIC	1/1:	2/2007	19,978	0.34	AS
			Fire			
Culverts	Drop Inlets	Gates	Hydrants	Curb & Gutter	Curb	PCR
				NO CURB AND		
0	0	0	0	GUTTER	NO CURB	GOOD/90

^{*} Lane miles are based on 11' lane widths









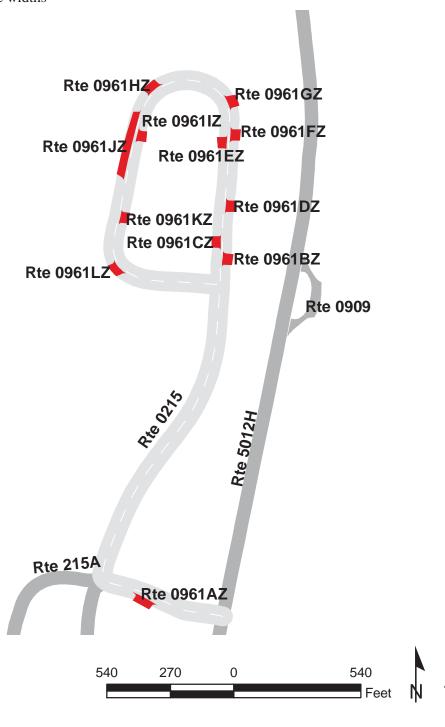
CAPE HATTERAS NATIONAL SEASHORE Route 0961ZZ

BI RD SALVO DAY USE PARKING AREAS ADJACENT TO ROUTE 0215 ON LEFT AND RIGHT SIDES

Summary Record

Route	Public /					
Number	NonPublic	Date	Visited	Area (sq ft)	Lane Miles *	Surface Type
0961ZZ	PUBLIC	1/1	3/2007	26,333	0.45	AS
			Fire			
Culverts	Drop Inlets	Gates	Hydrants	Curb & Gutter	Curb	PCR
				NO CURB AND		
0	0	0	0	GUTTER	NO CURB	SUMMARY/62.09

^{*} Lane miles are based on 11' lane widths



CAPE HATTERAS NATIONAL SEASHORE Route 0961AZ

BI RD SALVO DAY USE PARKING A ADJACENT TO ROUTE 0215 AT MP 0.05 ON LEFT

Subcomponent Record

Route	Public /					
Number	NonPublic	Date	Visited	Area (sq ft)	Lane Miles *	Surface Type
0961AZ	PUBLIC	1/1:	3/2007	2,320	0.04	AS
			Fire			
Culverts	Drop Inlets	Gates	Hydrants	Curb & Gutter	Curb	PCR
				NO CURB AND		
0	0	0	0	GUTTER	NO CURB	FAIR/73

^{*} Lane miles are based on 11' lane widths

Rte 0961HZ

Rte 0961GZ

Rte 0961IZ

Rte 0961FZ

Rte 0961JZ

Rte 0961EZ

Rte 0961 DZ

Rte 0961KZ

Rte 0961CZ

Rte 0961BZ

Rte 0961LZ

Rte 0909



te 5012F

Rte 215A



CAPE HATTERAS NATIONAL SEASHORE Route 0961BZ

BI RD SALVO DAY USE PARKING B

ADJACENT TO ROUTE 0215 AT MP 0.36 ON RIGHT

Route	Public /					
Number	NonPublic	Date Visited		Area (sq ft)	Lane Miles *	Surface Type
0961BZ	PUBLIC	1/1	3/2007	1,742	0.03	AS
			Fire			
Culverts	Drop Inlets	Gates	Hydrants	Curb & Gutter	Curb	PCR
				NO CURB AND		
0	0	0	0	GUTTER	NO CURB	FAIR/73

^{*} Lane miles are based on 11' lane widths



CAPE HATTERAS NATIONAL SEASHORE Route 0961CZ

BI RD SALVO DAY USE PARKING C ADJACENT TO ROUTE 0215 AT MP 0.38 ON LEFT

Route	Public /					
Number	NonPublic	Date	Visited	Area (sq ft)	Lane Miles *	Surface Type
0961CZ	PUBLIC	1/1	3/2007	1,549	0.03	AS
			Fire			
Culverts	Drop Inlets	Gates	Hydrants	Curb & Gutter	Curb	PCR
				NO CURB AND		
0	0	0	0	GUTTER	NO CURB	POOR/45

^{*} Lane miles are based on 11' lane widths

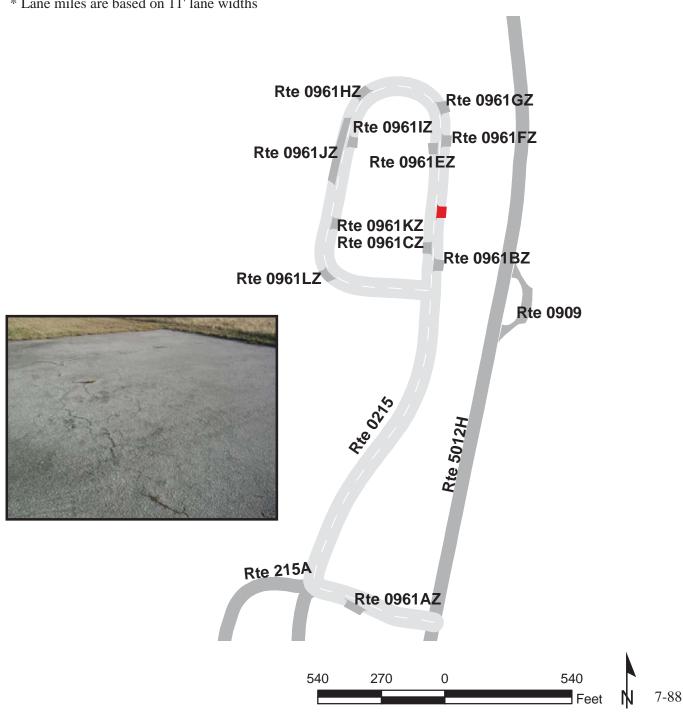


CAPE HATTERAS NATIONAL SEASHORE Route 0961DZ

BI RD SALVO DAY USE PARKING D ADJACENT TO ROUTE 0215 AT MP 0.40 ON RIGHT

Route	Public /					
Number	NonPublic	Date	Visited	Area (sq ft)	Lane Miles *	Surface Type
0961DZ	PUBLIC	1/1	3/2007	1,636	0.03	AS
			Fire			
Culverts	Drop Inlets	Gates	Hydrants	Curb & Gutter	Curb	PCR
				NO CURB AND		
0	0	0	0	GUTTER	NO CURB	POOR/45

^{*} Lane miles are based on 11' lane widths




CAPE HATTERAS NATIONAL SEASHORE Route 0961EZ

BI RD SALVO DAY USE PARKING E ADJACENT TO ROUTE 0215 AT MP 0.46 ON LEFT

Subcomponent Record

Route	Public /					
Number	NonPublic	Date Visited		Area (sq ft)	Lane Miles *	Surface Type
0961EZ	PUBLIC	1/1	3/2007	1,571	0.03	AS
			Fire			
Culverts	Drop Inlets	Gates	Hydrants	Curb & Gutter	Curb	PCR
				NO CURB AND		
0	0	0	0	GUTTER	NO CURB	POOR/45

^{*} Lane miles are based on 11' lane widths



540

270

CAPE HATTERAS NATIONAL SEASHORE Route 0961FZ

BI RD SALVO DAY USE PARKING F ADJACENT TO ROUTE 0215 AT MP 0.46 ON RIGHT

Subcomponent Record

Route	Public /					
Number	NonPublic	Date	Visited	Area (sq ft)	Lane Miles *	Surface Type
0961FZ	PUBLIC	1/1:	3/2007	1,690	0.03	AS
			Fire			
Culverts	Drop Inlets	Gates	Hydrants	Curb & Gutter	Curb	PCR
				NO CURB AND		
0	0	0	0	GUTTER	NO CURB	POOR/45

^{*} Lane miles are based on 11' lane widths



540

270

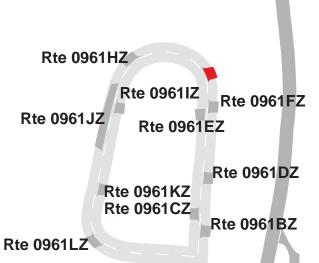
CAPE HATTERAS NATIONAL SEASHORE Route 0961GZ

BI RD SALVO DAY USE PARKING G ADJACENT TO ROUTE 0215 AT MP 0.49 ON RIGHT

Subcomponent Record

Route	Public /					
Number	NonPublic	Date Visited		Area (sq ft)	Lane Miles *	Surface Type
0961GZ	PUBLIC	1/1	3/2007	1,863	0.03	AS
			Fire			
Culverts	Drop Inlets	Gates	Hydrants	Curb & Gutter	Curb	PCR
				NO CURB AND		
0	0	0	0	GUTTER	NO CURB	POOR/45

^{*} Lane miles are based on 11' lane widths





Rte 215A

Rte 2012H

Rte 0909

CAPE HATTERAS NATIONAL SEASHORE Route 0961HZ

BI RD SALVO DAY USE PARKING H ADJACENT TO ROUTE 0215 AT MP 0.54 ON RIGHT

Subcomponent Record

Route	Public /					
Number	NonPublic	Date Visited		Area (sq ft)	Lane Miles *	Surface Type
0961HZ	PUBLIC	1/1	3/2007	1,911	0.03	AS
			Fire			
Culverts	Drop Inlets	Gates	Hydrants	Curb & Gutter	Curb	PCR
				NO CURB AND		
0	0	0	0	GUTTER	NO CURB	GOOD/90

^{*} Lane miles are based on 11' lane widths

Rte 0961GZ

Rte 0961IZ

Rte 0961FZ

Rte 0961EZ

Rte 0961 DZ

Rte 0961KZ Rte 0961CZ

Rte 0961BZ

Rte 0961LZ

Rte 0909



^{7te} 5012H

Rte 215A

Rte 0961AZ



CAPE HATTERAS NATIONAL SEASHORE Route 0961IZ

BI RD SALVO DAY USE PARKING I ADJACENT TO ROUTE 0215 AT MP 0.58 ON LEFT

Subcomponent Record

Route	Public /					
Number	NonPublic	Date Visited		Area (sq ft)	Lane Miles *	Surface Type
0961IZ	PUBLIC	1/1	3/2007	1,551	0.03	AS
			Fire			
Culverts	Drop Inlets	Gates	Hydrants	Curb & Gutter	Curb	PCR
				NO CURB AND		
0	0	0	0	GUTTER	NO CURB	FAIR/73

^{*} Lane miles are based on 11' lane widths



540

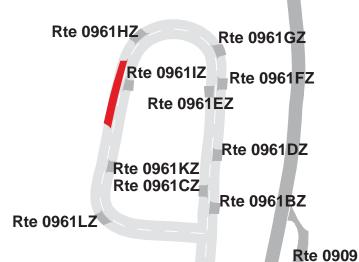
270

CAPE HATTERAS NATIONAL SEASHORE Route 0961JZ

BI RD SALVO DAY USE PARKING J ADJACENT TO ROUTE 0215 AT MP 0.59 ON RIGHT

Route	Public /					
Number	NonPublic	Date Visited		Area (sq ft)	Lane Miles *	Surface Type
0961JZ	PUBLIC	1/1	3/2007	7,402	0.13	AS
			Fire			
Culverts	Drop Inlets	Gates	Hydrants	Curb & Gutter	Curb	PCR
				NO CURB AND		
0	0	0	0	GUTTER	NO CURB	FAIR/73

^{*} Lane miles are based on 11' lane widths





CAPE HATTERAS NATIONAL SEASHORE Route 0961KZ

BI RD SALVO DAY USE PARKING K ADJACENT TO ROUTE 0215 AT MP 0.65 ON LEFT

Subcomponent Record

Route	Public /					
Number	NonPublic	Date Visited		Area (sq ft)	Lane Miles *	Surface Type
0961KZ	PUBLIC	1/1:	3/2007	1,423	0.03	AS
			Fire			
Culverts	Drop Inlets	Gates	Hydrants	Curb & Gutter	Curb	PCR
				NO CURB AND		
0	0	0	0	GUTTER	NO CURB	POOR/45

^{*} Lane miles are based on 11' lane widths



540

270

CAPE HATTERAS NATIONAL SEASHORE Route 0961LZ

BI RD SALVO DAY USE PARKING L ADJACENT TO ROUTE 0215 AT MP 0.69 ON RIGHT

Route	Public /					
Number	NonPublic	Date Visited		Area (sq ft)	Lane Miles *	Surface Type
0961LZ	PUBLIC	1/1:	3/2007	1,676	0.03	AS
			Fire			
Culverts	Drop Inlets	Gates	Hydrants	Curb & Gutter	Curb	PCR
				NO CURB AND		
0	0	0	0	GUTTER	NO CURB	POOR/45

^{*} Lane miles are based on 11' lane widths



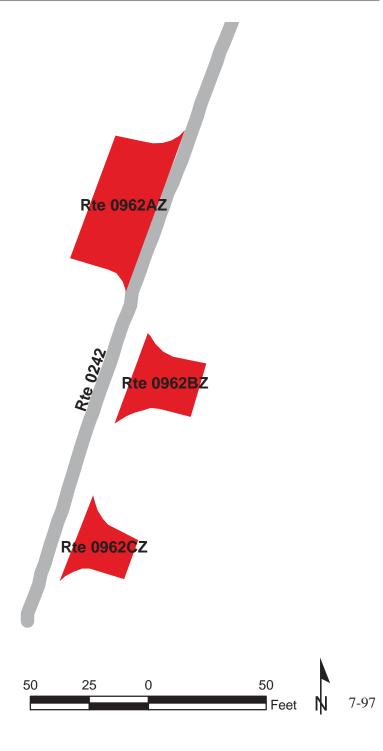
CAPE HATTERAS NATIONAL SEASHORE Route 0962ZZ

BI RD SALVO RESIDENCE PARKING AREAS ADJACENT TO ROUTE 0242 ON LEFT AND RIGHT SIDES

Summary Record

Route	Public /					
Number	NonPublic	Date Visited		Area (sq ft)	Lane Miles *	Surface Type
0962ZZ	NONPUBLIC	1/1	3/2007	2,357	0.04	AS
			Fire			
Culverts	Drop Inlets	Gates	Hydrants	Curb & Gutter	Curb	PCR
				NO CURB AND		
0	0	0	0	GUTTER	NO CURB	SUMMARY/52.51

^{*} Lane miles are based on 11' lane widths



CAPE HATTERAS NATIONAL SEASHORE Route 0962AZ

BI RD SALVO RESIDENCE PARKING A ADJACENT TO ROUTE 0242 AT MP 0.11 ON RIGHT

Subcomponent Record

Route	Public /					
Number	NonPublic	Date Visited		Area (sq ft)	Lane Miles *	Surface Type
0962AZ	NONPUBLIC	1/13/2007		1,285	0.02	AS
			Fire			
Culverts	Drop Inlets	Gates	Hydrants	Curb & Gutter	Curb	PCR
				NO CURB AND		
0	0	0	0	GUTTER	NO CURB	POOR/45







^{*} Lane miles are based on 11' lane widths

CAPE HATTERAS NATIONAL SEASHORE Route 0962BZ


BI RD SALVO RESIDENCE PARKING B ADJACENT TO ROUTE 0242 AT MP 0.12 ON LEFT

Subcomponent Record

Route	Public /					
Number	NonPublic	Date Visited		Area (sq ft)	Lane Miles *	Surface Type
0962BZ	NONPUBLIC	1/1	3/2007	618	0.01	AS
			Fire			
Culverts	Drop Inlets	Gates	Hydrants	Curb & Gutter	Curb	PCR
				NO CURB AND		
0	0	0	0	GUTTER	NO CURB	FAIR/73

^{*} Lane miles are based on 11' lane widths







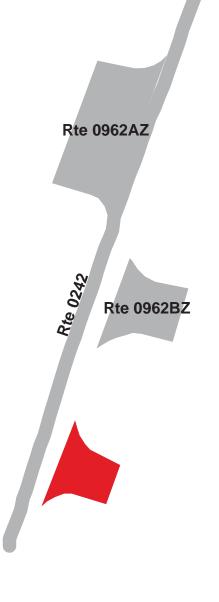
CAPE HATTERAS NATIONAL SEASHORE Route 0962CZ

BI RD SALVO RESIDENCE PARKING C ADJACENT TO ROUTE 0242 AT MP 0.14 ON LEFT

Route	Public /					
Number	NonPublic	Date Visited		Area (sq ft)	Lane Miles *	Surface Type
0962CZ	NONPUBLIC	1/1	3/2007	454	0.01	AS
			Fire			
Culverts	Drop Inlets	Gates	Hydrants	Curb & Gutter	Curb	PCR
				NO CURB AND		
0	0	0	0	GUTTER	NO CURB	POOR/45

^{*} Lane miles are based on 11' lane widths







Cape Hatteras National Seashore



Section 8
Parkwide / Route Maintenance
Features Summaries

CAHA: PARKWIDE MAINTENANCE FEATURES SUMMARY

Notice: Culverts and drop inlets were marked by NPS and inventoried by RIP in Cycle 4, therefore the culvert and drop inlet count below includes those on ARAN-driven routes, Manually Rated Routes and in Paved Parking Areas.

FEATURE	LINEAR FEET	COUNT
BARRIER	3,263	
BOLLARD	3,189	
BRIDGE		0
CABLE	0	
CATTLE GUARD		0
CULVERT		18
CURB	6,663	
DROP INLET		11
FIRE HYDRANT		35
GATE		22
GUARD/GUIDE RAIL	0	
GUARD/GUIDE WALL	3,263	
INTERSECTION		327
LOW WATER CROSSING	0	0
MILE MARKER		0
OVERPASS		0
OVERHEAD SIGN		0
PARK BOUNDARY		1
PAVED DITCH	0	
PULLOUT		14
RAILROAD CROSSING		0
RETAINING WALL		0
SIGN		272
STATE BOUNDARY		0
TEMPORARY BARRIER	0	
TRAFFIC LIGHT		0
TUNNEL		0
TURNOUT	0	

CAHA: ROUTE MAINTENANCE FEATURES SUMMARY

FEATURE	ROUTE 0010 BI RD BODIE ISLAND ENTRANCE ROAD	ROUTE 0011 BI RD S OLD OREGON INLET ROAD	ROUTE 0012 HI RD LIGHTHOUSE ROAD	ROUTE 0014 HI RD FRISCO CAMPGROUND ACCESS / BILLY MITCHELL ROAD	ROUTE 0201 BI RD COQUINA BEACH ACCESS	ROUTE 0202 BI RD BAY DRIVE	UNIT
BARRIER	106	0	412	121	58	0	LINEAR FEET
BOLLARD	106	0	412	121	58	0	LINEAR FEET
BRIDGE	0	0	0	0	0	0	EACH
CABLE	0	0	0	0	0	0	LINEAR FEET
CATTLE GUARD	0	0	0	0	0	0	EACH
CULVERT	7	1	2	0	0	0	EACH
CURB	32	0	74	127	0	364	LINEAR FEET
DROP INLET	0	0	0	0	0	0	EACH
FIRE HYDRANT	0	0	1	0	0	0	EACH
GATE	0	0	0	0	0	0	EACH
GUARD/GUIDE RAIL	0	0	0	0	0	0	LINEAR FEET
GUARD/GUIDE WALL	106	0	412	121	58	0	LINEAR FEET
INTERSECTION	8	5	19	9	10	11	EACH
LOW WATER CROSSING	0	0	0	0	0	0	EACH
LOW WATER CROSSING	0	0	0	0	0	0	LINEAR FEET
MILE MARKER	0	0	0	0	0	0	EACH
OVERHEAD SIGN	0	0	0	0	0	0	EACH
OVERPASS	0	0	0	0	0	0	EACH
PARK BOUNDARY	1	0	0	0	0	0	EACH
PAVED DITCH	0	0	0	0	0	0	LINEAR FEET
PULLOUT	4	0	1	0	0	0	EACH
RAILROAD CROSSING	0	0	0	0	0	0	EACH
RETAINING WALL	0	0	0	0	0	0	EACH
SIGN	38	8	31	8	6	6	EACH
STATE BOUNDARY	0	0	0	0	0	0	EACH
TEMPORARY BARRIER	0	0	0	0	0	0	LINEAR FEET
TRAFFIC LIGHT	0	0	0	0	0	0	EACH
TUNNEL	0	0	0	0	0	0	EACH
TURNOUT	0	0	0	0	0	0	LINEAR FEET

Notice: Culverts and drop inlets were marked by NPS and inventoried by RIP in Cycle 4, therefore the culvert and drop inlet count above includes those on ARAN-driven routes, Manually Rated Routes and in Paved Parking Areas.

Data Collected 3/25/2007

CAHA: ROUTE MAINTENANCE FEATURES SUMMARY

FEATURE	ROUTE 0204 BI RD OREGON INLET CAMPGROUND ENTRANCE ROAD	ROUTE 0204A BI RD OREGON INLET CAMPGROUND LOOP A	ROUTE 0204B BI RD OREGON INLET CAMPGROUND LOOP B	ROUTE 0204C BI RD OREGON INLET CAMPGROUND LOOP C	ROUTE 0210 BI RD PEA ISLAND DAY USE ROAD	ROUTE 0215 BI RD SALVO DAY USE ACCESS	UNIT
BARRIER	58	0	0	0	0	0	LINEAR FEET
BOLLARD	58	0	0	0	0	0	LINEAR FEET
BRIDGE	0	0	0	0	0	0	EACH
CABLE	0	0	0	0	0	0	LINEAR FEET
CATTLE GUARD	0	0	0	0	0	0	EACH
CULVERT	0	0	0	0	0	0	EACH
CURB	132	0	0	0	111	280	LINEAR FEET
DROP INLET	0	0	0	0	0	0	EACH
FIRE HYDRANT	0	0	0	0	0	0	EACH
GATE	0	0	0	0	0	0	EACH
GUARD/GUIDE RAIL	0	0	0	0	0	0	LINEAR FEET
GUARD/GUIDE WALL	58	0	0	0	0	0	LINEAR FEET
INTERSECTION	8	4	8	4	3	20	EACH
LOW WATER CROSSING	0	0	0	0	0	0	EACH
LOW WATER CROSSING	0	0	0	0	0	0	LINEAR FEET
MILE MARKER	0	0	0	0	0	0	EACH
OVERHEAD SIGN	0	0	0	0	0	0	EACH
OVERPASS	0	0	0	0	0	0	EACH
PARK BOUNDARY	0	0	0	0	0	0	EACH
PAVED DITCH	0	0	0	0	0	0	LINEAR FEET
PULLOUT	0	0	0	0	0	0	EACH
RAILROAD CROSSING	0	0	0	0	0	0	EACH
RETAINING WALL	0	0	0	0	0	0	EACH
SIGN	16	1	5	1	2	6	EACH
STATE BOUNDARY	0	0	0	0	0	0	EACH
TEMPORARY BARRIER	0	0	0	0	0	0	LINEAR FEET
TRAFFIC LIGHT	0	0	0	0	0	0	EACH
TUNNEL	0	0	0	0	0	0	EACH
TURNOUT	0	0	0	0	0	0	LINEAR FEET

CAHA: ROUTE MAINTENANCE FEATURES SUMMARY

FEATURE	ROUTE 0225 HI RD CAPE POINT CAMPGROUND PERIMETER LOOP ROAD	ROUTE 0225A HI RD CAPE POINT CAMPGROUND CROSSOVER A	ROUTE 0225B HI RD CAPE POINT CAMPGROUND CROSSOVER B	ROUTE 0225C HI RD CAPE POINT CAMPGROUND CROSSOVER C	ROUTE 0225D HI RD CAPE POINT CAMPGROUND CROSSOVER D	ROUTE 0225E HI RD CAPE POINT CAMPGROUND CROSSOVER E	UNIT
BARRIER	143	0	0	0	0	0	LINEAR FEET
BOLLARD	143	0	0	0	0	0	LINEAR FEET
BRIDGE	0	0	0	0	0	0	EACH
CABLE	0	0	0	0	0	0	LINEAR FEET
CATTLE GUARD	0	0	0	0	0	0	EACH
CULVERT	1	0	0	0	0	0	EACH
CURB	750	0	0	0	0	0	LINEAR FEET
DROP INLET	0	0	0	0	0	0	EACH
FIRE HYDRANT	0	0	0	0	0	0	EACH
GATE	1	0	0	0	0	0	EACH
GUARD/GUIDE RAIL	0	0	0	0	0	0	LINEAR FEET
GUARD/GUIDE WALL	143	0	0	0	0	0	LINEAR FEET
INTERSECTION	26	4	4	4	4	4	EACH
LOW WATER CROSSING	0	0	0	0	0	0	EACH
LOW WATER CROSSING	0	0	0	0	0	0	LINEAR FEET
MILE MARKER	0	0	0	0	0	0	EACH
OVERHEAD SIGN	0	0	0	0	0	0	EACH
OVERPASS	0	0	0	0	0	0	EACH
PARK BOUNDARY	0	0	0	0	0	0	EACH
PAVED DITCH	0	0	0	0	0	0	LINEAR FEET
PULLOUT	3	0	0	0	0	0	EACH
RAILROAD CROSSING	0	0	0	0	0	0	EACH
RETAINING WALL	0	0	0	0	0	0	EACH
SIGN	10	0	0	0	0	0	EACH
STATE BOUNDARY	0	0	0	0	0	0	EACH
TEMPORARY BARRIER	0	0	0	0	0	0	LINEAR FEET
TRAFFIC LIGHT	0	0	0	0	0	0	EACH
TUNNEL	0	0	0	0	0	0	EACH
TURNOUT	0	0	0	0	0	0	LINEAR FEET

CAHA: ROUTE MAINTENANCE FEATURES SUMMARY

FEATURE	ROUTE 0225F HI RD CAPE POINT CAMPGROUND CROSSOVER F	ROUTE 0225G HI RD CAPE POINT CAMPGROUND CROSSOVER G	ROUTE 0225H HI RD CAPE POINT CAMPGROUND CROSSOVER H	ROUTE 02251 HI RD CAPE POINT CAMPGROUND CROSSOVER I	ROUTE 0225J HI RD CAPE POINT CAMPGROUND CROSSOVER J	ROUTE 0227 HI RD FRISCO CAMPGROUND PERIMETER LOOP ROAD	UNIT
BARRIER	0	0	0	0	0	79	LINEAR FEET
BOLLARD	0	0	0	0	0	79	LINEAR FEET
BRIDGE	0	0	0	0	0	0	EACH
CABLE	0	0	0	0	0	0	LINEAR FEET
CATTLE GUARD	0	0	0	0	0	0	EACH
CULVERT	0	0	0	0	0	0	EACH
CURB	0	0	0	0	0	1,024	LINEAR FEET
DROP INLET	0	0	0	0	0	0	EACH
FIRE HYDRANT	0	0	0	0	0	0	EACH
GATE	0	0	0	0	0	1	EACH
GUARD/GUIDE RAIL	0	0	0	0	0	0	LINEAR FEET
GUARD/GUIDE WALL	0	0	0	0	0	79	LINEAR FEET
INTERSECTION	4	4	4	4	4	20	EACH
LOW WATER CROSSING	0	0	0	0	0	0	EACH
LOW WATER CROSSING	0	0	0	0	0	0	LINEAR FEET
MILE MARKER	0	0	0	0	0	0	EACH
OVERHEAD SIGN	0	0	0	0	0	0	EACH
OVERPASS	0	0	0	0	0	0	EACH
PARK BOUNDARY	0	0	0	0	0	0	EACH
PAVED DITCH	0	0	0	0	0	0	LINEAR FEET
PULLOUT	0	0	0	0	0	4	EACH
RAILROAD CROSSING	0	0	0	0	0	0	EACH
RETAINING WALL	0	0	0	0	0	0	EACH
SIGN	0	0	0	0	0	12	EACH
STATE BOUNDARY	0	0	0	0	0	0	EACH
TEMPORARY BARRIER	0	0	0	0	0	0	LINEAR FEET
TRAFFIC LIGHT	0	0	0	0	0	0	EACH
TUNNEL	0	0	0	0	0	0	EACH
TURNOUT	0	0	0	0	0	0	LINEAR FEET

Notice: Culverts and drop inlets were marked by NPS and inventoried by RIP in Cycle 4, therefore the culvert and drop inlet count above includes those on ARAN-driven routes, Manually Rated Routes and in Paved Parking Areas.

CAHA: ROUTE MAINTENANCE FEATURES SUMMARY

FEATURE	ROUTE 0227A HI RD FRISCO CAMPGROUND CROSSOVER A	ROUTE 0227B HI RD FRISCO CAMPGROUND CROSSOVER B	ROUTE 0227C HI RD FRISCO CAMPGROUND CROSSOVER C	ROUTE 0227D HI RD FRISCO CAMPGROUND CROSSOVER D	ROUTE 0227E HI RD FRISCO CAMPGROUND CROSSOVER E	ROUTE 0227F HI RD FRISCO CAMPGROUND CROSSOVER F	UNIT
BARRIER	0	0	0	0	0	0	LINEAR FEET
BOLLARD	0	0	0	0	0	0	LINEAR FEET
BRIDGE	0	0	0	0	0	0	EACH
CABLE	0	0	0	0	0	0	LINEAR FEET
CATTLE GUARD	0	0	0	0	0	0	EACH
CULVERT	0	0	0	0	0	0	EACH
CURB	560	375	438	359	312	565	LINEAR FEET
DROP INLET	0	0	0	0	0	0	EACH
FIRE HYDRANT	0	0	0	0	0	0	EACH
GATE	0	0	0	0	0	0	EACH
GUARD/GUIDE RAIL	0	0	0	0	0	0	LINEAR FEET
GUARD/GUIDE WALL	0	0	0	0	0	0	LINEAR FEET
INTERSECTION	5	6	5	4	5	4	EACH
LOW WATER CROSSING	0	0	0	0	0	0	EACH
LOW WATER CROSSING	0	0	0	0	0	0	LINEAR FEET
MILE MARKER	0	0	0	0	0	0	EACH
OVERHEAD SIGN	0	0	0	0	0	0	EACH
OVERPASS	0	0	0	0	0	0	EACH
PARK BOUNDARY	0	0	0	0	0	0	EACH
PAVED DITCH	0	0	0	0	0	0	LINEAR FEET
PULLOUT	0	1	0	0	0	1	EACH
RAILROAD CROSSING	0	0	0	0	0	0	EACH
RETAINING WALL	0	0	0	0	0	0	EACH
SIGN	2	1	1	1	0	1	EACH
STATE BOUNDARY	0	0	0	0	0	0	EACH
TEMPORARY BARRIER	0	0	0	0	0	0	LINEAR FEET
TRAFFIC LIGHT	0	0	0	0	0	0	EACH
TUNNEL	0	0	0	0	0	0	EACH
TURNOUT	0	0	0	0	0	0	LINEAR FEET

CAHA: ROUTE MAINTENANCE FEATURES SUMMARY

FEATURE	ROUTE 0234 OI RD OCRACOKE CAMPGROUND PERIMETER LOOP ROAD	ROUTE 0234A OI RD OCRACOKE CAMPGROUND CROSSOVER A	ROUTE 0234B OI RD OCRACOKE CAMPGROUND CROSSOVER B	ROUTE 0234C OI RD OCRACOKE CAMPGROUND CROSSOVER C	ROUTE 0237 OI RD RAMP 52 PARKING AREA ACCESS	ROUTE 0240 HI RD LIGHTHOUSE ACCESS ROAD	UNIT
BARRIER	0	0	0	0	21	11	LINEAR FEET
BOLLARD	0	0	0	0	21	11	LINEAR FEET
BRIDGE	0	0	0	0	0	0	EACH
CABLE	0	0	0	0	0	0	LINEAR FEET
CATTLE GUARD	0	0	0	0	0	0	EACH
CULVERT	0	0	0	0	0	0	EACH
CURB	0	0	0	0	0	0	LINEAR FEET
DROP INLET	0	0	0	0	0	0	EACH
FIRE HYDRANT	0	0	0	0	0	0	EACH
GATE	0	0	0	0	0	0	EACH
GUARD/GUIDE RAIL	0	0	0	0	0	0	LINEAR FEET
GUARD/GUIDE WALL	0	0	0	0	21	11	LINEAR FEET
INTERSECTION	13	4	4	4	3	3	EACH
LOW WATER CROSSING	0	0	0	0	0	0	EACH
LOW WATER CROSSING	0	0	0	0	0	0	LINEAR FEET
MILE MARKER	0	0	0	0	0	0	EACH
OVERHEAD SIGN	0	0	0	0	0	0	EACH
OVERPASS	0	0	0	0	0	0	EACH
PARK BOUNDARY	0	0	0	0	0	0	EACH
PAVED DITCH	0	0	0	0	0	0	LINEAR FEET
PULLOUT	0	0	0	0	0	0	EACH
RAILROAD CROSSING	0	0	0	0	0	0	EACH
RETAINING WALL	0	0	0	0	0	0	EACH
SIGN	22	4	4	4	5	5	EACH
STATE BOUNDARY	0	0	0	0	0	0	EACH
TEMPORARY BARRIER	0	0	0	0	0	0	LINEAR FEET
TRAFFIC LIGHT	0	0	0	0	0	0	EACH
TUNNEL	0	0	0	0	0	0	EACH
TURNOUT	0	0	0	0	0	0	LINEAR FEET

CAHA: ROUTE MAINTENANCE FEATURES SUMMARY

FEATURE	ROUTE 0241 OI RD OCRACOKE RESIDENCE ROAD	ROUTE 0250 HI RD OLD SITE ROAD	ROUTE 0400 BI RD PARK SERVICE ROAD	ROUTE 0401 BI RD OREGON INLET COAST GUARD ACCESS	ROUTE 0405 BI RD BODIE ISLAND SUB DISTRICT BONE YARD ROAD	ROUTE 0410 HI RD LOGGERHEAD LANE	UNIT
BARRIER	42	222	0	929	0	0	LINEAR FEET
BOLLARD	42	222	0	929	0	0	LINEAR FEET
BRIDGE	0	0	0	0	0	0	EACH
CABLE	0	0	0	0	0	0	LINEAR FEET
CATTLE GUARD	0	0	0	0	0	0	EACH
CULVERT	0	0	0	4	0	1	EACH
CURB	0	0	37	148	0	0	LINEAR FEET
DROP INLET	0	0	0	0	0	0	EACH
FIRE HYDRANT	0	1	4	0	0	6	EACH
GATE	0	0	0	1	1	2	EACH
GUARD/GUIDE RAIL	0	0	0	0	0	0	LINEAR FEET
GUARD/GUIDE WALL	42	222	0	929	0	0	LINEAR FEET
INTERSECTION	10	5	14	5	4	10	EACH
LOW WATER CROSSING	0	0	0	0	0	0	EACH
LOW WATER CROSSING	0	0	0	0	0	0	LINEAR FEET
MILE MARKER	0	0	0	0	0	0	EACH
OVERHEAD SIGN	0	0	0	0	0	0	EACH
OVERPASS	0	0	0	0	0	0	EACH
PARK BOUNDARY	0	0	0	0	0	0	EACH
PAVED DITCH	0	0	0	0	0	0	LINEAR FEET
PULLOUT	0	0	0	0	0	0	EACH
RAILROAD CROSSING	0	0	0	0	0	0	EACH
RETAINING WALL	0	0	0	0	0	0	EACH
SIGN	8	5	9	15	1	15	EACH
STATE BOUNDARY	0	0	0	0	0	0	EACH
TEMPORARY BARRIER	0	0	0	0	0	0	LINEAR FEET
TRAFFIC LIGHT	0	0	0	0	0	0	EACH
TUNNEL	0	0	0	0	0	0	EACH
TURNOUT	0	0	0	0	0	0	LINEAR FEET

CAHA: ROUTE MAINTENANCE FEATURES SUMMARY

FEATURE	ROUTE 0411 HI RD CABIN ROAD	ROUTE 0417 OI RD OCRACOKE RESIDENCE ACCESS	ROUTE 0419 HI RD NEWMAN SCHOONER ENTRANCE ROAD	ROUTE 0420 HI RD NEWMAN SCHOONER LOOP ROAD	UNIT
BARRIER	0	26	639	396	LINEAR FEET
BOLLARD	0	26	639	322	LINEAR FEET
BRIDGE	0	0	0	0	EACH
CABLE	0	0	0	0	LINEAR FEET
CATTLE GUARD	0	0	0	0	EACH
CULVERT	0	0	0	0	EACH
CURB	0	0	0	977	LINEAR FEET
DROP INLET	0	0	0	0	EACH
FIRE HYDRANT	1	1	1	5	EACH
GATE	0	0	1	0	EACH
GUARD/GUIDE RAIL	0	0	0	0	LINEAR FEET
GUARD/GUIDE WALL	0	26	639	396	LINEAR FEET
INTERSECTION	2	3	6	13	EACH
LOW WATER CROSSING	0	0	0	0	EACH
LOW WATER CROSSING	0	0	0	0	LINEAR FEET
MILE MARKER	0	0	0	0	EACH
OVERHEAD SIGN	0	0	0	0	EACH
OVERPASS	0	0	0	0	EACH
PARK BOUNDARY	0	0	0	0	EACH
PAVED DITCH	0	0	0	0	LINEAR FEET
PULLOUT	0	0	0	0	EACH
RAILROAD CROSSING	0	0	0	0	EACH
RETAINING WALL	0	0	0	0	EACH
SIGN	1	7	1	10	EACH
STATE BOUNDARY	0	0	0	0	EACH
TEMPORARY BARRIER	0	0	0	0	LINEAR FEET
TRAFFIC LIGHT	0	0	0	0	EACH
TUNNEL	0	0	0	0	EACH
TURNOUT	0	0	0	0	LINEAR FEET

Notice: Culverts and drop inlets were marked by NPS and inventoried by RIP in Cycle 4, therefore the culvert and drop inlet count above includes those on ARAN-driven routes, Manually Rated Routes and in Paved Parking Areas.

CAHA: STRUCTURE LIST

ROUTE FUNCTIONAL MILEPOST MILEPOST STRUCTURE NUMBER CLASS START END FEATURE NUMBER

No data available for this section.

Cape Hatteras National Seashore



Section 9
Park Route Maintenance Features
Road Logs

ROUTE 0010: BI RD BODIE ISLAND ENTRANCE ROAD

FROM MILEPOST	TO MILEPOST	FEATURE	SIDE	COMMENT
0.000	0.000	ROUTE BEGIN	N/A	FROM INTERSECTION WITH SR 12 AT NORTH ENTRANCE
0.000	0.000	INTERSECTION	RIGHT	NORTH PARK ENTRANCE (SR 64)
0.000	0.000	SIGN	N/A	REGULATORY, DO NOT ENTER
0.000	0.000	SIGN	N/A	REGULATORY, UNABLE TO READ FROM VIDEO
0.000	0.000	INTERSECTION	LEFT	NORTH PARK ENTRANCE (SR 64)
0.004	0.010	CURB	RIGHT	
0.010	0.010	SIGN	RIGHT	GUIDE, BIRD SANCTUARY
0.010	0.010	SIGN	RIGHT	GUIDE, TOWN WIDE SPEED LIMIT 25 UNLESS OTHERWISE POSTED
0.010	0.010	SIGN	RIGHT	REGULATORY, UNABLE TO READ FROM VIDEO
0.013	0.013	INTERSECTION	RIGHT	SR 64 SPUR
0.019	0.019	SIGN	RIGHT	REGULATORY, GRAPHIC SIGN, NO TEXT
0.019	0.019	SIGN	RIGHT	REGULATORY, WEST
0.019	0.019	SIGN	RIGHT	REGULATORY, GRAPHIC SIGN, NO TEXT
0.019	0.019	SIGN	RIGHT	REGULATORY, 64
0.019	0.019	SIGN	RIGHT	REGULATORY, 12
0.019	0.019	SIGN	RIGHT	REGULATORY, NORTH
0.029	0.049	GUARD/GUIDE WALL	RIGHT	
0.040	0.040	SIGN	RIGHT	GUIDE, ELIZABETH CITY MANTEO
0.040	0.040	SIGN	RIGHT	GUIDE, GRAPHIC SIGN, NO TEXT
0.040	0.040	SIGN	RIGHT	GUIDE, H
0.051	0.051	PARK BOUNDARY	N/A	
0.052	0.052	SIGN	LEFT	GUIDE, LEAVING CAPE HATTERAS NATIONAL SEASHORE
0.053	0.053	SIGN	RIGHT	GUIDE, WELCOME TO THE TOWN OF NAGS HEAD
0.054	0.054	SIGN	RIGHT	GUIDE, CAPE HATTERAS NATIONAL SEASHORE
0.085	0.085	INTERSECTION	RIGHT	ROUTE 0901 (BI RD WHALEBONE INFORMATION STATION ACCESS)
0.101	0.101	SIGN	RIGHT	GUIDE, NATIONAL PARK SERVICE INFORMATION CENTER FERRY INFORMATION
0.101	0.101	SIGN	RIGHT	GUIDE, HUNTER CONTACT STATION
0.103	0.103	SIGN	RIGHT	GUIDE, ROANOKE ISLAND
0.111	0.111	SIGN	RIGHT	WARNING, LANE ENDS MERGE LEFT
0.166	0.166	SIGN	RIGHT	REGULATORY, 12
0.166	0.166	SIGN	RIGHT	REGULATORY, 158
0.166	0.166	SIGN	RIGHT	REGULATORY, JCT

ROUTE 0010: BI RD BODIE ISLAND ENTRANCE ROAD

FROM MILEPOST	TO MILEPOST	FEATURE	SIDE	COMMENT
0.172	0.172	SIGN	RIGHT	WARNING, GRAPHIC SIGN, NO TEXT
0.177	0.177	SIGN	RIGHT	REGULATORY, DO NOT ENTER
0.181	0.181	INTERSECTION	RIGHT	ROUTE 0901 (BI RD WHALEBONE INFORMATION STATION ACCESS)
0.248	0.248	SIGN	RIGHT	GUIDE, HISTORIC ALBEMARLE HIGHWAY
0.272	0.272	SIGN	RIGHT	WARNING, GRAPHIC SIGN, NO TEXT
0.299	0.299	SIGN	RIGHT	GUIDE, CAPE HATTERAS LIGHTHOUSE CLIMIBING HOURS CLOSED TO CLIMBING
0.331	0.331	SIGN	RIGHT	GUIDE, PLEASE USE WALKOVERS TO PROTECT THE DUNES
0.397	0.397	SIGN	RIGHT	REGULATORY, SPEED LIMIT 55
0.490	0.490	SIGN	RIGHT	GUIDE, RODANTHE 23 SALVO 27 OCRACOKE 71
0.632	0.632	SIGN	RIGHT	GUIDE, NORTH CAROLINA FERRY SYSTEM 1-800-BY FERRY
0.632	0.632	SIGN	RIGHT	GUIDE, HATTERAS FERRY 60 CEDAR ISLAND FERRY 74
1.055	1.055	CULVERT	N/A	
1.346	1.346	CULVERT	N/A	
1.538	1.600	PULLOUT	RIGHT	
1.612	1.612	CULVERT	N/A	
1.617	1.617	CULVERT	N/A	
2.433	2.433	CULVERT	N/A	
2.493	2.493	SIGN	RIGHT	REGULATORY, UNABLE TO READ FROM VIDEO
2.889	2.889	CULVERT	N/A	
3.173	3.201	PULLOUT	RIGHT	
3.732	3.767	PULLOUT	RIGHT	
4.396	4.426	PULLOUT	RIGHT	
4.544	4.544	SIGN	RIGHT	WARNING, GRAPHIC SIGN, NO TEXT
4.599	4.599	SIGN	RIGHT	GUIDE, BODIE ISLAND MAINTENANCE SOUTH OLD OREGON INLET RD.
4.693	4.693	INTERSECTION	LEFT	ROUTE 0011 (BI RD S OLD OREGON INLET ROAD)
4.732	4.732	CULVERT	N/A	
4.810	4.810	SIGN	RIGHT	GUIDE, CAMP ONLY AT DESIGNATED CAMPGROUNDS
4.933	4.933	INTERSECTION	RIGHT	ROUTE 0402 (BI RD BODIE ISLAND WELL FIELD ACCESS)
4.940	4.940	INTERSECTION	N/A	ROUTE 5012H (HI RD STATE ROUTE 12)
4.940	4.940	ROUTE END	N/A	TO END AT ROUTE 0404 ON RIGHT BEGIN ROUTE 5012H
7.740	7.74U	KOUTE END	1N/A	TO END AT KOUTE 0404 ON KIOHT DEOLIY KOUTE 3012H

ROUTE 0011: BI RD S OLD OREGON INLET ROAD

FROM MILEPOST	TO MILEPOST	FEATURE	SIDE	COMMENT
0.000	0.000	ROUTE BEGIN	N/A	FROM ROUTE 0010 AT MP 4.69 ON LEFT
0.000	0.000	INTERSECTION	LEFT	ROUTE 0010 (BI RD BODIE ISLAND ENTRANCE ROAD)
0.000	0.000	INTERSECTION	RIGHT	ROUTE 0010 (BI RD BODIE ISLAND ENTRANCE ROAD)
0.002	0.002	SIGN	RIGHT	REGULATORY, STOP
0.002	0.002	SIGN	LEFT	REGULATORY, STOP
0.113	0.113	SIGN	RIGHT	WARNING, GRAPHIC SIGN, NO TEXT
0.129	0.129	INTERSECTION	RIGHT	ROUTE 0400 (BI RD PARK SERVICE ROAD)
0.132	0.132	CULVERT	N/A	
0.152	0.152	SIGN	LEFT	WARNING, GRAPHIC SIGN, NO TEXT
0.166	0.166	INTERSECTION	RIGHT	UNPAVED ROUTE (BEACH PARKING)
0.168	0.168	SIGN	RIGHT	GUIDE, CAPE HATTERAS NATIONAL SEASHORE
0.177	0.177	SIGN	RIGHT	GUIDE, WELCOME TO THE TOWN OF NAGS HEAD
0.180	0.180	INTERSECTION	N/A	ROUTE 0011 (BI RD S OLD OREGON INLET ROAD)
0.180	0.180	SIGN	RIGHT	GUIDE, THIS AREA OBSERVED BY COMMUNITY WATCH CITIZENS
0.180	0.180	SIGN	RIGHT	GUIDE, UNABLE TO READ FROM VIDEO
0.180	0.180	ROUTE END	N/A	TO JUST PAST ROUTE 0400 AT SIGN FOR HATTERAS SUBDIVISION

ROUTE 0012: HI RD LIGHTHOUSE ROAD

FROM MILEPOST	TO MILEPOST	FEATURE	SIDE	COMMENT
0.000	0.000	ROUTE BEGIN	N/A	FROM 5012H AT MP 42.02 ON LEFT
0.000	0.000	SIGN	RIGHT	REGULATORY, STOP
0.000	0.000	INTERSECTION	LEFT	ROUTE 5012H (HI RD STATE ROUTE 12)
0.000	0.000	INTERSECTION	RIGHT	ROUTE 5012H (HI RD STATE ROUTE 12)
0.002	0.002	SIGN	LEFT	REGULATORY, STOP
0.004	0.004	SIGN	LEFT	REGULATORY, GRAPHIC SIGN, NO TEXT
0.004	0.008	CURB	RIGHT	
0.004	0.014	CURB	LEFT	
0.012	0.012	INTERSECTION	RIGHT	ROUTE 0012 (HI RD LIGHTHOUSE ROAD) SPUR
0.050	0.050	SIGN	RIGHT	WARNING, GRAPHIC SIGN, NO TEXT
0.124	0.124	CULVERT	N/A	
0.145	0.145	SIGN	RIGHT	REGULATORY, SPEED LIMIT 35
0.348	0.348	FIRE HYDRANT	RIGHT	
0.352	0.352	INTERSECTION	RIGHT	PAVED ROUTE (FLOWERS RIDGE ROAD)
0.357	0.357	SIGN	RIGHT	GUIDE, FLOWERS RIDGE
0.357	0.357	SIGN	LEFT	GUIDE, FLOWERS RIDGE
0.543	0.567	GUARD/GUIDE WALL	LEFT	
0.543	0.567	PULLOUT	LEFT	
0.693	0.693	SIGN	RIGHT	REGULATORY, SPEED LIMIT 25
0.730	0.730	SIGN	RIGHT	WARNING, GRAPHIC SIGN, NO TEXT
0.741	0.741	SIGN	RIGHT	REGULATORY, SPEED LIMIT 35
0.770	0.770	SIGN	RIGHT	GUIDE, CAPE HATTERAS
0.770	0.770	SIGN	RIGHT	GUIDE, LIGHTHOUSE BEACH PARKING OLD LIGHTHOUSE SITE
0.804	0.804	INTERSECTION	LEFT	ROUTE 0250 (HI RD OLD SITE ROAD)
0.839	0.839	SIGN	RIGHT	GUIDE, BEACH PARKING OLD LIGHTHOUSE SITE
0.958	0.958	SIGN	RIGHT	WARNING, GRAPHIC SIGN, NO TEXT
0.991	0.991	SIGN	RIGHT	GUIDE, LIGHTHOUSE VISITOR CENTER PICNIC AREA
1.026	1.026	INTERSECTION	LEFT	ROUTE 0240 (HI RD LIGHTHOUSE ACCESS ROAD)
1.070	1.070	INTERSECTION	RIGHT	ROUTE 0917 (HI RD BUXTON WOODS TRAILHEAD PARKING)
1.107	1.143	GUARD/GUIDE WALL	RIGHT	
1.227	1.227	SIGN	RIGHT	GUIDE, MAINTENANCE AREA
1.251	1.251	SIGN	RIGHT	REGULATORY, SPEED LIMIT 25
1.279	1.279	INTERSECTION	RIGHT	ROUTE 0410 (HI RD LOGGERHEAD LANE)

ROUTE 0012: HI RD LIGHTHOUSE ROAD

FROM MILEPOST	TO MILEPOST	FEATURE	SIDE	COMMENT
1.289	1.289	SIGN	RIGHT	GUIDE, LOGGERHEAD
1.290	1.290	SIGN	LEFT	GUIDE, LOGGERHEAD
1.315	1.315	SIGN	RIGHT	REGULATORY, REDUCED SPEED AHEAD
1.324	1.324	SIGN	RIGHT	REGULATORY, SPEED LIMIT 35
1.364	1.364	SIGN	RIGHT	GUIDE, MAINTENANCE AREA
1.474	1.474	INTERSECTION	LEFT	ROUTE 0919 (HI RD BUXTON WOODS DUMP STATION)
1.491	1.491	INTERSECTION	LEFT	ROUTE 0919 (HI RD BUXTON WOODS DUMP STATION)
1.508	1.508	SIGN	RIGHT	GUIDE, WWII BRITISH SAILOR CEMETERY
1.519	1.519	INTERSECTION	RIGHT	ROUTE 0279 (HI RD BRITISH CEMETERY ACCESS)
1.524	1.524	INTERSECTION	LEFT	ROUTE 0919 (HI RD BUXTON WOODS DUMP STATION)
1.533	1.533	SIGN	RIGHT	GUIDE, GRAPHIC SIGN, NO TEXT
1.559	1.559	SIGN	RIGHT	GUIDE, WWII BRITISH SAILOR CEMETERY
1.642	1.642	INTERSECTION	RIGHT	ROUTE 0920 (HI RD CAPE HATTERAS RANGER STATION PARKING)
1.878	1.878	CULVERT	N/A	
1.908	1.908	INTERSECTION	LEFT	ROUTE 0418 (HI RD LORAN STATION ROAD)
2.267	2.267	SIGN	RIGHT	REGULATORY, SPEED LIMIT 35
2.291	2.291	SIGN	RIGHT	GUIDE, CAMPGROUND CAMPGROUND CLOSED
2.333	2.340	GUARD/GUIDE WALL	RIGHT	
2.341	2.341	INTERSECTION	RIGHT	ROUTE 0225 (HI RD CAPE POINT CAMPGROUND PERIMETER LOOP ROAD)
2.348	2.352	GUARD/GUIDE WALL	RIGHT	
2.395	2.395	INTERSECTION	LEFT	ROUTE 0939 (HI RD FISH CLEANING STATION PARKING)
2.397	2.397	SIGN	RIGHT	GUIDE, DRIVING ON DUNES AND VEGETATION PROHIBITED BEACH MAY BE IMPASSABLE AT TIMES OF HIGH TIDE 4 WHEEL DRI
2.397	2.397	SIGN	RIGHT	REGULATORY, UNABLE TO READ FROM VIDEO
2.406	2.411	GUARD/GUIDE WALL	RIGHT	
2.414	2.414	INTERSECTION	RIGHT	ROUTE 0257 (HI RMP RAMP 43)
2.527	2.527	SIGN	RIGHT	REGULATORY, SPEED LIMIT 25
2.558	2.560	GUARD/GUIDE WALL	RIGHT	
2.560	2.560	INTERSECTION	N/A	ROUTE 0921 (HI RD RAMP 43 PARKING)
2.560	2.560	INTERSECTION	RIGHT	ROUTE 0257 (HI RMP RAMP 43)
2.560	2.560	SIGN	LEFT	GUIDE, GRAPHIC SIGN, NO TEXT
2.560	2.560	ROUTE END	N/A	TO END AT ROUTE 0921

ROUTE 0014: HI RD FRISCO CAMPGROUND ACCESS / BILLY MITCHELL ROA

FROM MILEPOST	TO MILEPOST	FEATURE	SIDE	COMMENT
0.000	0.000	ROUTE BEGIN	N/A	FROM ROUTE 5012H AT MP 53.426 ON LEFT
0.000	0.000	INTERSECTION	LEFT	ROUTE 5012H (HI RD STATE ROUTE 12)
0.000	0.000	INTERSECTION	RIGHT	ROUTE 5012H (HI RD STATE ROUTE 12)
0.000	0.000	SIGN	RIGHT	REGULATORY, STOP
0.076	0.076	SIGN	RIGHT	WARNING, GRAPHIC SIGN, NO TEXT
0.143	0.143	INTERSECTION	RIGHT	ROUTE 0949 (HI RD FRISCO AIRPORT TERMINAL PARKING)
0.152	0.160	CURB	RIGHT	
0.162	0.162	INTERSECTION	RIGHT	ROUTE 0949 (HI RD FRISCO AIRPORT TERMINAL PARKING)
0.165	0.188	GUARD/GUIDE WALL	RIGHT	
0.199	0.199	SIGN	RIGHT	GUIDE, GRAPHIC SIGN, NO TEXT
0.212	0.212	SIGN	RIGHT	GUIDE, GRAPHIC SIGN, NO TEXT
0.237	0.237	SIGN	RIGHT	GUIDE, GRAPHIC SIGN, NO TEXT
0.381	0.385	CURB	RIGHT	
0.386	0.386	INTERSECTION	RIGHT	ROUTE 0940 (HI RD FRISCO AIRSTRIP REFUELING PARKING)
0.391	0.399	CURB	RIGHT	
0.400	0.400	INTERSECTION	RIGHT	ROUTE 0940 (HI RD FRISCO AIRSTRIP REFUELING PARKING)
0.405	0.409	CURB	RIGHT	
0.527	0.527	SIGN	RIGHT	REGULATORY, SPEED LIMIT 35
0.847	0.847	SIGN	RIGHT	REGULATORY, REDUCED SPEED AHEAD
0.943	0.943	SIGN	RIGHT	REGULATORY, SPEED LIMIT 15
1.006	1.006	INTERSECTION	RIGHT	ROUTE 0948 (HI RD RAMP 49 PARKING)
1.052	1.052	INTERSECTION	RIGHT	ROUTE 0260 (HI RMP RAMP 49)
1.060	1.060	INTERSECTION	N/A	ROUTE 0227 (HI RD FRISCO CAMPGROUND PERIMETER LOOP ROAD)
1.060	1.060	ROUTE END	N/A	TO ROUTE 0227

ROUTE 0201: BI RD COQUINA BEACH ACCESS

FROM MILEPOST	TO MILEPOST	FEATURE	SIDE	COMMENT
0.000	0.000	ROUTE BEGIN	N/A	FROM ROUTE 5012H AT MP 0.93 ON LEFT (ACROSS FROM ROUTE 0202)
0.000	0.000	INTERSECTION	LEFT	ROUTE 5012H (HI RD STATE ROUTE 12)
0.000	0.000	INTERSECTION	RIGHT	ROUTE 5012H (HI RD STATE ROUTE 12)
0.002	0.002	SIGN	RIGHT	REGULATORY, STOP
0.013	0.013	SIGN	LEFT	REGULATORY, NO PARKING BETWEEN SIGNS
0.014	0.014	SIGN	RIGHT	REGULATORY, NO PARKING BETWEEN SIGNS
0.026	0.026	INTERSECTION	RIGHT	UNPAVED ROUTE (BEACH ACCESS)
0.034	0.045	GUARD/GUIDE WALL	RIGHT	
0.048	0.048	INTERSECTION	RIGHT	ROUTE 0944AZ (BI RD COQUINA BEACH PARKING A)
0.054	0.054	SIGN	RIGHT	GUIDE, GRAPHIC SIGN, NO TEXT
0.054	0.054	SIGN	RIGHT	GUIDE, BEACH ACCESS BATH HOUSE RV & BUS PARKING
0.075	0.075	INTERSECTION	RIGHT	ROUTE 0944AZ (BI RD COQUINA BEACH PARKING A)
0.105	0.105	INTERSECTION	RIGHT	ROUTE 0944AZ (BI RD COQUINA BEACH PARKING A)
0.127	0.127	SIGN	RIGHT	GUIDE, RV & BUS PARKING PICNIC AREA
0.132	0.132	INTERSECTION	RIGHT	ROUTE 0944BZ (BI RD COQUINA BEACH PARKING B)
0.171	0.171	INTERSECTION	RIGHT	ROUTE 0944BZ (BI RD COQUINA BEACH PARKING B)
0.200	0.200	INTERSECTION	RIGHT	ROUTE 0944BZ (BI RD COQUINA BEACH PARKING B)
0.220	0.220	INTERSECTION	N/A	ROUTE 0944CZ (BI RD COQUINA BEACH PARKING C)
0.220	0.220	ROUTE END	N/A	TO END AT ROUTE 0944C

ROUTE 0202: BI RD BAY DRIVE

FROM MILEPOST	TO MILEPOST	FEATURE	SIDE	COMMENT
0.000	0.000	ROUTE BEGIN	N/A	FROM ROUTE 5012H AT MP 0.93 ON RIGHT (ACROSS FROM ROUTE 0201)
0.000	0.000	INTERSECTION	LEFT	ROUTE 5012H (HI RD STATE ROUTE 12)
0.000	0.000	INTERSECTION	RIGHT	ROUTE 5012H (HI RD STATE ROUTE 12)
0.002	0.002	SIGN	RIGHT	REGULATORY, STOP
0.055	0.055	SIGN	RIGHT	REGULATORY, SPEED LIMIT 25
0.732	0.732	INTERSECTION	RIGHT	ROUTE 0405 (BI RD BODIE ISLAND SUB DISTRICT BONE YARD ROAD)
0.838	0.838	SIGN	RIGHT	REGULATORY, SPEED LIMIT 25
0.870	0.870	INTERSECTION	LEFT	ROUTE 0202 (BI RD BAY DRIVE)
0.887	0.887	SIGN	LEFT	REGULATORY, ONE WAY
0.905	0.905	SIGN	RIGHT	GUIDE, BODIE ISLAND VISITOR CENTER OPEN 9:00 TO 5:00 P.M
1.028	1.028	SIGN	LEFT	REGULATORY, ONE WAY
1.029	1.029	INTERSECTION	RIGHT	UNPAVED ROUTE
1.076	1.076	INTERSECTION	RIGHT	ROUTE 0903AZ (BI RD BODIE ISLAND LIGHTHOUSE PARKING AREA A)
1.079	1.104	CURB	RIGHT	
1.106	1.106	INTERSECTION	RIGHT	ROUTE 0903AZ (BI RD BODIE ISLAND LIGHTHOUSE PARKING AREA A)
1.112	1.130	CURB	RIGHT	
1.134	1.134	INTERSECTION	RIGHT	ROUTE 0903BZ (BI RD BODIE ISLAND LIGHTHOUSE PARKING AREA B)
1.138	1.164	CURB	RIGHT	
1.168	1.168	INTERSECTION	RIGHT	ROUTE 0903BZ (BI RD BODIE ISLAND LIGHTHOUSE PARKING AREA B)
1.208	1.208	INTERSECTION	LEFT	ROUTE 0202 (BI RD BAY DRIVE)
1.208	1.208	INTERSECTION	RIGHT	ROUTE 0202 (BI RD BAY DRIVE)
1.210	1.210	ROUTE END	N/A	TO END OF LOOP

ROUTE 0204: BI RD OREGON INLET CAMPGROUND ENTRANCE ROAD

FROM MILEPOST	TO MILEPOST	FEATURE	SIDE	COMMENT
0.000	0.000	ROUTE BEGIN	N/A	FROM ROUTE 5012H AT MP 3.04 ON LEFT
0.000	0.000	INTERSECTION	LEFT	ROUTE 5012H (HI RD STATE ROUTE 12)
0.000	0.000	INTERSECTION	RIGHT	ROUTE 5012H (HI RD STATE ROUTE 12)
0.000	0.000	SIGN	RIGHT	REGULATORY, STOP
0.003	0.018	CURB	LEFT	
0.020	0.020	INTERSECTION	LEFT	ROUTE 0204 (BI RD OREGON INLET CAMPGROUND ENTRANCE ROAD)
0.023	0.023	SIGN	RIGHT	GUIDE, NATIONAL PARK SERVICE
0.023	0.023	SIGN	RIGHT	GUIDE, OREGON INLET CAMPGROUND CAPE HATTERAS NATIONAL SEASHORE
0.023	0.033	CURB	LEFT	
0.025	0.025	SIGN	RIGHT	REGULATORY, FOR USE BY REGISTERED CAMPERS ONLY
0.025	0.025	SIGN	LEFT	GUIDE, VISITORS & CAMPERS PLEASE REGISTER
0.025	0.025	SIGN	RIGHT	REGULATORY, SPEED LIMIT 15
0.025	0.025	SIGN	RIGHT	GUIDE, CAMPGROUND CLOSED
0.025	0.025	SIGN	RIGHT	REGULATORY, CAUTION SPEED BUMP
0.026	0.026	SIGN	RIGHT	GUIDE, CHECK OUT WHEN BREAKING CAMP
0.027	0.038	GUARD/GUIDE WALL	RIGHT	
0.045	0.045	SIGN	RIGHT	REGULATORY, DO NOT ENTER
0.047	0.047	INTERSECTION	LEFT	ROUTE 0204A (BI RD OREGON INLET CAMPGROUND LOOP A)
0.050	0.050	INTERSECTION	RIGHT	ROUTE 0957 (BI RD OREGAN INLET CAMPGROUND ENTRANCE STATION PARKING)
0.064	0.064	SIGN	RIGHT	GUIDE, GRAPHIC SIGN, NO TEXT
0.064	0.064	SIGN	RIGHT	REGULATORY, NO PARKING ANY TIME
0.075	0.075	SIGN	RIGHT	GUIDE, LEASH PETS
0.075	0.075	SIGN	RIGHT	REGULATORY, FOR USE BY REGISTERED CAMPERS ONLY
0.080	0.080	INTERSECTION	N/A	ROUTE 0204B (BI RD OREGON INLET CAMPGROUND LOOP B)
0.080	0.080	SIGN	RIGHT	REGULATORY, ONE WAY
0.080	0.080	SIGN	LEFT	GUIDE, A
0.080	0.080	INTERSECTION	RIGHT	ROUTE 0204B (BI RD OREGON INLET CAMPGROUND LOOP B)
0.080	0.080	INTERSECTION	LEFT	ROUTE 0204A (BI RD OREGON INLET CAMPGROUND LOOP A)
0.080	0.080	ROUTE END	N/A	TO END AT ROUTE 0204A ON LEFT AND ROUTE 0204B AHEAD
· · · · · · · · · · · · · · · · · · ·	·			

ROUTE 0204A: BI RD OREGON INLET CAMPGROUND LOOP A

FROM MILEPOST	TO MILEPOST	FEATURE	SIDE	COMMENT
0.000	0.000	ROUTE BEGIN	N/A	FROM END OF ROUTE 0204 AT MP 0.08 ON LEFT
0.000	0.000	INTERSECTION	LEFT	ROUTE 0204 (BI RD OREGON INLET CAMPGROUND ENTRANCE ROAD)
0.000	0.000	INTERSECTION	RIGHT	ROUTE 0204B (BI RD OREGON INLET CAMPGROUND LOOP B)
0.209	0.209	SIGN	RIGHT	REGULATORY, STOP
0.220	0.220	INTERSECTION	LEFT	ROUTE 0204 (BI RD OREGON INLET CAMPGROUND ENTRANCE ROAD)
0.220	0.220	INTERSECTION	RIGHT	ROUTE 0204 (BI RD OREGON INLET CAMPGROUND ENTRANCE ROAD)
0.220	0.220	ROUTE END	N/A	TO ROUTE 0204 AT MP 0.05 ON LEFT

ROUTE 0204B: BI RD OREGON INLET CAMPGROUND LOOP B

FROM MILEPOST	TO MILEPOST	FEATURE	SIDE	COMMENT
0.000	0.000	ROUTE BEGIN	N/A	FROM END OF ROUTE 0204 (AHEAD)
0.000	0.000	INTERSECTION	N/A	ROUTE 0204 (BI RD OREGON INLET CAMPGROUND ENTRANCE ROAD)
0.000	0.000	INTERSECTION	LEFT	ROUTE 0204A (BI RD OREGON INLET CAMPGROUND LOOP A)
0.000	0.000	INTERSECTION	RIGHT	ROUTE 0204B (BI RD OREGON INLET CAMPGROUND LOOP B)
0.007	0.007	SIGN	RIGHT	GUIDE, B-C
0.007	0.007	SIGN	RIGHT	WARNING, SLOW CHILDREN
0.126	0.126	SIGN	RIGHT	GUIDE, B
0.126	0.126	SIGN	RIGHT	REGULATORY, SPEED LIMIT 15
0.131	0.131	INTERSECTION	LEFT	ROUTE 0204C (BI RD OREGON INLET CAMPGROUND LOOP C)
0.196	0.196	INTERSECTION	LEFT	ROUTE 0204C (BI RD OREGON INLET CAMPGROUND LOOP C)
0.308	0.308	SIGN	RIGHT	REGULATORY, STOP
0.310	0.310	INTERSECTION	LEFT	ROUTE 0204 (BI RD OREGON INLET CAMPGROUND ENTRANCE ROAD)
0.310	0.310	INTERSECTION	N/A	ROUTE 0204A (BI RD OREGON INLET CAMPGROUND LOOP A)
0.310	0.310	INTERSECTION	RIGHT	ROUTE 0204B (BI RD OREGON INLET CAMPGROUND LOOP B)
0.310	0.310	ROUTE END	N/A	TO ROUTE 0204 AT MP 0.08 ON RIGHT

ROUTE 0204C: BI RD OREGON INLET CAMPGROUND LOOP C

FROM MILEDOST	TO		CIDE	COMMENT
MILEPOST	MILEPOST	FEATURE	SIDE	COMMENT
0.000	0.000	ROUTE BEGIN	N/A	FROM ROUTE 0204B AT MP 0.13 ON LEFT
0.000	0.000	INTERSECTION	N/A	ROUTE 0204C (BI RD OREGON INLET CAMPGROUND LOOP C)
0.000	0.000	INTERSECTION	RIGHT	ROUTE 0204B (BI RD OREGON INLET CAMPGROUND LOOP B)
0.007	0.007	SIGN	LEFT	GUIDE, C
0.240	0.240	INTERSECTION	N/A	ROUTE 0204B (BI RD OREGON INLET CAMPGROUND LOOP B)
0.240	0.240	INTERSECTION	RIGHT	ROUTE 0204B (BI RD OREGON INLET CAMPGROUND LOOP B)
0.240	0.240	ROUTE END	N/A	TO ROUTE 0204B AT MP 0.20 ON LEFT

ROUTE 0210: BI RD PEA ISLAND DAY USE ROAD

FROM	TO			
MILEPOST	MILEPOST	FEATURE	SIDE	COMMENT
0.000	0.000	ROUTE BEGIN	N/A	FROM ROUTE 5012H AT MP 6.3 ON LEFT
0.000	0.000	INTERSECTION	LEFT	ROUTE 5012H (HI RD STATE ROUTE 12)
0.000	0.000	INTERSECTION	RIGHT	ROUTE 5012H (HI RD STATE ROUTE 12)
0.002	0.002	SIGN	RIGHT	REGULATORY, STOP
0.004	0.023	CURB	LEFT	
0.006	0.008	CURB	RIGHT	
0.008	0.008	INTERSECTION	RIGHT	ROUTE 0210 (BI RD PEA ISLAND DAY USE ROAD) SPUR
0.034	0.034	SIGN	RIGHT	REGULATORY, NO PETS
0.230	0.230	ROUTE END	N/A	TO END

ROUTE 0215: BI RD SALVO DAY USE ACCESS

FROM MILEPOST	TO MILEPOST	FEATURE	SIDE	COMMENT
0.000	0.000	ROUTE BEGIN	N/A	FROM ROUTE 5012H AT MP 23.33 ON RIGHT
0.000	0.000	INTERSECTION	LEFT	ROUTE 5012H (HI RD STATE ROUTE 12)
0.000	0.000	INTERSECTION	RIGHT	ROUTE 5012H (HI RD STATE ROUTE 12)
0.000	0.000	SIGN	RIGHT	REGULATORY, STOP
0.002	0.002	SIGN	LEFT	REGULATORY, STOP
0.003	0.010	CURB	RIGHT	
0.005	0.020	CURB	LEFT	
0.012	0.012	INTERSECTION	RIGHT	ROUTE 0215 (BI RD SALVO DAY USE ACCESS) SPUR
0.036	0.043	CURB	LEFT	
0.037	0.037	SIGN	RIGHT	GUIDE, NO CAMPING
0.037	0.037	SIGN	RIGHT	GUIDE, PETS ON LEASH
0.037	0.037	SIGN	RIGHT	GUIDE, CIVIL WAR MARKER DAY USE AREA
0.052	0.052	INTERSECTION	LEFT	ROUTE 0961AZ (BI RD SALVO DAY USE PARKING A)
0.079	0.091	CURB	RIGHT	
0.082	0.083	CURB	LEFT	
.086	0.086	INTERSECTION	LEFT	ROUTE 0215A (BI RD SALVO DAY USE ACCESS ROAD A)
0.088	0.088	INTERSECTION	LEFT	ROUTE 0215A (BI RD SALVO DAY USE ACCESS ROAD A)
0.331	0.336	CURB	LEFT	
0.338	0.338	INTERSECTION	LEFT	ROUTE 0215 (BI RD SALVO DAY USE ACCESS)
).344	0.344	SIGN	LEFT	REGULATORY, DO NOT ENTER
0.362	0.362	INTERSECTION	RIGHT	ROUTE 0961BZ (BI RD SALVO DAY USE PARKING B)
).376	0.376	INTERSECTION	LEFT	ROUTE 0961CZ (BI RD SALVO DAY USE PARKING C)
0.402	0.402	INTERSECTION	RIGHT	ROUTE 0961DZ (BI RD SALVO DAY USE PARKING D)
).455	0.455	INTERSECTION	LEFT	ROUTE 0961EZ (BI RD SALVO DAY USE PARKING E)
).461	0.461	INTERSECTION	RIGHT	ROUTE 0961FZ (BI RD SALVO DAY USE PARKING F)
).488	0.488	INTERSECTION	RIGHT	ROUTE 0961GZ (BI RD SALVO DAY USE PARKING G)
0.542	0.542	INTERSECTION	RIGHT	ROUTE 0961HZ (BI RD SALVO DAY USE PARKING H)
0.580	0.580	INTERSECTION	LEFT	ROUTE 0961IZ (BI RD SALVO DAY USE PARKING I)
.588	0.588	INTERSECTION	RIGHT	ROUTE 0961JZ (BI RD SALVO DAY USE PARKING J)
0.648	0.648	INTERSECTION	LEFT	ROUTE 0961KZ (BI RD SALVO DAY USE PARKING K)
).688	0.688	INTERSECTION	RIGHT	ROUTE 0961LZ (BI RD SALVO DAY USE PARKING L)
).744	0.750	CURB	RIGHT	
0.750	0.750	INTERSECTION	LEFT	ROUTE 0215 (BI RD SALVO DAY USE ACCESS)

ROUTE 0215: BI RD SALVO DAY USE ACCESS

FROM TO

MILEPOST	MILEPOST	FEATURE	SIDE	COMMENT
0.750	0.750	INTERSECTION	RIGHT	ROUTE 0215 (BI RD SALVO DAY USE ACCESS)
0.750	0.750	ROUTE END	N/A	TO END OF LOOP

ROUTE 0225: HI RD CAPE POINT CAMPGROUND PERIMETER LOOP ROAD

FROM MILEPOST	TO MILEPOST	FEATURE	SIDE	COMMENT
0.000	0.000	ROUTE BEGIN	N/A	FROM ROUTE 0012 AT MP 2.34 ON RIGHT
0.000	0.000	SIGN	RIGHT	REGULATORY, STOP
0.000	0.000	INTERSECTION	RIGHT	ROUTE 0012 (HI RD LIGHTHOUSE ROAD)
0.000	0.000	INTERSECTION	LEFT	ROUTE 0012 (HI RD LIGHTHOUSE ROAD)
0.004	0.015	GUARD/GUIDE WALL	LEFT	
0.007	0.016	GUARD/GUIDE WALL	RIGHT	
0.012	0.012	CULVERT	N/A	
0.016	0.016	GATE	N/A	STEEL CABLE
0.028	0.028	SIGN	RIGHT	REGULATORY, SPEED LIMIT 15
0.089	0.089	SIGN	RIGHT	WARNING, GRAPHIC SIGN, NO TEXT
0.126	0.153	CURB	LEFT	
0.126	0.187	CURB	LEFT	
0.127	0.153	CURB	RIGHT	
0.147	0.147	SIGN	RIGHT	GUIDE, CAPE POINT CAMPGROUND CAPE HATTERAS NATIONAL SEASHORE
0.147	0.147	SIGN	RIGHT	GUIDE, NATIONAL PARK SERVICE
0.155	0.155	SIGN	LEFT	REGULATORY, STOP
0.155	0.155	SIGN	LEFT	GUIDE, U.S. FEE AREA
0.155	0.155	SIGN	LEFT	GUIDE, REGISTERED CAMPERS ONLY
0.156	0.166	CURB	RIGHT	
0.190	0.190	INTERSECTION	LEFT	ROUTE 0225 (HI RD CAPE POINT CAMPGROUND PERIMETER LOOP ROAD)
0.195	0.195	SIGN	LEFT	REGULATORY, ONE WAY
0.226	0.226	INTERSECTION	LEFT	ROUTE 0225A (HI RD CAPE POINT CAMPGROUND CROSSOVER A)
0.264	0.264	INTERSECTION	LEFT	ROUTE 0225B (HI RD CAPE POINT CAMPGROUND CROSSOVER B)
0.306	0.306	INTERSECTION	LEFT	ROUTE 0225C (HI RD CAPE POINT CAMPGROUND CROSSOVER C)
0.350	0.350	INTERSECTION	LEFT	ROUTE 0225D (HI RD CAPE POINT CAMPGROUND CROSSOVER D)
0.367	0.385	PULLOUT	RIGHT	
0.395	0.395	INTERSECTION	LEFT	ROUTE 0225E (HI RD CAPE POINT CAMPGROUND CROSSOVER E)
0.409	0.427	PULLOUT	RIGHT	
0.445	0.445	INTERSECTION	LEFT	ROUTE 0225F (HI RD CAPE POINT CAMPGROUND CROSSOVER F)

ROUTE 0225: HI RD CAPE POINT CAMPGROUND PERIMETER LOOP ROAD

FROM MILEPOST	TO MILEPOST	FEATURE	SIDE	COMMENT
0.496	0.496	INTERSECTION	LEFT	ROUTE 0225G (HI RD CAPE POINT CAMPGROUND CROSSOVER G)
0.525	0.525	SIGN	RIGHT	REGULATORY, SPEED LIMIT 15
0.542	0.542	INTERSECTION	LEFT	ROUTE 0225H (HI RD CAPE POINT CAMPGROUND CROSSOVER H)
0.586	0.586	INTERSECTION	LEFT	ROUTE 0225I (HI RD CAPE POINT CAMPGROUND CROSSOVER I)
0.640	0.640	INTERSECTION	LEFT	ROUTE 0225J (HI RD CAPE POINT CAMPGROUND CROSSOVER J)
0.860	0.863	CURB	RIGHT	
0.860	0.863	GUARD/GUIDE WALL	RIGHT	
0.866	0.866	INTERSECTION	RIGHT	ROUTE 0922 (HI RD RAMP 45 PARKING)
0.869	0.873	GUARD/GUIDE WALL	RIGHT	
0.869	0.874	CURB	RIGHT	
0.891	0.891	INTERSECTION	LEFT	ROUTE 0225J (HI RD CAPE POINT CAMPGROUND CROSSOVER J)
0.944	0.944	INTERSECTION	LEFT	ROUTE 0225I (HI RD CAPE POINT CAMPGROUND CROSSOVER I)
0.995	0.995	INTERSECTION	LEFT	ROUTE 0225H (HI RD CAPE POINT CAMPGROUND CROSSOVER H)
1.039	1.039	INTERSECTION	LEFT	ROUTE 0225G (HI RD CAPE POINT CAMPGROUND CROSSOVER G)
1.106	1.106	INTERSECTION	LEFT	ROUTE 0225F (HI RD CAPE POINT CAMPGROUND CROSSOVER F)
1.107	1.121	PULLOUT	RIGHT	
1.143	1.143	INTERSECTION	LEFT	ROUTE 0225E (HI RD CAPE POINT CAMPGROUND CROSSOVER E)
1.187	1.187	INTERSECTION	LEFT	ROUTE 0225D (HI RD CAPE POINT CAMPGROUND CROSSOVER D)
1.230	1.230	INTERSECTION	LEFT	ROUTE 0225C (HI RD CAPE POINT CAMPGROUND CROSSOVER C)
1.274	1.274	INTERSECTION	LEFT	ROUTE 0225B (HI RD CAPE POINT CAMPGROUND CROSSOVER B)
1.320	1.320	INTERSECTION	LEFT	ROUTE 0225A (HI RD CAPE POINT CAMPGROUND CROSSOVER A)
1.390	1.400	CURB	RIGHT	
1.400	1.400	INTERSECTION	LEFT	ROUTE 0225 (HI RD CAPE POINT CAMPGROUND PERIMETER LOOP ROAD)
1.400	1.400	INTERSECTION	RIGHT	ROUTE 0225 (HI RD CAPE POINT CAMPGROUND PERIMETER LOOP ROAD)
1.400	1.400	ROUTE END	N/A	TO END OF LOOP

ROUTE 0225A: HI RD CAPE POINT CAMPGROUND CROSSOVER A

FROM MILEPOST	TO MILEPOST	FEATURE	SIDE	COMMENT
0.000	0.000	ROUTE BEGIN	N/A	FROM ROUTE 0225 AT MP 0.23 ON LEFT
0.000	0.000	INTERSECTION	LEFT	ROUTE 0225 (HI RD CAPE POINT CAMPGROUND PERIMETER LOOP ROAD)
0.000	0.000	INTERSECTION	RIGHT	ROUTE 0225 (HI RD CAPE POINT CAMPGROUND PERIMETER LOOP ROAD)
0.090	0.090	INTERSECTION	LEFT	ROUTE 0225 (HI RD CAPE POINT CAMPGROUND PERIMETER LOOP ROAD)
0.090	0.090	INTERSECTION	RIGHT	ROUTE 0225 (HI RD CAPE POINT CAMPGROUND PERIMETER LOOP ROAD)
0.090	0.090	ROUTE END	N/A	TO ROUTE 0225 AT MP 1.32 ON LEFT

ROUTE 0225B: HI RD CAPE POINT CAMPGROUND CROSSOVER B

FROM MILEPOST	TO MILEPOST	FEATURE	SIDE	COMMENT
0.000	0.000	ROUTE BEGIN	N/A	FROM ROUTE 0225 AT MP 0.26 ON LEFT
0.000	0.000	INTERSECTION	LEFT	ROUTE 0225 (HI RD CAPE POINT CAMPGROUND PERIMETER LOOP ROAD)
0.000	0.000	INTERSECTION	RIGHT	ROUTE 0225 (HI RD CAPE POINT CAMPGROUND PERIMETER LOOP ROAD)
0.108	0.108	INTERSECTION	LEFT	ROUTE 0225 (HI RD CAPE POINT CAMPGROUND PERIMETER LOOP ROAD)
0.108	0.108	INTERSECTION	RIGHT	ROUTE 0225 (HI RD CAPE POINT CAMPGROUND PERIMETER LOOP ROAD)
0.110	0.110	ROUTE END	N/A	TO ROUTE 0225 AT MP 1.27 ON LEFT

ROUTE 0225C: HI RD CAPE POINT CAMPGROUND CROSSOVER C

FROM MILEPOST	TO MILEPOST	FEATURE	SIDE	COMMENT
0.000	0.000	ROUTE BEGIN	N/A	FROM ROUTE 0225 AT MP 0.31 ON LEFT
0.000	0.000	INTERSECTION	LEFT	ROUTE 0225 (HI RD CAPE POINT CAMPGROUND PERIMETER LOOP ROAD)
0.000	0.000	INTERSECTION	RIGHT	ROUTE 0225 (HI RD CAPE POINT CAMPGROUND PERIMETER LOOP ROAD)
0.128	0.128	INTERSECTION	RIGHT	ROUTE 0225 (HI RD CAPE POINT CAMPGROUND PERIMETER LOOP ROAD)
0.128	0.128	INTERSECTION	LEFT	ROUTE 0225 (HI RD CAPE POINT CAMPGROUND PERIMETER LOOP ROAD)
0.130	0.130	ROUTE END	N/A	TO ROUTE 0225 AT MP 1.23 ON LEFT

ROUTE 0225D: HI RD CAPE POINT CAMPGROUND CROSSOVER D

FROM MILEPOST	TO MILEPOST	FEATURE	SIDE	COMMENT
0.000	0.000	ROUTE BEGIN	N/A	FROM ROUTE 0225 AT MP 0.35 ON LEFT
0.000	0.000	INTERSECTION	LEFT	ROUTE 0225 (HI RD CAPE POINT CAMPGROUND PERIMETER LOOP ROAD)
0.000	0.000	INTERSECTION	RIGHT	ROUTE 0225 (HI RD CAPE POINT CAMPGROUND PERIMETER LOOP ROAD)
0.139	0.139	INTERSECTION	LEFT	ROUTE 0225 (HI RD CAPE POINT CAMPGROUND PERIMETER LOOP ROAD)
0.139	0.139	INTERSECTION	RIGHT	ROUTE 0225 (HI RD CAPE POINT CAMPGROUND PERIMETER LOOP ROAD)
0.140	0.140	ROUTE END	N/A	TO ROUTE 0225 AT MP 1.19 ON LEFT

ROUTE 0225E: HI RD CAPE POINT CAMPGROUND CROSSOVER E

FROM MILEPOST	TO MILEPOST	FEATURE	SIDE	COMMENT
0.000	0.000	ROUTE BEGIN	N/A	FROM ROUTE 0225 AT MP 0.40 ON LEFT
0.000	0.000	INTERSECTION	LEFT	ROUTE 0225 (HI RD CAPE POINT CAMPGROUND PERIMETER LOOP ROAD)
0.000	0.000	INTERSECTION	RIGHT	ROUTE 0225 (HI RD CAPE POINT CAMPGROUND PERIMETER LOOP ROAD)
0.150	0.150	INTERSECTION	LEFT	ROUTE 0225 (HI RD CAPE POINT CAMPGROUND PERIMETER LOOP ROAD)
0.150	0.150	INTERSECTION	RIGHT	ROUTE 0225 (HI RD CAPE POINT CAMPGROUND PERIMETER LOOP ROAD)
0.150	0.150	ROUTE END	N/A	TO ROUTE 0225 AT MP 1.14 ON LEFT

ROUTE 0225F: HI RD CAPE POINT CAMPGROUND CROSSOVER F

FROM MILEPOST	TO MILEPOST	FEATURE	SIDE	COMMENT
0.000	0.000	ROUTE BEGIN	N/A	FROM ROUTE 0225 AT MP 0.45 ON LEFT
0.000	0.000	INTERSECTION	LEFT	ROUTE 0225 (HI RD CAPE POINT CAMPGROUND PERIMETER LOOP ROAD)
0.000	0.000	INTERSECTION	RIGHT	ROUTE 0225 (HI RD CAPE POINT CAMPGROUND PERIMETER LOOP ROAD)
0.140	0.140	INTERSECTION	LEFT	ROUTE 0225 (HI RD CAPE POINT CAMPGROUND PERIMETER LOOP ROAD)
0.140	0.140	INTERSECTION	RIGHT	ROUTE 0225 (HI RD CAPE POINT CAMPGROUND PERIMETER LOOP ROAD)
0.140	0.140	ROUTE END	N/A	TO ROUTE 0225 AT MP 1.11 ON LEFT

ROUTE 0225G: HI RD CAPE POINT CAMPGROUND CROSSOVER G

FROM MILEPOST	TO MILEPOST	FEATURE	SIDE	COMMENT
0.000	0.000	ROUTE BEGIN	N/A	FROM ROUTE 0225 AT MP 0.50 ON LEFT
0.000	0.000	INTERSECTION	LEFT	ROUTE 0225 (HI RD CAPE POINT CAMPGROUND PERIMETER LOOP ROAD)
0.000	0.000	INTERSECTION	RIGHT	ROUTE 0225 (HI RD CAPE POINT CAMPGROUND PERIMETER LOOP ROAD)
0.120	0.120	INTERSECTION	LEFT	ROUTE 0225 (HI RD CAPE POINT CAMPGROUND PERIMETER LOOP ROAD)
0.120	0.120	INTERSECTION	RIGHT	ROUTE 0225 (HI RD CAPE POINT CAMPGROUND PERIMETER LOOP ROAD)
0.120	0.120	ROUTE END	N/A	TO ROUTE 0225 AT MP 1.04 ON LEFT

ROUTE 0225H: HI RD CAPE POINT CAMPGROUND CROSSOVER H

FROM MILEPOST	TO MILEPOST	FEATURE	SIDE	COMMENT
0.000	0.000	ROUTE BEGIN	N/A	FROM ROUTE 0225 AT MP .54 ON LEFT
0.000	0.000	INTERSECTION	RIGHT	ROUTE 0225 (HI RD CAPE POINT CAMPGROUND PERIMETER LOOP ROAD)
0.000	0.000	INTERSECTION	LEFT	ROUTE 0225 (HI RD CAPE POINT CAMPGROUND PERIMETER LOOP ROAD)
0.160	0.160	INTERSECTION	LEFT	ROUTE 0225 (HI RD CAPE POINT CAMPGROUND PERIMETER LOOP ROAD)
0.160	0.160	INTERSECTION	RIGHT	ROUTE 0225 (HI RD CAPE POINT CAMPGROUND PERIMETER LOOP ROAD)
0.160	0.160	ROUTE END	N/A	TO ROUTE 0225 AT MP .10 ON LEFT

ROUTE 0225I: HI RD CAPE POINT CAMPGROUND CROSSOVER I

FROM MILEPOST	TO MILEPOST	FEATURE	SIDE	COMMENT
0.000	0.000	ROUTE BEGIN	N/A	FROM ROUTE 0225 AT MP 0.59 ON LEFT
0.000	0.000	INTERSECTION	LEFT	ROUTE 0225 (HI RD CAPE POINT CAMPGROUND PERIMETER LOOP ROAD)
0.000	0.000	INTERSECTION	RIGHT	ROUTE 0225 (HI RD CAPE POINT CAMPGROUND PERIMETER LOOP ROAD)
0.190	0.190	INTERSECTION	LEFT	ROUTE 0225 (HI RD CAPE POINT CAMPGROUND PERIMETER LOOP ROAD)
0.190	0.190	INTERSECTION	RIGHT	ROUTE 0225 (HI RD CAPE POINT CAMPGROUND PERIMETER LOOP ROAD)
0.190	0.190	ROUTE END	N/A	TO ROUTE 0225 AT MP 0.94 ON LEFT

ROUTE 0225J: HI RD CAPE POINT CAMPGROUND CROSSOVER J

FROM MILEPOST	TO MILEPOST	FEATURE	SIDE	COMMENT
0.000	0.000	ROUTE BEGIN	N/A	FROM ROUTE 0225 AT MP 0.64 ON LEFT
0.000	0.000	INTERSECTION	LEFT	ROUTE 0225 (HI RD CAPE POINT CAMPGROUND PERIMETER LOOP ROAD)
0.000	0.000	INTERSECTION	RIGHT	ROUTE 0225 (HI RD CAPE POINT CAMPGROUND PERIMETER LOOP ROAD)
0.190	0.190	INTERSECTION	LEFT	ROUTE 0225 (HI RD CAPE POINT CAMPGROUND PERIMETER LOOP ROAD)
0.190	0.190	INTERSECTION	RIGHT	ROUTE 0225 (HI RD CAPE POINT CAMPGROUND PERIMETER LOOP ROAD)
0.190	0.190	ROUTE END	N/A	TO ROUTE 0225 AT MP 0.89 ON LEFT

ROUTE 0227: HI RD FRISCO CAMPGROUND PERIMETER LOOP ROAD

FROM MILEPOST	TO MILEPOST	FEATURE	SIDE	COMMENT
0.000	0.000	ROUTE BEGIN	N/A	FROM END OF ROUTE 0014
0.000	0.000	INTERSECTION	N/A	ROUTE 0014 (HI RD FRISCO CAMPGROUND ACCESS / BILLY MITCHELL ROAD)
0.004	0.004	SIGN	LEFT	GUIDE, GRAPHIC SIGN, NO TEXT
0.004	0.004	SIGN	N/A	REGULATORY, NO PARKING
0.005	0.005	GATE	N/A	STEEL CHAIN
0.005	0.005	SIGN	RIGHT	GUIDE, FRISCO CAMPGROUND CAPE HATTERAS NATIONAL SEASHORE
0.031	0.031	SIGN	RIGHT	REGULATORY, SPEED LIMIT 15
0.058	0.065	CURB	LEFT	
0.061	0.061	SIGN	RIGHT	REGULATORY, STOP
0.062	0.062	SIGN	RIGHT	REGULATORY, STOP
0.094	0.094	INTERSECTION	LEFT	ROUTE 0227 (HI RD FRISCO CAMPGROUND PERIMETER LOOP ROAD)
0.101	0.110	GUARD/GUIDE WALL	LEFT	
0.102	0.102	SIGN	LEFT	REGULATORY, ONE WAY
0.116	0.116	INTERSECTION	LEFT	ROUTE 0227 (HI RD FRISCO CAMPGROUND PERIMETER LOOP ROAD) SPUR
0.130	0.130	SIGN	RIGHT	REGULATORY, SPEED LIMIT 15
0.148	0.148	INTERSECTION	LEFT	ROUTE 0227A (HI RD FRISCO CAMPGROUND CROSSOVER A)
0.176	0.176	INTERSECTION	RIGHT	ROUTE 0941 (HI RD FRISCO CAMPGROUND PARKING A)
0.184	0.184	INTERSECTION	LEFT	ROUTE 0227B (HI RD FRISCO CAMPGROUND CROSSOVER B)
0.216	0.216	SIGN	RIGHT	REGULATORY, SPEED LIMIT 15
0.312	0.325	PULLOUT	RIGHT	
0.404	0.404	INTERSECTION	LEFT	ROUTE 0227C (HI RD FRISCO CAMPGROUND CROSSOVER C)
0.408	0.408	INTERSECTION	RIGHT	ROUTE 0942 (HI RD FRISCO CAMPGROUND PARKING B)
0.436	0.436	SIGN	RIGHT	REGULATORY, SPEED LIMIT 15
0.454	0.454	INTERSECTION	LEFT	ROUTE 0227D (HI RD FRISCO CAMPGROUND CROSSOVER D)
0.491	0.491	INTERSECTION	LEFT	ROUTE 0227E (HI RD FRISCO CAMPGROUND CROSSOVER E)
0.516	0.516	INTERSECTION	LEFT	ROUTE 0227F (HI RD FRISCO CAMPGROUND CROSSOVER F)
0.602	0.616	CURB	LEFT	
0.636	0.636	INTERSECTION	RIGHT	ROUTE 0414 (HI RD FRISCO WELL ACCESS)
0.720	0.720	INTERSECTION	LEFT	ROUTE 0227F (HI RD FRISCO CAMPGROUND CROSSOVER F)
0.758	0.758	INTERSECTION	LEFT	ROUTE 0227E (HI RD FRISCO CAMPGROUND CROSSOVER E)
0.810	0.810	INTERSECTION	LEFT	ROUTE 0227D (HI RD FRISCO CAMPGROUND CROSSOVER D)

ROUTE 0227: HI RD FRISCO CAMPGROUND PERIMETER LOOP ROAD

FROM MILEPOST	TO MILEPOST	FEATURE	SIDE	COMMENT
0.856	0.856	INTERSECTION	LEFT	ROUTE 0227C (HI RD FRISCO CAMPGROUND CROSSOVER C)
0.859	0.875	CURB	LEFT	
0.875	0.879	CURB	LEFT	
0.880	0.883	CURB	LEFT	
0.904	0.904	INTERSECTION	LEFT	ROUTE 0227B (HI RD FRISCO CAMPGROUND CROSSOVER B)
0.921	0.921	SIGN	RIGHT	REGULATORY, SPEED LIMIT 15
1.088	1.102	PULLOUT	RIGHT	
1.091	1.104	PULLOUT	LEFT	
1.118	1.130	PULLOUT	RIGHT	
1.141	1.141	SIGN	RIGHT	REGULATORY, SPEED LIMIT 15
1.157	1.174	CURB	LEFT	
1.160	1.220	CURB	RIGHT	
1.176	1.189	CURB	LEFT	
1.192	1.202	CURB	LEFT	
1.204	1.215	CURB	LEFT	
1.217	1.229	CURB	LEFT	
1.220	1.244	CURB	RIGHT	
1.231	1.231	INTERSECTION	LEFT	ROUTE 0227 (HI RD FRISCO CAMPGROUND PERIMETER LOOP ROAD) SPUR
1.239	1.245	GUARD/GUIDE WALL	LEFT	
1.245	1.248	CURB	RIGHT	
1.249	1.249	INTERSECTION	LEFT	ROUTE 0227 (HI RD FRISCO CAMPGROUND PERIMETER LOOP ROAD)
1.249	1.249	INTERSECTION	RIGHT	ROUTE 0227 (HI RD FRISCO CAMPGROUND PERIMETER LOOP ROAD)
1.250	1.250	ROUTE END	N/A	TO END OF LOOP

ROUTE 0227A: HI RD FRISCO CAMPGROUND CROSSOVER A

FROM MILEPOST	TO MILEPOST	FEATURE	SIDE	COMMENT
0.000	0.000	ROUTE BEGIN	N/A	FROM ROUTE 0227 AT MP 0.15 ON LEFT
0.000	0.000	INTERSECTION	LEFT	ROUTE 0227 (HI RD FRISCO CAMPGROUND PERIMETER LOOP ROAD)
0.000	0.000	INTERSECTION	RIGHT	ROUTE 0227 (HI RD FRISCO CAMPGROUND PERIMETER LOOP ROAD)
0.073	0.093	CURB	RIGHT	
0.089	0.107	CURB	LEFT	
0.095	0.095	INTERSECTION	RIGHT	ROUTE 0952AZ (HI RD FRISCO CAMPGROUND COMFORT STATION PARKING A)
0.100	0.104	CURB	RIGHT	
0.107	0.121	CURB	RIGHT	
0.110	0.122	CURB	LEFT	
0.232	0.232	SIGN	RIGHT	WARNING, GRAPHIC SIGN, NO TEXT
0.247	0.270	CURB	LEFT	
0.255	0.270	CURB	RIGHT	
0.269	0.269	SIGN	RIGHT	REGULATORY, STOP
0.270	0.270	INTERSECTION	LEFT	ROUTE 0227B (HI RD FRISCO CAMPGROUND CROSSOVER B)
0.270	0.270	INTERSECTION	RIGHT	ROUTE 0227B (HI RD FRISCO CAMPGROUND CROSSOVER B)
0.270	0.270	ROUTE END	N/A	TO ROUTE 0227B AT MP 0.21 ON LEFT

ROUTE 0227B: HI RD FRISCO CAMPGROUND CROSSOVER B

MILEPOST	MILEPOST	FEATURE	SIDE	COMMENT
0.000	0.000	ROUTE BEGIN	N/A	FROM ROUTE 0227 AT MP 0.18 ON LEFT
0.000	0.000	INTERSECTION	LEFT	ROUTE 0227 (HI RD FRISCO CAMPGROUND PERIMETER LOOP ROAD)
0.000	0.000	INTERSECTION	RIGHT	ROUTE 0227 (HI RD FRISCO CAMPGROUND PERIMETER LOOP ROAD)
0.146	0.146	INTERSECTION	RIGHT	ROUTE 0952BZ (HI RD FRISCO CAMPGROUND COMFORT STATION PARKING B)
0.157	0.170	PULLOUT	LEFT	
0.178	0.190	CURB	LEFT	
0.193	0.213	CURB	LEFT	
0.202	0.230	CURB	RIGHT	
0.214	0.214	INTERSECTION	LEFT	ROUTE 0227A (HI RD FRISCO CAMPGROUND CROSSOVER A)
0.219	0.230	CURB	LEFT	
0.230	0.230	INTERSECTION	LEFT	ROUTE 0227 (HI RD FRISCO CAMPGROUND PERIMETER LOOP ROAD)
0.230	0.230	INTERSECTION	RIGHT	ROUTE 0227 (HI RD FRISCO CAMPGROUND PERIMETER LOOP ROAD)
0.230	0.230	SIGN	RIGHT	REGULATORY, YIELD
0.230	0.230	ROUTE END	N/A	TO ROUTE 0227 AT MP 0.90 ON LEFT

ROUTE 0227C: HI RD FRISCO CAMPGROUND CROSSOVER C

FROM MILEPOST	TO MILEPOST	FEATURE	SIDE	COMMENT
0.000	0.000	ROUTE BEGIN	N/A	FROM ROUTE 0227 AT MP 0.40 ON LEFT
0.000	0.000	INTERSECTION	LEFT	ROUTE 0227 (HI RD FRISCO CAMPGROUND PERIMETER LOOP ROAD)
0.000	0.000	INTERSECTION	RIGHT	ROUTE 0227 (HI RD FRISCO CAMPGROUND PERIMETER LOOP ROAD)
0.032	0.052	CURB	LEFT	
0.035	0.040	CURB	RIGHT	
0.044	0.044	INTERSECTION	RIGHT	ROUTE 0952CZ (HI RD FRISCO CAMPGROUND COMFORT STATION PARKING C)
0.054	0.076	CURB	LEFT	
0.081	0.100	CURB	LEFT	
0.083	0.100	CURB	RIGHT	
0.100	0.100	INTERSECTION	RIGHT	ROUTE 0227 (HI RD FRISCO CAMPGROUND PERIMETER LOOP ROAD)
0.100	0.100	SIGN	RIGHT	REGULATORY, YIELD
0.100	0.100	INTERSECTION	LEFT	ROUTE 0227 (HI RD FRISCO CAMPGROUND PERIMETER LOOP ROAD)
0.100	0.100	ROUTE END	N/A	TO ROUTE 0227 AT MP 0.86 ON LEFT

ROUTE 0227D: HI RD FRISCO CAMPGROUND CROSSOVER D

FROM MILEPOST	TO MILEPOST	FEATURE	SIDE	COMMENT
0.000	0.000	ROUTE BEGIN	N/A	FROM ROUTE 0227 AT MP 0.45 ON LEFT
0.000	0.000	INTERSECTION	LEFT	ROUTE 0227 (HI RD FRISCO CAMPGROUND PERIMETER LOOP ROAD)
0.000	0.000	INTERSECTION	RIGHT	ROUTE 0227 (HI RD FRISCO CAMPGROUND PERIMETER LOOP ROAD)
0.009	0.024	CURB	LEFT	
0.058	0.071	CURB	RIGHT	
0.062	0.090	CURB	LEFT	
0.074	0.084	CURB	RIGHT	
0.088	0.090	CURB	RIGHT	
0.090	0.090	SIGN	RIGHT	WARNING, YIELD
0.090	0.090	INTERSECTION	LEFT	ROUTE 0227 (HI RD FRISCO CAMPGROUND PERIMETER LOOP ROAD)
0.090	0.090	INTERSECTION	RIGHT	ROUTE 0227 (HI RD FRISCO CAMPGROUND PERIMETER LOOP ROAD)
0.090	0.090	ROUTE END	N/A	TO ROUTE 0227 AT MP 0.81 ON LEFT

ROUTE 0227E: HI RD FRISCO CAMPGROUND CROSSOVER E

FROM MILEPOST	TO MILEPOST	FEATURE	SIDE	COMMENT
0.000	0.000	ROUTE BEGIN	N/A	FROM ROUTE 0227 AT MP 0.49 ON LEFT
0.000	0.000	INTERSECTION	LEFT	ROUTE 0227 (HI RD FRISCO CAMPGROUND PERIMETER LOOP ROAD)
0.000	0.000	INTERSECTION	RIGHT	ROUTE 0227 (HI RD FRISCO CAMPGROUND PERIMETER LOOP ROAD)
0.006	0.033	CURB	LEFT	
0.036	0.055	CURB	LEFT	
0.043	0.043	INTERSECTION	RIGHT	ROUTE 0952EZ (HI RD FRISCO CAMPGROUND COMFORT STATION PARKING E)
0.059	0.066	CURB	LEFT	
0.069	0.075	CURB	LEFT	
0.080	0.080	INTERSECTION	RIGHT	ROUTE 0227 (HI RD FRISCO CAMPGROUND PERIMETER LOOP ROAD)
0.080	0.080	INTERSECTION	LEFT	ROUTE 0227 (HI RD FRISCO CAMPGROUND PERIMETER LOOP ROAD)
0.080	0.080	ROUTE END	N/A	TO ROUTE 0227 AT MP 0.76 ON LEFT

ROUTE 0227F: HI RD FRISCO CAMPGROUND CROSSOVER F

FROM MILEPOST	TO MILEPOST	FEATURE	SIDE	COMMENT
0.000	0.000	ROUTE BEGIN	N/A	FROM ROUTE 0227 AT MP 0.52 ON LEFT
0.000	0.000	INTERSECTION	RIGHT	ROUTE 0227 (HI RD FRISCO CAMPGROUND PERIMETER LOOP ROAD)
0.000	0.000	INTERSECTION	LEFT	ROUTE 0227 (HI RD FRISCO CAMPGROUND PERIMETER LOOP ROAD)
0.014	0.041	CURB	RIGHT	
0.017	0.023	CURB	LEFT	
0.028	0.036	CURB	LEFT	
0.040	0.047	CURB	LEFT	
0.045	0.061	CURB	RIGHT	
0.052	0.085	CURB	LEFT	
0.087	0.100	PULLOUT	LEFT	
0.100	0.110	CURB	LEFT	
0.109	0.109	SIGN	RIGHT	REGULATORY, YIELD
0.110	0.110	INTERSECTION	LEFT	ROUTE 0227 (HI RD FRISCO CAMPGROUND PERIMETER LOOP ROAD)
0.110	0.110	INTERSECTION	RIGHT	ROUTE 0227 (HI RD FRISCO CAMPGROUND PERIMETER LOOP ROAD)
0.110	0.110	ROUTE END	N/A	TO ROUTE 0227 AT MP 0.72 ON LEFT

ROUTE 0234: OI RD OCRACOKE CAMPGROUND PERIMETER LOOP ROAD

FROM MILEPOST	TO MILEPOST	FEATURE	SIDE	COMMENT
0.000	0.000	ROUTE BEGIN	N/A	FROM ROUTE 5012O AT MP 0.00 ON LEFT
0.000	0.000	INTERSECTION	LEFT	ROUTE 5012O (OI RD STATE ROUTE 12)
0.000	0.000	INTERSECTION	RIGHT	ROUTE 5012O (OI RD STATE ROUTE 12)
0.002	0.002	SIGN	RIGHT	REGULATORY, STOP
0.013	0.013	INTERSECTION	RIGHT	UNPAVED ROUTE (BEACH ACCESS)
0.017	0.017	INTERSECTION	RIGHT	ROUTE 0947 (OI RD OCRACOKE CAMPGROUND OVERFLOW PARKING)
0.035	0.035	SIGN	LEFT	REGULATORY, GRAPHIC SIGN, NO TEXT
0.036	0.036	SIGN	LEFT	GUIDE, U.S. FEE AREA
0.036	0.036	SIGN	LEFT	REGULATORY, DO NOT ENTER
0.037	0.037	SIGN	RIGHT	REGULATORY, NO PARKING ANY TIME
0.040	0.040	SIGN	RIGHT	REGULATORY, STOP
0.045	0.045	INTERSECTION	LEFT	ROUTE 0234 (OI RD OCRACOKE CAMPGROUND PERIMETER LOOP ROAD)
0.050	0.050	SIGN	LEFT	REGULATORY, ONE WAY
0.071	0.071	SIGN	RIGHT	GUIDE, NO FIRES
0.071	0.071	SIGN	RIGHT	GUIDE, PETS ON LEASH
0.083	0.083	SIGN	RIGHT	GUIDE, GRAPHIC SIGN, NO TEXT
0.083	0.083	SIGN	RIGHT	REGULATORY, SPEED LIMIT 15
0.158	0.158	SIGN	RIGHT	GUIDE, B-C-D A
0.160	0.160	INTERSECTION	LEFT	ROUTE 0234A (OI RD OCRACOKE CAMPGROUND CROSSOVER A)
0.247	0.247	INTERSECTION	LEFT	ROUTE 0234B (OI RD OCRACOKE CAMPGROUND CROSSOVER B)
0.247	0.247	SIGN	RIGHT	GUIDE, C-D B
0.260	0.260	SIGN	RIGHT	GUIDE, GRAPHIC SIGN, NO TEXT
0.260	0.260	SIGN	RIGHT	REGULATORY, SPEED LIMIT 15
0.301	0.301	INTERSECTION	LEFT	ROUTE 0234C (OI RD OCRACOKE CAMPGROUND CROSSOVER C)
0.303	0.303	SIGN	RIGHT	GUIDE, D C
0.491	0.491	SIGN	RIGHT	GUIDE, GRAPHIC SIGN, NO TEXT
0.491	0.491	SIGN	RIGHT	REGULATORY, SPEED LIMIT 15
0.517	0.517	INTERSECTION	LEFT	ROUTE 0234C (OI RD OCRACOKE CAMPGROUND CROSSOVER C)
0.563	0.563	SIGN	RIGHT	GUIDE, GRAPHIC SIGN, NO TEXT
0.563	0.563	SIGN	RIGHT	REGULATORY, SPEED LIMIT 15

ROUTE 0234: OI RD OCRACOKE CAMPGROUND PERIMETER LOOP ROAD

FROM	TO			
MILEPOST	MILEPOST	FEATURE	SIDE	COMMENT
0.582	0.582	INTERSECTION	LEFT	ROUTE 0234B (OI RD OCRACOKE CAMPGROUND CROSSOVER B)
0.671	0.671	INTERSECTION	LEFT	ROUTE 0234A (OI RD OCRACOKE CAMPGROUND CROSSOVER A)
0.740	0.740	INTERSECTION	LEFT	ROUTE 0234 (OI RD OCRACOKE CAMPGROUND PERIMETER LOOP ROAD)
0.740	0.740	INTERSECTION	N/A	ROUTE 0234 (OI RD OCRACOKE CAMPGROUND PERIMETER LOOP ROAD)
0.740	0.740	SIGN	LEFT	GUIDE, CHECK OUT
0.740	0.740	SIGN	RIGHT	REGULATORY, STOP
0.740	0.740	ROUTE END	N/A	TO END OF LOOP

ROUTE 0234A: OI RD OCRACOKE CAMPGROUND CROSSOVER A

FROM MILEPOST	TO MILEPOST	FEATURE	SIDE	COMMENT
0.000	0.000	ROUTE BEGIN	N/A	FROM ROUTE 0234 AT MP 0.16 ON LEFT
0.000	0.000	SIGN	N/A	REGULATORY, YIELD
0.000	0.000	SIGN	N/A	REGULATORY, ONE WAY
0.000	0.000	INTERSECTION	RIGHT	ROUTE 0234 (OI RD OCRACOKE CAMPGROUND PERIMETER LOOP ROAD)
0.000	0.000	INTERSECTION	LEFT	ROUTE 0234 (OI RD OCRACOKE CAMPGROUND PERIMETER LOOP ROAD)
0.060	0.060	INTERSECTION	LEFT	ROUTE 0234 (OI RD OCRACOKE CAMPGROUND PERIMETER LOOP ROAD)
0.060	0.060	INTERSECTION	RIGHT	ROUTE 0234 (OI RD OCRACOKE CAMPGROUND PERIMETER LOOP ROAD)
0.060	0.060	SIGN	N/A	REGULATORY, ONE WAY
0.060	0.060	SIGN	N/A	REGULATORY, YIELD
0.060	0.060	ROUTE END	N/A	TO ROUTE 0234 AT MP 0.67 ON LEFT

ROUTE 0234B: OI RD OCRACOKE CAMPGROUND CROSSOVER B

FROM MILEPOST	TO MILEPOST	FEATURE	SIDE	COMMENT
0.000	0.000	ROUTE BEGIN	N/A	FROM ROUTE 0234 AT MP 0.25 ON LEFT
0.000	0.000	SIGN	N/A	REGULATORY, YIELD
0.000	0.000	INTERSECTION	LEFT	ROUTE 0234 (OI RD OCRACOKE CAMPGROUND PERIMETER LOOP ROAD)
0.000	0.000	INTERSECTION	RIGHT	ROUTE 0234 (OI RD OCRACOKE CAMPGROUND PERIMETER LOOP ROAD)
0.000	0.000	SIGN	N/A	REGULATORY, ONE WAY
0.070	0.070	SIGN	N/A	REGULATORY, YIELD
0.070	0.070	SIGN	N/A	REGULATORY, ONE WAY
0.070	0.070	INTERSECTION	LEFT	ROUTE 0234 (OI RD OCRACOKE CAMPGROUND PERIMETER LOOP ROAD)
0.070	0.070	INTERSECTION	RIGHT	ROUTE 0234 (OI RD OCRACOKE CAMPGROUND PERIMETER LOOP ROAD)
0.070	0.070	ROUTE END	N/A	TO ROUTE 0234 AT MP 0.58 ON LEFT

ROUTE 0234C: OI RD OCRACOKE CAMPGROUND CROSSOVER C

FROM MILEPOST	TO MILEPOST	FEATURE	SIDE	COMMENT
0.000	0.000	ROUTE BEGIN	N/A	FROM ROUTE 0234 AT MP 0.30 ON LEFT
0.000	0.000	INTERSECTION	LEFT	ROUTE 0234 (OI RD OCRACOKE CAMPGROUND PERIMETER LOOP ROAD)
0.000	0.000	INTERSECTION	RIGHT	ROUTE 0234 (OI RD OCRACOKE CAMPGROUND PERIMETER LOOP ROAD)
0.000	0.000	SIGN	N/A	REGULATORY, ONE WAY
0.000	0.000	SIGN	N/A	REGULATORY, YIELD
0.060	0.060	SIGN	N/A	REGULATORY, ONE WAY
0.060	0.060	SIGN	N/A	REGULATORY, YIELD
0.060	0.060	INTERSECTION	RIGHT	ROUTE 0234 (OI RD OCRACOKE CAMPGROUND PERIMETER LOOP ROAD)
0.060	0.060	INTERSECTION	LEFT	ROUTE 0234 (OI RD OCRACOKE CAMPGROUND PERIMETER LOOP ROAD)
0.060	0.060	ROUTE END	N/A	TO ROUTE 0234 AT MP 0.52 ON LEFT

ROUTE 0237: OI RD RAMP 52 PARKING AREA ACCESS

FROM MILEPOST	TO MILEPOST	FEATURE	SIDE	COMMENT
0.000	0.000	ROUTE BEGIN	N/A	FROM ROUTE 5012O AT MP 70.57 ON LEFT
0.000	0.000	INTERSECTION	LEFT	ROUTE 5012O (OI RD STATE ROUTE 12)
0.000	0.000	INTERSECTION	RIGHT	ROUTE 5012O (OI RD STATE ROUTE 12)
0.000	0.000	SIGN	RIGHT	REGULATORY, STOP
0.004	0.008	GUARD/GUIDE WALL	RIGHT	
0.051	0.051	INTERSECTION	RIGHT	ROUTE 0946 (OI RD OCRACOKE ISLAND AIRPORT TERMINAL PARKING)
0.058	0.058	SIGN	RIGHT	REGULATORY, NO PARKING ANY TIME
0.059	0.059	SIGN	LEFT	REGULATORY, NO PARKING ANY TIME
0.060	0.060	SIGN	RIGHT	GUIDE, DRIVING ON DUNES AND VEGETATION PROHIBITED BEACH MAY BE IMPASSABLE AT TIMES OF HIGH TIDE 4 WHEEL DRI
0.060	0.060	SIGN	RIGHT	GUIDE, UNABLE TO READ FROM VIDEO
0.060	0.060	ROUTE END	N/A	TO END AT RAMP 52

ROUTE 0240: HI RD LIGHTHOUSE ACCESS ROAD

FROM MILEPOST	TO MILEPOST	FEATURE	SIDE	COMMENT
0.000	0.000	ROUTE BEGIN	N/A	FROM ROUTE 0012 AT MP 1.03 ON LEFT
0.000	0.000	SIGN	N/A	GUIDE, UNABLE TO READ FROM VIDEO
0.000	0.000	SIGN	RIGHT	REGULATORY, STOP
0.000	0.000	INTERSECTION	LEFT	ROUTE 0012 (HI RD LIGHTHOUSE ROAD)
0.000	0.000	INTERSECTION	RIGHT	ROUTE 0012 (HI RD LIGHTHOUSE ROAD)
0.045	0.045	SIGN	RIGHT	GUIDE, P NC HWY. 12
0.048	0.048	SIGN	RIGHT	WARNING, GRAPHIC SIGN, NO TEXT
0.064	0.064	SIGN	RIGHT	GUIDE, VISITOR CENTER OPEN 9:00 AM TO 5:00 PM LIGHTHOSE OPEN APRIL 20 - 07 TO OCTOBER 8 - 07
0.068	0.070	GUARD/GUIDE WALL	RIGHT	
0.070	0.070	INTERSECTION	N/A	ROUTE 0936 (HI RD CAPE HATTERAS LIGHTHOUSE PARKING)
0.070	0.070	ROUTE END	N/A	TO ROUTE 0936

ROUTE 0241: OI RD OCRACOKE RESIDENCE ROAD

PARKING) 0.049 0.049 INTERSECTION LEFT ROUTE 0417 (OI RD OCRACOKE RESIDENCE ACCESS) 0.055 0.063 GUARD/GUIDE WALL LEFT 0.065 0.065 INTERSECTION LEFT ROUTE 0417 (OI RD OCRACOKE RESIDENCE ACCESS) SPU	FROM MILEPOST	TO MILEPOST	FEATURE	SIDE	COMMENT
0.000 0.000 INTERSECTION RIGHT ROUTE 50120 (OI RD STATE ROUTE 12) 0.008 0.008 SIGN RIGHT REGULATORY, STOP 0.009 0.009 SIGN RIGHT GUIDE, HISTORIC CIVIL WAR MARKER MUSEUM 0.018 0.018 INTERSECTION LEFT ROUTE 0933 (OI RD OCRACOKE BOAT RAMP ACCESS AN PARKING) 0.049 0.049 INTERSECTION LEFT ROUTE 0417 (OI RD OCRACOKE RESIDENCE ACCESS) 0.055 0.063 GUARD/GUIDE WALL LEFT ROUTE 0417 (OI RD OCRACOKE RESIDENCE ACCESS) 0.079 0.065 INTERSECTION LEFT ROUTE 0932 (OI RD OCRACOKE MAINTENANCE PARKING 0.097 0.079 INTERSECTION LEFT ROUTE 0932 (OI RD OCRACOKE MAINTENANCE PARKING 0.097 0.097 INTERSECTION LEFT WARNING, DEAD END ROAD 0.103 0.103 SIGN RIGHT WARNING, DEAD END ROAD 0.127 0.127 INTERSECTION RIGHT GUIDE, PVT GARRISH 0.132 SIGN RIGHT GUIDE, PVT WATER PLANT RD 0.145 INTERSECTION </td <td>0.000</td> <td>0.000</td> <td>ROUTE BEGIN</td> <td>N/A</td> <td>FROM ROUTE 5012O AT MP 72.19 ON RIGHT</td>	0.000	0.000	ROUTE BEGIN	N/A	FROM ROUTE 5012O AT MP 72.19 ON RIGHT
0.008 0.008 SIGN RIGHT REGULATORY, STOP 0.009 0.009 SIGN RIGHT GUIDE, HISTORIC CIVIL WAR MARKER MUSEUM 0.018 0.018 INTERSECTION LEFT ROUTE 0933 (OI RD OCRACOKE BOAT RAMP ACCESS AN PARKING) 0.049 0.049 INTERSECTION LEFT ROUTE 0417 (OI RD OCRACOKE RESIDENCE ACCESS) 0.055 0.063 GUARD/GUIDE WALL LEFT ROUTE 0417 (OI RD OCRACOKE RESIDENCE ACCESS) SPECIOLS 0.079 0.065 INTERSECTION LEFT ROUTE 0932 (OI RD OCRACOKE MAINTENANCE PARKING) 0.097 0.079 INTERSECTION LEFT UNPAVED ROUTE (WATER TOWER ACCESS) 0.103 0.103 SIGN RIGHT WARNING, DEAD END ROAD 0.127 0.127 INTERSECTION RIGHT UNPAVED ROUTE (GARRISH LANE) 0.132 0.132 SIGN RIGHT GUIDE, PVT GARRISH 0.145 INTERSECTION RIGHT GUIDE, PVT WATER PLANT RD 0.145 INTERSECTION RIGHT PAVED ROUTE (WATER TOWER ACCESS) 0.145 INTERSECTION RIGH	0.000	0.000	INTERSECTION	LEFT	ROUTE 5012O (OI RD STATE ROUTE 12)
0.009 SIGN RIGHT GUIDE, HISTORIC CIVIL WAR MARKER MUSEUM 0.018 0.018 INTERSECTION LEFT ROUTE 0933 (OI RD OCRACOKE BOAT RAMP ACCESS AN PARKING) 0.049 0.049 INTERSECTION LEFT ROUTE 0417 (OI RD OCRACOKE RESIDENCE ACCESS) 0.055 0.063 GUARD/GUIDE WALL LEFT 0.065 0.065 INTERSECTION LEFT ROUTE 0417 (OI RD OCRACOKE RESIDENCE ACCESS) SPU 0.079 0.079 INTERSECTION LEFT ROUTE 0932 (OI RD OCRACOKE RESIDENCE ACCESS) SPU 0.097 0.079 INTERSECTION LEFT ROUTE 0932 (OI RD OCRACOKE RESIDENCE ACCESS) SPU 0.103 0.103 INTERSECTION LEFT ROUTE 0932 (OI RD OCRACOKE RESIDENCE ACCESS) SPU 0.104 0.097 INTERSECTION LEFT ROUTE 0932 (OI RD OCRACOKE RESIDENCE ACCESS) 0.103 0.103 SIGN RIGHT WARNING, DEAD OCRACOKE RESIDENCE AREA 0.120 0.121 INTERSECTION RIGHT GUIDE, PVT GARRISH 0.132 SIGN RIGHT GUIDE, PVT WATER PLANT RD 0.145 INTERS	0.000	0.000	INTERSECTION	RIGHT	ROUTE 5012O (OI RD STATE ROUTE 12)
0.018 INTERSECTION LEFT PARKING ROUTE 0933 (OI RD OCRACOKE BOAT RAMP ACCESS AN PARKING) 0.049 0.049 INTERSECTION LEFT ROUTE 0417 (OI RD OCRACOKE RESIDENCE ACCESS) 0.055 0.063 GUARD/GUIDE WALL LEFT 0.065 0.065 INTERSECTION LEFT ROUTE 0417 (OI RD OCRACOKE RESIDENCE ACCESS) SPOONS 0.079 0.079 INTERSECTION LEFT ROUTE 0932 (OI RD OCRACOKE MAINTENANCE PARKING 0.097 0.097 INTERSECTION LEFT UNPAVED ROUTE (WATER TOWER ACCESS) 0.103 0.103 SIGN RIGHT WARNING, DEAD END ROAD 0.127 0.127 INTERSECTION RIGHT UNPAVED ROUTE (GARRISH LANE) 0.132 0.132 SIGN RIGHT GUIDE, PVT WATER PLANT RD 0.145 0.145 INTERSECTION RIGHT GUIDE, PVT WATER PLANT RD 0.145 0.145 INTERSECTION RIGHT PAVED ROUTE (WATER TOWER ACCESS) 0.145 INTERSECTION LEFT PAVED ROUTE (WATER TOWER ACCESS) 0.152 SIGN RIGHT GUIDE, PVT MARY ANN DR 0.152 SIGN RIGHT GUIDE, SERVICE ROAD RESIDENCE AREA 0.212 SIGN	0.008	0.008	SIGN	RIGHT	REGULATORY, STOP
PARKING	0.009	0.009	SIGN	RIGHT	GUIDE, HISTORIC CIVIL WAR MARKER MUSEUM
0.055 0.063 GUARD/GUIDE WALL LEFT 0.065 0.065 INTERSECTION LEFT ROUTE 0417 (OI RD OCRACOKE RESIDENCE ACCESS) SPUD. 0.079 0.079 INTERSECTION LEFT ROUTE 0932 (OI RD OCRACOKE MAINTENANCE PARKING. 0.097 0.097 INTERSECTION LEFT UNPAVED ROUTE (WATER TOWER ACCESS) 0.103 0.103 SIGN RIGHT WARNING, DEAD END ROAD 0.127 0.127 INTERSECTION RIGHT UNPAVED ROUTE (GARRISH LANE) 0.132 0.132 SIGN RIGHT GUIDE, PVT WATER PLANT RD 0.145 0.145 INTERSECTION RIGHT PAVED ROUTE (MARY ANN DRIVE) PRIVATE 0.145 0.145 INTERSECTION LEFT PAVED ROUTE (WATER TOWER ACCESS) 0.152 0.152 SIGN RIGHT GUIDE, PVT MARY ANN DR 0.177 0.177 SIGN RIGHT GUIDE, SERVICE ROAD RESIDENCE AREA 0.212 SIGN RIGHT REGULATORY, STOP	0.018	0.018	INTERSECTION	LEFT	ROUTE 0933 (OI RD OCRACOKE BOAT RAMP ACCESS AND PARKING)
0.065 0.065 INTERSECTION LEFT ROUTE 0417 (OI RD OCRACOKE RESIDENCE ACCESS) SPU 0.079 0.079 INTERSECTION LEFT ROUTE 0932 (OI RD OCRACOKE MAINTENANCE PARKING 0.097 0.097 INTERSECTION LEFT UNPAVED ROUTE (WATER TOWER ACCESS) 0.103 0.103 SIGN RIGHT WARNING, DEAD END ROAD 0.127 0.127 INTERSECTION RIGHT UNPAVED ROUTE (GARRISH LANE) 0.132 0.132 SIGN RIGHT GUIDE, PVT GARRISH 0.132 0.132 SIGN RIGHT GUIDE, PVT WATER PLANT RD 0.145 0.145 INTERSECTION RIGHT PAVED ROUTE (MARY ANN DRIVE) PRIVATE 0.145 0.145 INTERSECTION LEFT PAVED ROUTE (WATER TOWER ACCESS) 0.152 0.152 SIGN RIGHT GUIDE, PVT MARY ANN DR 0.177 0.177 SIGN RIGHT GUIDE, SERVICE ROAD RESIDENCE AREA 0.212 0.212 SIGN RIGHT REGULATORY, STOP	0.049	0.049	INTERSECTION	LEFT	ROUTE 0417 (OI RD OCRACOKE RESIDENCE ACCESS)
0.079 0.079 INTERSECTION LEFT ROUTE 0932 (OI RD OCRACOKE MAINTENANCE PARKING 0.097 0.097 INTERSECTION LEFT UNPAVED ROUTE (WATER TOWER ACCESS) 0.103 0.103 SIGN RIGHT WARNING, DEAD END ROAD 0.127 0.127 INTERSECTION RIGHT UNPAVED ROUTE (GARRISH LANE) 0.132 0.132 SIGN RIGHT GUIDE, PVT GARRISH 0.132 0.132 SIGN RIGHT GUIDE, PVT WATER PLANT RD 0.145 0.145 INTERSECTION RIGHT PAVED ROUTE (MARY ANN DRIVE) PRIVATE 0.145 0.145 INTERSECTION LEFT PAVED ROUTE (WATER TOWER ACCESS) 0.152 SIGN RIGHT GUIDE, PVT MARY ANN DR 0.177 0.177 SIGN RIGHT GUIDE, SERVICE ROAD RESIDENCE AREA 0.212 0.212 SIGN RIGHT REGULATORY, STOP	0.055	0.063	GUARD/GUIDE WALL	LEFT	
0.0970.097INTERSECTIONLEFTUNPAVED ROUTE (WATER TOWER ACCESS)0.1030.103SIGNRIGHTWARNING, DEAD END ROAD0.1270.127INTERSECTIONRIGHTUNPAVED ROUTE (GARRISH LANE)0.1320.132SIGNRIGHTGUIDE, PVT GARRISH0.1320.132SIGNRIGHTGUIDE, PVT WATER PLANT RD0.1450.145INTERSECTIONRIGHTPAVED ROUTE (MARY ANN DRIVE) PRIVATE0.1450.145INTERSECTIONLEFTPAVED ROUTE (WATER TOWER ACCESS)0.1520.152SIGNRIGHTGUIDE, PVT MARY ANN DR0.1770.177SIGNRIGHTGUIDE, SERVICE ROAD RESIDENCE AREA0.2120.212SIGNRIGHTREGULATORY, STOP	0.065	0.065	INTERSECTION	LEFT	ROUTE 0417 (OI RD OCRACOKE RESIDENCE ACCESS) SPUR
0.103 0.103 SIGN RIGHT WARNING, DEAD END ROAD 0.127 0.127 INTERSECTION RIGHT UNPAVED ROUTE (GARRISH LANE) 0.132 0.132 SIGN RIGHT GUIDE, PVT GARRISH 0.132 0.132 SIGN RIGHT GUIDE, PVT WATER PLANT RD 0.145 0.145 INTERSECTION RIGHT PAVED ROUTE (MARY ANN DRIVE) PRIVATE 0.145 0.145 INTERSECTION LEFT PAVED ROUTE (WATER TOWER ACCESS) 0.152 0.152 SIGN RIGHT GUIDE, PVT MARY ANN DR 0.177 0.177 SIGN RIGHT GUIDE, SERVICE ROAD RESIDENCE AREA 0.212 0.212 SIGN RIGHT REGULATORY, STOP	0.079	0.079	INTERSECTION	LEFT	ROUTE 0932 (OI RD OCRACOKE MAINTENANCE PARKING)
0.1270.127INTERSECTIONRIGHTUNPAVED ROUTE (GARRISH LANE)0.1320.132SIGNRIGHTGUIDE, PVT GARRISH0.1320.132SIGNRIGHTGUIDE, PVT WATER PLANT RD0.1450.145INTERSECTIONRIGHTPAVED ROUTE (MARY ANN DRIVE) PRIVATE0.1450.145INTERSECTIONLEFTPAVED ROUTE (WATER TOWER ACCESS)0.1520.152SIGNRIGHTGUIDE, PVT MARY ANN DR0.1770.177SIGNRIGHTGUIDE, SERVICE ROAD RESIDENCE AREA0.2120.212SIGNRIGHTREGULATORY, STOP	0.097	0.097	INTERSECTION	LEFT	UNPAVED ROUTE (WATER TOWER ACCESS)
0.1320.132SIGNRIGHTGUIDE, PVT GARRISH0.1320.132SIGNRIGHTGUIDE, PVT WATER PLANT RD0.1450.145INTERSECTIONRIGHTPAVED ROUTE (MARY ANN DRIVE) PRIVATE0.1450.145INTERSECTIONLEFTPAVED ROUTE (WATER TOWER ACCESS)0.1520.152SIGNRIGHTGUIDE, PVT MARY ANN DR0.1770.177SIGNRIGHTGUIDE, SERVICE ROAD RESIDENCE AREA0.2120.212SIGNRIGHTREGULATORY, STOP	0.103	0.103	SIGN	RIGHT	WARNING, DEAD END ROAD
0.1320.132SIGNRIGHTGUIDE, PVT WATER PLANT RD0.1450.145INTERSECTIONRIGHTPAVED ROUTE (MARY ANN DRIVE) PRIVATE0.1450.145INTERSECTIONLEFTPAVED ROUTE (WATER TOWER ACCESS)0.1520.152SIGNRIGHTGUIDE, PVT MARY ANN DR0.1770.177SIGNRIGHTGUIDE, SERVICE ROAD RESIDENCE AREA0.2120.212SIGNRIGHTREGULATORY, STOP	0.127	0.127	INTERSECTION	RIGHT	UNPAVED ROUTE (GARRISH LANE)
0.1450.145INTERSECTIONRIGHTPAVED ROUTE (MARY ANN DRIVE) PRIVATE0.1450.145INTERSECTIONLEFTPAVED ROUTE (WATER TOWER ACCESS)0.1520.152SIGNRIGHTGUIDE, PVT MARY ANN DR0.1770.177SIGNRIGHTGUIDE, SERVICE ROAD RESIDENCE AREA0.2120.212SIGNRIGHTREGULATORY, STOP	0.132	0.132	SIGN	RIGHT	GUIDE, PVT GARRISH
0.145 0.145 INTERSECTION LEFT PAVED ROUTE (WATER TOWER ACCESS) 0.152 0.152 SIGN RIGHT GUIDE, PVT MARY ANN DR 0.177 0.177 SIGN RIGHT GUIDE, SERVICE ROAD RESIDENCE AREA 0.212 0.212 SIGN RIGHT REGULATORY, STOP	0.132	0.132	SIGN	RIGHT	GUIDE, PVT WATER PLANT RD
0.152 0.152 SIGN RIGHT GUIDE, PVT MARY ANN DR 0.177 0.177 SIGN RIGHT GUIDE, SERVICE ROAD RESIDENCE AREA 0.212 0.212 SIGN RIGHT REGULATORY, STOP	0.145	0.145	INTERSECTION	RIGHT	PAVED ROUTE (MARY ANN DRIVE) PRIVATE
0.177 0.177 SIGN RIGHT GUIDE, SERVICE ROAD RESIDENCE AREA 0.212 0.212 SIGN RIGHT REGULATORY, STOP	0.145	0.145	INTERSECTION	LEFT	PAVED ROUTE (WATER TOWER ACCESS)
0.212 0.212 SIGN RIGHT REGULATORY, STOP	0.152	0.152	SIGN	RIGHT	GUIDE, PVT MARY ANN DR
	0.177	0.177	SIGN	RIGHT	GUIDE, SERVICE ROAD RESIDENCE AREA
0.240	0.212	0.212	SIGN	RIGHT	REGULATORY, STOP
	0.240	0.240	ROUTE END	N/A	TO END

ROUTE 0250: HI RD OLD SITE ROAD

FROM MILEPOST	TO MILEPOST	FEATURE	SIDE	COMMENT
0.000	0.000	ROUTE BEGIN	N/A	FROM ROUTE 0012 AT MP 0.80 ON LEFT
0.000	0.000	INTERSECTION	LEFT	ROUTE 0012 (HI RD LIGHTHOUSE ROAD)
0.000	0.000	INTERSECTION	RIGHT	ROUTE 0012 (HI RD LIGHTHOUSE ROAD)
0.000	0.000	SIGN	RIGHT	REGULATORY, STOP
0.009	0.009	SIGN	RIGHT	GUIDE, NC HWY. 12
0.045	0.045	SIGN	RIGHT	GUIDE, BEACH PARKING OLD LIGHTHOUSE SITE
0.055	0.077	GUARD/GUIDE WALL	RIGHT	
0.060	0.080	GUARD/GUIDE WALL	LEFT	
0.078	0.078	SIGN	RIGHT	REGULATORY, STOP
0.078	0.078	SIGN	RIGHT	REGULATORY, ALL WAY
0.078	0.078	FIRE HYDRANT	LEFT	
0.080	0.080	INTERSECTION	N/A	ROUTE 0935 (HI RD OLD LIGHTHOUSE SITE OVERFLOW PARKING)
0.080	0.080	INTERSECTION	RIGHT	ABANDONED ROUTE
0.080	0.080	INTERSECTION	LEFT	ROUTE 0916 (HI RD OLD LIGHTHOUSE PARKING)
0.080	0.080	ROUTE END	N/A	TO ROUTE 0935 AHEAD AND ROUTE 0916 ON LEFT

ROUTE 0400: BI RD PARK SERVICE ROAD

FROM MILEPOST	TO MILEPOST	FEATURE	SIDE	COMMENT
0.000	0.000	ROUTE BEGIN	N/A	FROM ROUTE 0011 AT MP 0.13 ON RIGHT
0.000	0.000	INTERSECTION	LEFT	ROUTE 0011 (BI RD S OLD OREGON INLET ROAD)
0.000	0.000	INTERSECTION	RIGHT	ROUTE 0011 (BI RD S OLD OREGON INLET ROAD)
0.002	0.002	SIGN	RIGHT	REGULATORY, STOP
0.016	0.016	SIGN	RIGHT	GUIDE, BODIE ISLAND MAINTENANCE
0.026	0.029	CURB	LEFT	
0.028	0.028	INTERSECTION	LEFT	ROUTE 0902 (BI RD BODIE ISLAND MAINTENANCE AREA)
0.033	0.037	CURB	LEFT	
0.067	0.067	INTERSECTION	LEFT	ROUTE 0937 (BI RD MAINTENANCE OVERFLOW PARKING)
0.090	0.090	INTERSECTION	RIGHT	UNPAVED ROUTE
0.097	0.097	SIGN	LEFT	GUIDE, PRIVATE RESIDENCE
0.097	0.097	SIGN	LEFT	REGULATORY, AUTHORIZED VEHICLES ONLY
0.097	0.097	SIGN	LEFT	REGULATORY, DO NOT ENTER
0.097	0.097	SIGN	RIGHT	REGULATORY, EMERGENCY AND AUTHORIZED VEHICLES ONLY
0.097	0.097	SIGN	RIGHT	REGULATORY, STOP
0.157	0.157	SIGN	LEFT	REGULATORY, AUTHORIZED VEHICLES ONLY
0.160	0.160	FIRE HYDRANT	LEFT	
0.194	0.194	INTERSECTION	RIGHT	ROUTE 0956AZ (BI RD PARK SERVICE ROAD PARKING A)
0.214	0.214	INTERSECTION	RIGHT	ROUTE 0956AZ (BI RD PARK SERVICE ROAD PARKING A)
0.219	0.219	FIRE HYDRANT	LEFT	
0.256	0.256	SIGN	RIGHT	REGULATORY, SPEED LIMIT 15
0.280	0.280	INTERSECTION	LEFT	ROUTE 0956BZ (BI RD PARK SERVICE ROAD PARKING B)
0.298	0.298	FIRE HYDRANT	LEFT	
0.312	0.312	INTERSECTION	LEFT	ROUTE 0956CZ (BI RD PARK SERVICE ROAD PARKING C)
0.340	0.340	INTERSECTION	LEFT	ROUTE 0400 (BI RD PARK SERVICE ROAD)
0.372	0.372	INTERSECTION	RIGHT	ROUTE 0956DZ (BI RD PARK SERVICE ROAD PARKING D)
0.383	0.383	FIRE HYDRANT	RIGHT	
0.387	0.387	INTERSECTION	RIGHT	ROUTE 0956EZ (BI RD PARK SERVICE ROAD PARKING E)
0.390	0.390	INTERSECTION	LEFT	ROUTE 0400 (BI RD PARK SERVICE ROAD)
0.390	0.390	INTERSECTION	RIGHT	ROUTE 0400 (BI RD PARK SERVICE ROAD)
0.390	0.390	ROUTE END	N/A	TO END OF LOOP

ROUTE 0401: BI RD OREGON INLET COAST GUARD ACCESS

FROM MILEPOST	TO MILEPOST	FEATURE	SIDE	COMMENT
0.000	0.000	ROUTE BEGIN	N/A	FROM ROUTE 5012H AT MP 3.18 ON RIGHT
0.000	0.000	INTERSECTION	LEFT	ROUTE 5012H (HI RD STATE ROUTE 12)
0.000	0.000	INTERSECTION	RIGHT	ROUTE 5012H (HI RD STATE ROUTE 12)
0.006	0.034	CURB	LEFT	
0.007	0.007	SIGN	LEFT	REGULATORY, STOP
0.008	0.008	SIGN	RIGHT	REGULATORY, STOP
0.026	0.026	SIGN	RIGHT	GUIDE, OREGON INLET FISHING CENTER BOAT RAMP U.S. COAST GUARD
0.033	0.033	SIGN	LEFT	REGULATORY, GRAPHIC SIGN, NO TEXT
0.033	0.033	SIGN	LEFT	REGULATORY, ONLY
0.038	0.038	INTERSECTION	LEFT	ROUTE 0208 (BI RD OREGON INLET MARINA ACCESS AND PARKING)
0.046	0.046	INTERSECTION	LEFT	ROUTE 0209 (BI RD OREGON INLET SMALL BOAT ACCESS AND PARKING)
0.053	0.053	SIGN	LEFT	REGULATORY, U.S. DEPARTMENT OF HOMELAND SECURITY UNITED STATES COAST GUARD STATION OREGON INLET, N.C.
0.056	0.065	GUARD/GUIDE WALL	LEFT	
0.059	0.059	SIGN	RIGHT	REGULATORY, NOTICE THIS ROAD IS FOR COAST GUARD RELATED USE ONLY
0.059	0.059	SIGN	RIGHT	REGULATORY, STOP
0.061	0.080	GUARD/GUIDE WALL	LEFT	
0.082	0.087	GUARD/GUIDE WALL	LEFT	
0.082	0.082	CULVERT	N/A	
0.095	0.238	GUARD/GUIDE WALL	LEFT	
0.140	0.140	CULVERT	N/A	
0.179	0.179	CULVERT	N/A	
0.200	0.200	SIGN	RIGHT	REGULATORY, SPEED LIMIT 15
0.205	0.205	SIGN	LEFT	GUIDE, UNABLE TO READ FROM VIDEO
0.214	0.214	CULVERT	N/A	
0.228	0.228	SIGN	RIGHT	REGULATORY, NO PARKING
0.245	0.245	SIGN	LEFT	REGULATORY, U.S. DEPARTMENT OF HOMELAND SECURITY UNITED STATES COAST GUARD STATION OREGON INLET, N.C.
0.250	0.250	SIGN	N/A	REGULATORY, STOP
0.250	0.250	SIGN	RIGHT	REGULATORY, WARNING U.S. COAST GUARD PROPERTY AUTHORIZED PERSONNEL ONLY AUTHORIZED ENTRY INTO THIS AREA CONSTITU
0.250	0.250	SIGN	N/A	GUIDE, U.S. PROPERTY NO TRESPASSING

ROUTE 0401: BI RD OREGON INLET COAST GUARD ACCESS

MILEPOST	MILEPOST	FEATURE	SIDE	COMMENT
0.250	0.250	INTERSECTION	N/A	PAVED ROUTE (COAST GUARD STREET)
0.250	0.250	GATE	N/A	
0.250	0.250	ROUTE END	N/A	TO COAST GUARD FACILITY ENTRANCE GATE

ROUTE 0405: BI RD BODIE ISLAND SUB DISTRICT BONE YARD ROAD

FROM MILEDOST	TO		CIDE	COMMENT
MILEPOST	MILEPOST	FEATURE	SIDE	COMMENT
0.000	0.000	ROUTE BEGIN	N/A	FROM ROUTE 0202 AT MP 0.73 ON RIGHT
0.000	0.000	INTERSECTION	LEFT	ROUTE 0202 (BI RD BAY DRIVE)
0.000	0.000	INTERSECTION	RIGHT	ROUTE 0202 (BI RD BAY DRIVE)
0.008	0.008	SIGN	RIGHT	REGULATORY, AUTHORIZED VEHICLES ONLY
0.008	0.008	GATE	N/A	RECTANGLE WITH "X" IN MIDDLE
0.292	0.292	INTERSECTION	RIGHT	UNPAVED PARKING
0.300	0.300	INTERSECTION	N/A	UNPAVED ROUTE
0.300	0.300	ROUTE END	N/A	TO END AT MAINTENANCE YARD

ROUTE 0410: HI RD LOGGERHEAD LANE

FROM MILEPOST	TO MILEPOST	FEATURE	SIDE	COMMENT
0.000	0.000	ROUTE BEGIN	N/A	FROM ROUTE 0012 AT MP 1.28 ON RIGHT
0.000	0.000	INTERSECTION	LEFT	ROUTE 0012 (HI RD LIGHTHOUSE ROAD)
0.000	0.000	INTERSECTION	RIGHT	ROUTE 0012 (HI RD LIGHTHOUSE ROAD)
0.002	0.002	SIGN	RIGHT	REGULATORY, STOP
0.009	0.009	SIGN	RIGHT	GUIDE, NO PARKING
0.009	0.009	SIGN	RIGHT	REGULATORY, AUTHORIZED VEHICLES ONLY
0.023	0.023	SIGN	RIGHT	GUIDE, SERVICE ROAD MAINTENANCE AND RESIDENCE AREA
0.023	0.023	SIGN	RIGHT	GUIDE, U.S. PROPERTY NO TRESPASSING
0.064	0.064	CULVERT	N/A	
0.076	0.076	INTERSECTION	RIGHT	ROUTE 0411 (HI RD CABIN ROAD)
0.084	0.084	SIGN	LEFT	GUIDE, CABIN RD
0.121	0.121	SIGN	RIGHT	GUIDE, HATTERAS ISLAND MAINTENANCE FACILITY
0.139	0.139	INTERSECTION	LEFT	ROUTE 0918 (HI RD BUXTON MAINTENANCE ACCESS)
0.150	0.150	SIGN	RIGHT	GUIDE, RESIDENTS & GUESTS ONLY
0.178	0.178	SIGN	RIGHT	REGULATORY, SPEED LIMIT 15
0.252	0.252	FIRE HYDRANT	RIGHT	
0.325	0.325	FIRE HYDRANT	RIGHT	
0.385	0.385	FIRE HYDRANT	RIGHT	
0.471	0.471	FIRE HYDRANT	RIGHT	
0.514	0.514	INTERSECTION	RIGHT	PAVED ROUTE (WATER TOWER ACCESS)
0.565	0.565	GATE	N/A	
0.565	0.565	SIGN	N/A	REGULATORY, RESTRICTED AREA AUTHORIZED PERSONNEL ONLY
0.591	0.591	GATE	N/A	
0.591	0.591	SIGN	RIGHT	REGULATORY, RESTRICTED AREA AUTHORIZED PERSONNEL ONLY
0.721	0.721	SIGN	RIGHT	REGULATORY, SPEED LIMIT 15
0.772	0.772	FIRE HYDRANT	RIGHT	
0.804	0.804	FIRE HYDRANT	RIGHT	
0.891	0.891	SIGN	RIGHT	REGULATORY, SPEED LIMIT 15
0.923	0.923	INTERSECTION	RIGHT	ROUTE 0423 (HI RD BUXTON BONEYARD ACCESS)
0.932	0.932	INTERSECTION	RIGHT	UNPAVED PARKING
0.974	0.974	INTERSECTION	RIGHT	ROUTE 0918 (HI RD BUXTON MAINTENANCE ACCESS)
1.033	1.033	SIGN	RIGHT	WARNING, DEAD END

ROUTE 0410: HI RD LOGGERHEAD LANE

TO

MILEPOST	MILEPOST	FEATURE	SIDE	COMMENT
1.051	1.051	SIGN	RIGHT	REGULATORY, STOP
1.060	1.060	INTERSECTION	LEFT	ROUTE 0918 (HI RD BUXTON MAINTENANCE ACCESS)
1.060	1.060	INTERSECTION	RIGHT	ROUTE 0918 (HI RD BUXTON MAINTENANCE ACCESS)
1.060	1.060	ROUTE END	N/A	TO END AT ROUTE 0918

ROUTE 0411: HI RD CABIN ROAD

FROM	TO			
MILEPOST	MILEPOST	FEATURE	SIDE	COMMENT
0.000	0.000	ROUTE BEGIN	N/A	FROM ROUTE 0410 AT MP 0.08 ON RIGHT
0.000	0.000	INTERSECTION	LEFT	ROUTE 0410 (HI RD LOGGERHEAD LANE)
0.000	0.000	INTERSECTION	RIGHT	ROUTE 0410 (HI RD LOGGERHEAD LANE)
0.004	0.004	SIGN	RIGHT	REGULATORY, STOP
0.034	0.034	FIRE HYDRANT	LEFT	
0.070	0.070	ROUTE END	N/A	TO END

ROUTE 0417: OI RD OCRACOKE RESIDENCE ACCESS

FROM MILEPOST	TO MILEPOST	FEATURE	SIDE	COMMENT
0.000	0.000	ROUTE BEGIN	N/A	FROM ROUTE 0241 AT MP 0.05 ON LEFT
0.000	0.000	INTERSECTION	LEFT	ROUTE 0241 (OI RD OCRACOKE RESIDENCE ROAD)
0.000	0.000	INTERSECTION	RIGHT	ROUTE 0241 (OI RD OCRACOKE RESIDENCE ROAD)
0.004	0.004	SIGN	RIGHT	REGULATORY, STOP
0.007	0.012	GUARD/GUIDE WALL	RIGHT	
0.007	0.007	SIGN	RIGHT	GUIDE, PVT NPS RD
0.015	0.015	INTERSECTION	RIGHT	ROUTE 0417 (OI RD OCRACOKE RESIDENCE ACCESS) SPUR
0.019	0.019	SIGN	RIGHT	GUIDE, NO TRESPASSING
0.019	0.019	SIGN	RIGHT	REGULATORY, AUTHORIZED VEHICLES ONLY
0.019	0.019	SIGN	RIGHT	WARNING, DEAD END
0.023	0.023	SIGN	RIGHT	GUIDE, SERVICE ROAD RESIDENCE AREA
0.023	0.023	SIGN	RIGHT	GUIDE, U.S. PROPERTY NO TRESPASSING
0.090	0.090	FIRE HYDRANT	LEFT	
0.120	0.120	ROUTE END	N/A	TO END AT BACK OF MAINTENANCE AREA

ROUTE 0419: HI RD NEWMAN SCHOONER ENTRANCE ROAD

FROM MILEPOST	TO MILEPOST	FEATURE	SIDE	COMMENT
0.000	0.000	ROUTE BEGIN	N/A	FROM ENTRANCE GATE AT END OF ROUTE 5230
0.000	0.000	INTERSECTION	N/A	ROUTE 5230 (HI RD COAST GUARD ACCESS AT HATTERAS)
0.004	0.008	GUARD/GUIDE WALL	RIGHT	
0.004	0.015	GUARD/GUIDE WALL	LEFT	
0.011	0.011	INTERSECTION	RIGHT	ROUTE 0953AZ (HI RD SCHOONER ENTRANCE ROAD PARKING A)
0.017	0.034	GUARD/GUIDE WALL	RIGHT	
0.018	0.018	GATE	N/A	METAL POLE AND METAL SWING ARM
0.020	0.089	GUARD/GUIDE WALL	LEFT	
0.034	0.034	INTERSECTION	RIGHT	ROUTE 0420 (HI RD NEWMAN SCHOONER LOOP ROAD)
0.041	0.045	GUARD/GUIDE WALL	RIGHT	
0.042	0.042	SIGN	RIGHT	REGULATORY, STOP
0.080	0.096	GUARD/GUIDE WALL	RIGHT	
0.090	0.090	FIRE HYDRANT	LEFT	
0.135	0.135	INTERSECTION	RIGHT	ROUTE 0953BZ (HI RD SCHOONER ENTRANCE ROAD PARKING B)
0.140	0.140	INTERSECTION	RIGHT	ROUTE 0420 (HI RD NEWMAN SCHOONER LOOP ROAD)
0.140	0.140	INTERSECTION	LEFT	ROUTE 0420 (HI RD NEWMAN SCHOONER LOOP ROAD)
0.140	0.140	ROUTE END	N/A	TO ROUTE 0420 (HI RD NEWMAN SCHOONER LOOP ROAD) AT MP 0.32 (ON RIGHT)

ROUTE 0420: HI RD NEWMAN SCHOONER LOOP ROAD

FROM MILEPOST	TO MILEPOST	FEATURE	SIDE	COMMENT
0.000	0.000	ROUTE BEGIN	N/A	FROM ROUTE 0419 AT MP 0.03 ON RIGHT
0.000	0.000	INTERSECTION	RIGHT	ROUTE 0419 (HI RD NEWMAN SCHOONER ENTRANCE ROAD)
0.000	0.000	INTERSECTION	LEFT	ROUTE 0419 (HI RD NEWMAN SCHOONER ENTRANCE ROAD)
0.005	0.010	GUARD/GUIDE WALL	RIGHT	
0.007	0.007	SIGN	RIGHT	GUIDE, 2
0.008	0.008	SIGN	LEFT	GUIDE, 1
0.018	0.018	SIGN	LEFT	REGULATORY, ONE WAY
0.021	0.038	GUARD/GUIDE WALL	LEFT	
0.029	0.029	INTERSECTION	RIGHT	ROUTE 0954AZ (HI RD SCHOONER LOOP ROAD PARKING A)
0.038	0.086	CURB	RIGHT	
0.081	0.081	SIGN	RIGHT	REGULATORY, SPEED LIMIT 10
0.081	0.081	SIGN	RIGHT	WARNING, SLOW CHILDREN
0.088	0.160	CURB	RIGHT	
0.099	0.099	INTERSECTION	LEFT	ROUTE 0954BZ (HI RD SCHOONER LOOP ROAD PARKING B)
0.100	0.100	FIRE HYDRANT	LEFT	
0.157	0.157	FIRE HYDRANT	LEFT	
0.160	0.160	INTERSECTION	LEFT	ROUTE 0955 (HI RD SCHOONER LOOP ROAD FUEL STATION)
0.163	0.167	CURB	RIGHT	
0.166	0.191	CURB	LEFT	
0.182	0.182	INTERSECTION	RIGHT	ROUTE 0954CZ (HI RD SCHOONER LOOP ROAD PARKING C)
0.208	0.208	INTERSECTION	RIGHT	ROUTE 0954DZ (HI RD SCHOONER LOOP ROAD PARKING D)
0.212	0.212	INTERSECTION	LEFT	ROUTE 0954EZ (HI RD SCHOONER LOOP ROAD PARKING E)
0.223	0.223	FIRE HYDRANT	LEFT	
0.227	0.263	CURB	RIGHT	
0.229	0.243	GUARD/GUIDE WALL	LEFT	
0.248	0.248	SIGN	LEFT	REGULATORY, NO SKATES SKATEBOARDS BICYCLES OR ROLLERBLADES ON COURT SURFACE
0.260	0.260	INTERSECTION	LEFT	ROUTE 0954FZ (HI RD SCHOONER LOOP ROAD PARKING F)
0.285	0.285	SIGN	LEFT	REGULATORY, SPEED LIMIT 10
0.288	0.288	INTERSECTION	RIGHT	ROUTE 0954GZ (HI RD SCHOONER LOOP ROAD PARKING G)
0.292	0.292	FIRE HYDRANT	LEFT	
0.317	0.336	GUARD/GUIDE WALL	LEFT	
0.319	0.319	INTERSECTION	RIGHT	ROUTE 0419 (HI RD NEWMAN SCHOONER ENTRANCE ROAD)
0.319	0.319	SIGN	LEFT	REGULATORY, ONE WAY

ROUTE 0420: HI RD NEWMAN SCHOONER LOOP ROAD

FROM MILEPOST	TO MILEPOST	FEATURE	SIDE	COMMENT
0.324	0.324	INTERSECTION	RIGHT	ROUTE 0954HZ (HI RD SCHOONER LOOP ROAD PARKING H)
0.330	0.350	GUARD/GUIDE WALL	RIGHT	
0.344	0.344	FIRE HYDRANT	RIGHT	
0.349	0.349	SIGN	LEFT	GUIDE, 2
0.349	0.349	SIGN	RIGHT	GUIDE, 1
0.350	0.350	INTERSECTION	LEFT	ROUTE 0420 (HI RD NEWMAN SCHOONER LOOP ROAD)
0.350	0.350	INTERSECTION	RIGHT	ROUTE 0420 (HI RD NEWMAN SCHOONER LOOP ROAD)
0.350	0.350	ROUTE END	N/A	TO END OF LOOP

Cape Hatteras National Seashore



Section 10 Appendix

APPENDIX A: GLOSSARY OF TERMS AND ABBREVIATIONS

TERM OR

ABBREVIATION DESCRIPTION OR DEFINITION

AADT (Annual Average Daily Traffic) The estimate of typical daily traffic

on a road segment for all days of the week over the period of one

year.

CRS Condition Rating Sheets. (Section 5)

Excellent rating with an index value of 95 or greater

Fair rating with an index value from 61 to 84

Func. Class Funtional Classification (see Route ID, Section 4)

Good Good rating with an index value from 85 to 94

IRI International Roughness Index

Lane Width Width from road centerline to fogline, or from centerline to edge-of-

pavement when no fogline exists

MRR Manually Rated Route

N/A Not Applicable

NC Not Collected

Paved Width Width from edge-of-pavement to edge-of-pavement

PCR Pavement Condition Rating (Appendix B, Section 10)

Poor Poor Rating with an index value of 60 or less

RCI Roughness Condition Index

SADT (Seasonal Annual Daily Traffic) The AADT adjusted to represent

just the period of the year containing 80 percent of the total annual

traffic.

SCR Surface Condition Rating (Appendix B, Section 10)

Shoulder Width Distance from fogline to hinge point, or if no fogline, from edge-of-

pavement to hinge point.

APPENDIX B: DESCRIPTION OF RATING SYSTEM

A numerical roadway rating system is used to describe the overall condition of the paved roadways and paved parking areas. In this system, a numerical rating between 0 and 100 is ascribed to each 0.02 miles of road. This numerical rating is called a Pavement Condition Rating (PCR). A "perfect" road, newly constructed with no surface distresses and a smooth surface, would be assigned a PCR rating of 100. Based on the type, severity, and extent of surface distresses points are deducted from 100 to arrive at the final PCR.

Data is collected on the following distresses and conditions:

- Alligator Cracking a series of interconnecting cracks resembling alligator skin or chicken wire, which can occur anywhere in the lane.
- **Longitudinal Cracking** cracks which are parallel to the pavement centerline or asphalt lay-down direction.
- **Transverse Cracking** cracks perpendicular to the pavement centerline.
- **Pothole (patch)** a bowl-shaped hole in the pavement surface. May be patched or not.
- **Rutting** surface depressions in the wheel paths.
- Roughness is collected as International Roughness Index (IRI) and is used in the PCR formula. Roughness is measured in inches of vertical displacement of the vehicle per mile traveled.

A Distress Rating Index value is calculated for each of the individual distresses at the 0.02 mile, or every 105.6 feet.

Calculation of Index Values

Note: Index values < 0 default to 0. Index values > 100 default to 100.

For all indices, a higher value indicates a better road condition, and a lower value indicates a poorer road condition.

All severity protocols are taken from the SHRP Distress Identification Manual.

Condition Ranges for all Indices

Excellent >=95
Good >=85 and <95
Fair >60 and <85
Poor <=60

Alligator Crack Index

```
AC_{INDEX} = 100 - 40 * [(\%LOW / 70) + (\%MED / 30) + (\%HI / 10)]
```

Where:

The values %LOW, %MED and %HI describe the percent of the total WX measured area that is affected by alligator cracking of each severity level. These values range from ≥ 0 to ≤ 100 .

%LOW = (Total square area WX measured low severity alligator cracking) / (Section length * WX measured lane width)

%MED = (Total square area WX measured medium severity alligator cracking) / (Section length * WX measured lane width)

% HI = (Total square area WX measured high severity alligator cracking) / (Section length * WX measured lane width)

The denominators 70, 30, and 10 are the maximum allowable extents for the numerator value in the same units. For example, low severity alligator cracking totaling 70% of the measured section area would alone fail that section of road for this index.

The threshold for failure for this index is $AC_{INDEX} = 60$.

Severity Levels:

Low severity alligator cracking describes an area of cracks with no or only a few connecting cracks; cracks are not spalled (cracked, broken, chipped, frayed along the cracks); pumping (water seepage from beneath the pavement through the cracks) is not evident. Any sealed alligator cracks are low severity alligator cracks, as long as the sealant is still in good condition. If the sealant has reopened, and the crack is visible and can be measured, the crack severity is assigned according to that measurement.

Medium severity alligator cracking describes an area of interconnected cracks forming a complete pattern; cracks may be slightly spalled; pumping is not evident.

High severity alligator cracking describes an area of moderately or severely spalled interconnected cracks forming a complete pattern; pieces may move when subjected to traffic; pumping may be evident.

Longitudinal Crack Index

```
LC_{INDEX} = 100 - 40 * [(\%LOW / 350) + (\%MED / 200) + (\%HI / 75)]
```

Where:

The values %LOW, %MED and %HI describe the length of longitudinal cracking of each severity as a percent of the section length. These values are ≥ 0 and can exceed 100.

%LOW = (Total linear feet WX measured low severity longitudinal cracking) / (Section length in linear feet)

%MED = (Total linear feet WX measured medium severity longitudinal cracking) / (Section length in linear feet)

%HI = (Total linear feet WX measured high severity longitudinal cracking) / (Section length in linear feet)

The denominators 350, 200, and 75 are the maximum allowable extents for the numerator value in the same units. For example, medium severity longitudinal cracking with a total length that is 200% of the length of the section would alone fail that section of road for this index.

The threshold for failure for this index is $LC_INDEX = 60$.

Severity Levels:

Low severity longitudinal cracks have a mean width $\leq \frac{1}{4}$ ", or are sealed cracks of indeterminate width whose sealant material is in good condition.

Medium severity longitudinal cracks have a mean width $> \frac{1}{4}$ " and $\le \frac{3}{4}$ ".

High severity longitudinal cracks have a mean width $> \frac{3}{4}$ ".

Transverse Crack Index

```
TC_{INDEX} = 100 - \{ [20 * ((LOW / 15.1) + (MED / 7.5))] + [40 * (HI / 1.9)] \}
```

Where:

The values LOW, MED and HI describe a count of the total number of transverse cracks of each severity level, where one transverse crack unit is equal to the WX measured lane width. These values are ≥ 0 .

LOW = (Total linear feet WX measured low severity transverse cracking) / (WX measured lane width)
MED = (Total linear feet WX measured medium severity transverse cracking) / (WX measured lane width)
HI = (Total linear feet WX measured high severity transverse cracking) / (WX measured lane width)

The denominators 15.1, 7.5, and 1.9 are the maximum allowable extents for the numerator value in the same units. For example, high severity transverse cracking with a total length that amounts to 1.9 times the WX measured lane width would alone fail that section of road for this index.

The threshold for failure for this index is TC_INDEX = 60.

Severity Levels:

Low severity transverse cracks have a mean width $\leq \frac{1}{4}$ ", or are sealed cracks of indeterminate width whose sealant material is in good condition.

Medium severity transverse cracks have a mean width $> \frac{1}{4}$ " and $\leq \frac{3}{4}$ ".

High severity transverse cracks have a mean width $> \frac{3}{4}$ ".

Patching Index

```
PATCH_INDEX = 100 - 40 * (\% PATCHING / 80)
```

Where:

The value %PATCHING describes the percent of the total WX measured area that is affected by patching. This value ranges from ≥ 0 to ≤ 100 .

```
%PATCHING = (Total area WX measured patching) / (Section length * WX measured lane width)
```

The denominator 80 is the maximum allowable extent for the numerator value in the same units. Patching totaling 80% or more of the measured section area fails a section of road for this index.

The threshold for failure for this index is PATCH INDEX = 60.

There are no severity levels for patching.

Rutting Index

```
RUT_INDEX = 100 - 40 * [(%LOW / 160) + (%MED / 80) + (%HI / 40)]
```

Where:

10 ARAN rut depth measurements are taken per full .02 section for each of 2 wheel paths (left and right), resulting in a total of 20 measurements taken for both wheel paths. The values %LOW, %MED and %HI describe the number of ARAN rut depth measurements of both wheel paths in the section whose values are of each severity level, calculated as a percentage of the total number of ARAN rut depth measurements taken for a single wheel path in the section. These values range from ≥ 0 to ≤ 200 .

%LOW = (Total number of ARAN measured low severity ruts in section for both wheel paths) / (Total number of ARAN rut measurements in section for a single wheel path)

%MED = (Total number of ARAN measured medium severity ruts in section for both wheel paths) / (Total number of ARAN rut measurements in section for a single wheel path)

%HI = (Total number of ARAN measured high severity ruts in section for both wheel paths) / (Total number of ARAN rut measurements in section for a single wheel path)

The denominators 160, 80, and 40 are the maximum allowable extents for the numerator value in the same units. For example, low severity ruts recorded in 16 of the 20 total readings (or 160% of a full wheel path's worth of readings) for a full .02 section would fail that section for this index.

The threshold for failure for this index is $RUT_INDEX = 60$.

Severity Levels:

Ruts with an ARAN measured depth < 0.20" are not included in the distress calculations.

Low severity ruts have an ARAN measured depth ≥ 0.20 " and ≤ 0.49 ".

Medium severity ruts have an ARAN measured depth ≥ 0.50 " and ≤ 0.99 ".

High severity ruts have an ARAN measured depth ≥ 1.00 ".

Roughness Condition Index

```
RCI = 32 * [5 * (2.718282 ^ (-0.0041 * AVG IRI))]
```

Where:

The value AVG IRI describes the average value of the Left IRI and Right IRI measurements for the section. This value can range from approximately 40 to over 1000.

```
AVG IRI = (ARAN measured Left IRI + ARAN measured Right IRI) / 2
```

There is no applicable threshold for failure for this index.

NOTE: Collection of roughness data is dependent on the data collection vehicle traveling at a minimum speed of 12 mph. In the event that a route cannot be safely traveled at this minimum speed, and results in no roughness data, the SCR only will be calculated.

Surface Condition Rating Index

```
\mathbf{SCR} = 100 - [(100 - AC\_INDEX) + (100 - LC\_INDEX) + (100 - TC\_INDEX) + (100 - PATCH\_INDEX) + (100 - RUT\_INDEX)]
```

Where:

See above for determinations of AC_INDEX, LC_INDEX, TC_INDEX, PATCH_INDEX and RUT_INDEX.

The threshold for failure for this index is SCR = 60.

Pavement Condition Rating Index Asphaltic Concrete Pavement (AS)

```
PCR = (0.60 * SCR) + (0.40 * RCI)
```

Where:

See above for determinations of SCR and RCI.

The values 0.60 and 0.40 function as weights within the formula.

If SCR equals zero (which means that the road surface condition is very poor), then the formula simply reduces to: PCR = 0.40 * RCI.

If RCI equals zero (which means that this value was not available for some reason), then the formula becomes: PCR = SCR.

The threshold for failure for this index is PCR = 60.

Pavement Condition Rating Index Portland Cement Concrete Pavement (CO)

Concrete PCR = $-0.0012(IRI^2)+0.0499(IRI)+99.542$

Where:

The threshold for failure for this index is PCR = 60.

Parking Lot and Manually Rated Road Condition Rating

Surface Condition Distresses- Chip Seal:

Raveling – loss of surface rock chips revealing previous surface

Bleeding – asphalt or tar is bleeding through to the surface where surface looks slick with asphalt

Rutting

Potholes/Patching

Ratings - Chip Seal:

Excellent – None of the surface affected by the above (recently constructed)

Good – Less than 10% of surface affected by the above

Fair – Between 10% and 40% of surface affected by the above

Poor – More than 40% of surface affected by the above

Surface Condition - Asphalt:

Cracking of any type

Rutting

Potholes/Patching

Ratings - Asphalt:

Excellent – None of the surface affected by the above (recently constructed)

Good – Less than 10% of surface affected by the above

Fair – Between 10% and 40% of surface affected by the above

Poor – More than 40% of surface affected by the above

Index Values of Visual Ratings on Parking Lots and Manually Rated Roads

Under Construction 100

Excellent 97

Good 90

Fair 73

Poor 45

APPENDIX C: GENERAL INFORMATION ON RIP SYSTEMS

DMI (Distance Measuring Instrument)

The DMI (Distance Measuring Instrument) obtains road length measurements that are highly accurate (to 0.001 miles). The DMI is connected to the outside of the rear wheel on the driver's side, and is wired into the antilock braking system (ABS). The number of pulses recorded for each wheel rotation by the ABS is registered by the DMI, which transmits a measurement of distance traveled to the processing computers in the ARAN. The DMI distance measurements are the foundation to which all the other subsystems are tied.

Digital Image Information

All images collected in Cycle 4 are digital images in .jpg format. These images provide adequate resolution for identifying sign and feature inventories and pavement evaluations. The images can be viewed with an interactive software program called VisiData. Each park will receive a copy of the VisiData program. Cycle 4 data, as well as Cycle 3 data, can be viewed using the Visi-Data software program. This program is a data presentation and analysis tool that can be accessed either at the individual park, park region or at NPS headquarters. The data is organized in a hierarchical manner and presented in tabular and graphical formats. The user is able to perform queries and drill down through the data to find the particular information they are looking for. Associated digital right-of-way images from either the LAN, USB port, individual DVD can be presented along with GPS locations.

Right-of-way (ROW) Video

Three digital cameras are mounted above the vehicle's windshield that point directly forward and slightly to the left and right. These cameras each collect one image every 0.002 miles (10.56 feet) in the primary-direction lane, to give a panoramic field-of-view of about 160 degrees. (Forward-facing video from the center camera only is collected in the opposite-direction lane of travel.)

If data collection speed exceeds 35-40 mph, the network and storage computers may become overwhelmed and may begin to drop individual video frames. Occasional common video quality issues include sun glare and rapid changes between sunlight and shadow. The camera system is equipped with auto risers that sometimes cannot adjust quickly enough to collect optimal video images.

FHWA ARAN CAMERA SPECIFICATIONS Forward Fooing Compress (POW)							
Forward-Facing Cameras (ROW) Focal length	10 mm						
Chip size	8.71mm X 6.90mm						
Naming convention of each image	chainage.jpg						
Image resolution	1300 X 1030						
Image pixel size	depends on distance						
Relative position of the GPS unit to each	2.104 meters from front-center rutbar to						
camera	camera						
The ARAN has a lever arm setting which te	ells the POS system where the center of the						

The ARAN has a lever arm setting which tells the POS system where the center of the rutbar is with respect to the GPS antennas.

Pavement Video

Pavement video images are collected by the data collection vehicle to use in later analysis to determine extents and severities of different types of pavement distress. The pavement in the primary-direction road lane is filmed continuously by two analog cameras attached to booms extended from the rear of the ARAN on the left and right sides. Strobe lights fire synchronously with the opening of the camera shutters to eliminate shadows and motion blur. The images from the two cameras overlap, and are stitched together in real time to create a continuous strip image of the pavement in the primary direction lane. This strip has a maximum width of 3.0 meters (actual width depends on pavement camera calibration) and is sectioned for ease of file management every 0.010 miles (52.8 feet).

The cameras both have a resolution of 640 x 480, making the threshold of visible pavement cracks about 3 mm. Because the cameras are triggered by time and not distance traveled, this subsystem requires a minimum operating speed of 6 mph, otherwise images are taken on top of one another and result in checkered or black pavement video.

FHWA ARAN CAMERA SPECIFICATIONS Pavement Cameras						
Image Pixel size 3.135 mm /side						
Image Resolution	640 X 480					
Area that images cover	1.5 m X 1.2 m					
Full color or grayscale	grayscale					
Vehicle speed limitations	80km/h					
Aperture setting	Auto-iris					
Exposure setting	1/50000					

FHWA ARAN GPS & Inertial System

GPS is collected by a NovAtel MiLLenium, 12 channel, dual frequency L1/L2, DGPS ready receiver with a MiLLennium 502 GPS antenna. An OmniStar 3000 LR provides real-time differential correction. An Applanix POS/LV is the inertial system that fills in when GPS is unavailable. The antenna is mounted in the center of the roof, slightly toward the rear of the vehicle, but a lever arm is applied to place the operational location of GPS recording at the center of the rutbar on the front bumper of the vehicle. Expected accuracy under ideal conditions is sub meter.

GPS Collected on Manually Rated Routes

Parking areas and roads that are not fully drivable with the ARAN data collection vehicle are collected manually by field technicians. GPS is collected for these routes using GPS field data collection utilizes Trimble ProXRS or ProXH Receivers matched with Trimble TSC1 or Ranger handheld Data Loggers, connected to Trimble Hurricane Antennas giving sub meter accuracy in ideal conditions. This collection equipment has varied as technology has improved over the years of RIP data collection. Some GPS files collected as early as 1998 have been verified for accuracy and perpetuated through the current cycle of data collection.

GPS SHAPEFILES

Type of Route and Collection Shape Filename		
Roads driven by ARAN	Line	park_road_04.dbf/.shp/.shx
Parking Areas	Polygon	park_pkg_04.dbf/.shp/.shx
Roads Manually Rated as Lines	Line	park_mrl_04.dbf/.shp/.shx
(not in every park)		
Roads Manually Rated as Polygons	Polygon	park_mrp_04.dbf/.shp/.shx
(not in every park)		

- Datum for all GPS shapefiles is LL_WGS84_DD (Latitude Longitude _World Geodetic Survey 1984_Decimal Degrees)
- In filename, "park" is NPS four-letter alphabetic code.
- The source for route data required for data processing and report production is the PARK RouteInfo.mdb.

Condition Photos Taken of Manually Rated Roads

One or more digital photos are taken by Canon Power Shot G2 4.0 Mega Pixel digital camera for each manually rated route in a National Park. They are stored in .jpg format named with the four-letter NPS park alphabetic code, route number, and the photo number assigned by the camera. For example, YOSE_0900_4434.jpg is the filename of the photo named 4434 by the camera that was taken of Yosemite National Park route 0900.

Scenic Photos

Scenic photos are taken by Canon Power Shot G2 4.0 Mega Pixel digital camera throughout each park and are named with the four-letter NPS park alphabetic code and the count of the photo taken in that park. For example, GRCA003.jpg is the filename of the third scenic photo taken in Grand Canyon National Park. The number of scenic photos provided will vary between parks.

APPENDIX D: METADATA

FHWA – NPS Road Inventory Program Cycle 4 Metadata

The purpose of these sheets is to provide users of the Road Inventory Program's data with data accuracies and tolerances to help users define ways in which the RIP data can and cannot be used. For further information on specifics of data collection equipment, data collection procedures, equipment calibrations, or quality control/quality assurance procedures, please contact Jim Kennedy, Project Manager, Data Quality Assurance, at 720-963-3560 or jim.kennedy@fhwa.dot.gov.

All Road Inventory Program data undergoes quality control and quality assurance testing. This document represents the known data accuracies and tolerances for the data collection equipment, data collection procedures, and data processing procedures currently in use. Many additional tests conducted on the park databases during the quality assurance phase to ensure data integrity are not listed as a part of this document. Before it is delivered, a park database undergoes a large set of table design consistency, field data format consistency, data completeness, uniqueness of key fields, data reasonableness, acceptable data range, within-field data consistency, between-field data consistency, and between-table data consistency tests. Additional data sampling checks are conducted to ensure proper data upload from raw files into the park database and to quality check the pavement crack analysis. Further information is detailed in the FHWA – NPS RIP Quality Assurance Manual, available upon request.

This description of metadata includes only the known accuracies with which a data field matches its expected value. The tables that follow this page show each database field's:

- Field field name
- Format data type and number of characters of field
- Expected Value meaning of value assigned to field
- Source when in process field value obtained
- Validation how field value obtained
- Expected Accuracy accuracy with which contents of field match Expected Value

Verifying and continually improving the accuracy of Road Inventory Program data is an ongoing goal of the Federal Highway Administration and the National Park Service. Field testing and post-collection analysis of ARAN (Automatic Road ANalyzer) -collected data will continue in Cycle 4. Data quality is expected to improve as the FHWA – NPS Road Inventory Program continues to operate, due to the fact that future data collection cycles will consist in large part of data updates. Also, technological improvements are expected to render the data increasingly consistent with actual roadway conditions as data collection cycles progress.

Specific Caveats

- MUTCD based on contents & colors of sign, not on size
- Database records that show a Portland Cement Concrete (CO) surface type sometimes include distress
 index values that seem to show a perfect roadway. Condition assessments on concrete pavements are not
 conducted for Alligator Cracking, Transverse or Longitudinal Cracking, Patching, or Rutting. Perfect
 values for concrete road sections for these indexes are default values and do not represent a condition
 assessment of the concrete surfaces.
- On the USB drive, in the Database folder, parks are provided with intersection lists and exceptions lists. These documents should be treated as raw files and are not accurate. Refer to the final database for accurately post-processed intersection data.
- Most roadway data is collected in the primary direction lane of a roadway. To save data storage space and to reduce data analysis efforts, the assumption was made that the paved surface condition of a route's primary lane adequately represents the surface condition of the full roadway. Therefore, in the database, opposite-direction records in the PMS_Tenth table do not include assessed values for roadway surface distresses. Values such as 0, N/A, -1, or a repeat of the primary-direction assessed value indicate that no assessment was performed. The PMS_20 and PMS_Mile tables simply exclude all opposite routes.

- Roadway Data is collected in intervals of 0.010 miles (52.8feet) constituting a "station".
- Most roadway features are collected relative to the primary direction lane of a roadway, using the primary
 direction video and mileage. Signs and Mile Markers are the only features collected using the oppositedirection video with mileage location referenced to the primary direction lane of the roadway.
- Route_GPS table contains GPS positional information collected by the ARAN and post processed with Applanix POSPac Land 5.0 post-processing software. No manual adjustments have occurred on this table.
- Modifications to the Park ROAD 04.dbf/.shp/.shx files may have been necessary for report esthetics.
- Modifications to the Park_PKG_04. dbf/.shp/.shx files may have been necessary for report esthetics.
- Cycle 4 utilizes the Microsoft Office 2003 suite of products and Crystal Reports XI for document and data file generation and reporting.
- All PDF files are in Adobe Acrobat 7.0 Professional format.
- All ArcGIS files are created using ESRI Version 9.x software.
- Thumbnail images are created at 1/10 original image size for Right-of-Way and Pavement Images.
- FHWA is investigating the rutting methodology and calculated values it currently reports. Equipment limitations and analysis methods may be over reporting, low severity rutting.

Key to Notes in Tables

- (1): Note that only one value fits in field, so even if this value varies throughout the route, only predominant value is recorded here.
- (2): Shoulder width is measured at route start and every half-mile along the route in the primary direction. Width is the entire width of the drivable shoulder, regardless of the presence or absence of pavement, from the fog line to the shoulder hinge point, or if no fog line exists, from the edge of pavement to the hinge point. Identification of shoulder hinge point can be problematic using video analysis. Some paved ditches may be mistakenly recorded as shoulders where the shoulder hinge point and change in slope are not easily distinguished from the video.
- (3): Mileage is measured by the ARAN (Automatic Road ANalyzer) data collection vehicle out to the 0.001 decimal place. The DMI (distance measuring instrument) is very accurate, with extremely slight variations in measurement due to air temperature, tire inflation, curves, hills, and equipment calibration.
- (4): Features are measured differently depending on whether they are visible in the forward-facing video of the roadway, but every feature milepost measurement depends on the baseline measurement of the data collection vehicle's mileage. The ARAN (Automatic Road ANalyzer) data collection vehicle's mileage is measured by the DMI (distance measuring instrument) out to the 0.001 decimal place. The DMI is very accurate, with extremely slight variations in measurement due to air temperature, tire inflation, curves, hills, and equipment calibration. If a feature will not be visible in the forward-facing video, its milepost is determined by the data collectors' key press tagging the milepost when the ARAN passes the feature. Key presses are entered into the ARAN software when the vehicle travels typically between 15 and 45 miles/hour, so a delay of a single second as the vehicle passes a feature would result in an inaccuracy of 0.004 miles (22 feet) to 0.012 miles (66 feet). If a feature is visible in the video, its milepost is determined during post-processing using a video measurement software called Surveyor.
- (5): Condition assessments on concrete (PCC) pavements are not conducted for Alligator Cracking, Transverse or Longitudinal Cracking, Patching, or Rutting. Perfect values for concrete road sections for these indexes are default values and do not represent a condition assessment of the concrete surfaces.
- (6): Roadway cracking presence, type, severity, and extent are determined by filming the roadway in the primary lane continuously with two overlapping analog cameras of 640 x 480 resolutions. The images from both cameras are stitched together in real time to create a continuous strip image of the roadway pavement in the primary lane. Cracks 3 mm or greater in width are visible in this video. A semi-automatic process running the WiseCrax software with additional input by human operators provides the cracking quantities recorded in these database fields. Quality checks have determined that a consistent 80% or better of the visible cracks are recorded.

Access Database Metadata

MASTER Table Metadata:

						EXPECTED
	FIELD	FORMAT	EXPECTED VALUE	SOURCE	VALIDATION	ACCURACY
						100% Referenced to
1	RIP_CYCLE	XX	4, for data collection cycle 4	Route ID Meeting	FHWA Determination	other tables
	GT 4 TT	****				100%, Referenced to
2	STATE	XX	State where route is located	Route ID Meeting	Park Input / FHWA Determination	other tables (1)
	DADIZ ALDIJA	WWW	Ded of the colo	Desta ID Markins	NIDC D. C	100%, Referenced to
3	PARK_ALPHA	XXXX	Park alpha code	Route ID Meeting	NPS References	other tables 100%, Referenced to
4	PARK_NO	XXXX	Park numeric code	Route ID Meeting	NPS References	other tables
4	FARK_NO	ΛΛΛΛ	Fark numeric code	Route ID Weeting	NFS References	100%, Referenced to
5	RTE_NO	9999XXX	Route number	Route ID Meeting	Park Input / FHWA Classification	other tables
	KIL_IVO))))/AAA	Route number	Route 1D Weeting	Tark input / TTWA Classification	100%, Referenced to
						other tables. 100
6	RTE_NAME	(Text)	Route name	Route ID Meeting	Park Input	characters fit in field
		(- 1)				100%, Referenced to
7	FUNCT_CLASS	X	Route functional classification	Route ID Meeting	Park Input / FHWA Classification	other tables
			Survey lane: PRI (primary) or			
8	DIRECTION	XXX	OPP (opposite)	Route ID Meeting	Park Input / FHWA Determination	100%,
						Estimated before data
9	BEG_MP_EST	999.999 (miles)	Estimated starting MP	Route ID Meeting	Park Input / FHWA Determination	collected
						Estimated before data
10	END_MP_EST	999.999 (miles)	Estimated ending MP	Route ID Meeting	Park Input / FHWA Determination	collected
11	RTE_LENGTH	999.999 (miles)	Collected route length	ARAN Data Collection	Automatic Output	100%
						100% Referenced to
12	FROM_DESC	(Text)	Beginning terminus of route	Route ID Meeting	Park Input / FHWA Determination	other tables
1.0	TO DEGG	(T)		B I B W	D 1 I . (FINIA D	100% Referenced to
13	TO_DESC	(Text)	Ending terminus of route	Route ID Meeting	Park Input / FHWA Determination	other tables
14	NO_LANES	X	Number of lanes in route	ARAN Data Collection	Survey Crew Input	Untested. (1)
1.5	CLIDE TYPE	3737		ADAND (CIL)		100%, Referenced to
15	SURF_TYPE	XX	Surface type of route	ARAN Data Collection	Survey Crew Input	other tables (1)
			Compass direction of route's			
16	COMP DIR	XX	primary lane (nearest cardinal direction)	Route ID Meeting	Park Input / FHWA Determination	Untested
17	COMP_DIR COMMENTS	(Text)	Special information, if any	Contractor Post-processing	Contractor Input	Untested
18	FILENAME	` ′	Filename of raw data files	ARAN Data Collection		100%
18	FILENAME	(Text)	rhename of raw data mes		Automatic Output Survey Crew Input/Automatic	100%
19	SECTION	(Text)	Route section ID	Route ID Meeting/ARAN Data Collection	Output Output	100%
19	SECTION	(Text)	Route section ID	Data Collection	Output	10070

20	FKEY	9999999	Unique record ID	Contractor Post-processing	Database Processing	100%
21	DATE	MM/DD/YY	Data collection date	ARAN Data Collection	Automatic Output	100%
22	BEG_MP	999.999 (miles)	Beginning MP collected	ARAN Data Collection	Automatic Output	100% (3)
23	END_MP	999.999 (miles)	Ending MP collected	ARAN Data Collection	Automatic Output	100% (3)

PMS_FEATURE Table Metadata:

				g 0 + 1 + 0 + 0 + 0 + 0 + 0 + 0 + 0 + 0 +		EXPECTED
	FIELD	FORMAT	EXPECTED VALUE	SOURCE	VALIDATION	ACCURACY
1	DID CYCLE	3737	4.6.1.11.11.11.11.11	D (IDM)	EINMA D	100% Referenced to
1	RIP_CYCLE	XX	4, for data collection cycle 4	Route ID Meeting	FHWA Determination	other tables
	CTLA TEC	WW	State of home words in least of	Daniel ID Markins	Park Input / FHWA	H-4-4-1(1)
2	STATE	XX	State where route is located	Route ID Meeting	Determination	Untested (1) 100% Referenced to
3	DADK ALDHA	XXXX	Dorle alpha anda	Route ID Meeting	NPS References	other tables
3	PARK_ALPHA	ΛΛΛΛ	Park alpha code	Route ID Meeting	NPS References	100% Referenced to
4	PARK_NO	XXXX	Park numeric code	Route ID Meeting	NPS References	other tables
4	FARK_NO	ΛΛΛΛ	Fark numeric code	Route ID Meeting	Park Input / FHWA	100% Referenced to
5	RTE_NO	9999XXX	Route number	Route ID Meeting	Classification	other tables
5	KIE_NO	JJJJAAA	Facility Management	Route ID Meeting	Classification	other tables
			Software System Equipment			
6	FMSS_EQUIP	XXXXXXX	number	NPS FMSS application	NPS References	Untested
	TWISS_EQUI		number	THE THISE application	Park Input / FHWA	100% Referenced to
7	FUNCT_CLASS	X	Route functional class	Route ID Meeting	Classification	other tables
			Survey lane: PRI (primary)		Park Input / FHWA	
8	DIRECTION	XXX	or OPP (opposite)	Route ID Meeting	Determination	100%
				ARAN Data		
				Collection/Contractor Post-		
9	MP	999.999 (miles)	Feature location along route	processing	Video Analysis	<=0.001 mile
			Feature Beginning location			
10	BEG_MP	999.999 (miles)	along route	Contractor Post-processing	Video Analysis	<=0.001 mile
			Feature Ending location			
11	END_MP	999.999 (miles)	along route	Contractor Post-processing	Video Analysis	<=0.001 mile
12	FEATURE_LENGTH	999.99 (Feet)	Linear Feature Length	Contractor Post-processing	Database Processing	100%
13	EVENT	XXXX	Event category of feature	Contractor Post-processing	Video Analysis	Untested
			Event sub-category of			
14	EVENT_CODE	XXXX	feature	Contractor Post-processing	Video Analysis	Untested
			Feature designation:			
15	FEATURE_TYPE	(Text)	LINEAR or POINT	Contractor Post-processing	Video Analysis	Untested
1	ELIENT DEGG	(T)	Description of		X7' 1	T
16	EVENT_DESC	(Text)	feature/contents of sign	Contractor Post-processing	Video Analysis	Untested
17	MUTCD	(Text)	MUTCD Code of Sign	Contractor Post-processing	Database Processing	95%
1.0	GOVIDALIAON	(OT / A 33	Sign condition. N/A. Not to		X7'1 4 1 '	Values inaccurate,
18	CONDITION	"N/A"	be populated	Contractor Post-processing	Video Analysis	defaulted to "N/A"
19	COMMENT	(T4)	Sign label, intersecting	Contractor Doct	Dotoboso Ducassina	Untested
19	COMMENT	(Text)	route, etc. Offset from Road Edge.	Contractor Post-processing	Database Processing	Values inaccurate,
20	OFFSET	"N/A"	N/A. Not to be populated	Contractor Post-processing	Database Processing	defaulted to "N/A"
20	OFFSEI	1N/A	IN/A. Not to be populated	Contractor Post-processing	Database Processing	uerauneu to IN/A

						EXPECTED
	FIELD	FORMAT	EXPECTED VALUE	SOURCE	VALIDATION	ACCURACY
21	GIDE.		Side of route relative to lane		X7' 1 A 1 '	050/
21	SIDE	(Text)	driven FHWA bridge structure	Contractor Post-processing	Video Analysis	95%
22	STR_NUMBER	(Text)	number	FHWA Post-processing	Database Processing	Untested
23	BARR_MAT	(Text)	Barrier Material Type	Contractor Post-processing	Video Analysis	Untested
24	BARR_TYPE	(Text)		Contractor Post-processing	Video Analysis Video Analysis	Untested
25	BARR_POST_MAT	(Text)	Barrier Type Barrier Post Materials	Contractor Post-processing Contractor Post-processing	Video Analysis Video Analysis	Untested
26		` '	-	i	-	
—	BARR_BEG_TERM	(Text)	Barrier Approach Treatment	Contractor Post-processing	Video Analysis	Untested
27	BARR_END_TERM	(Text)	Barrier End Treatment	Contractor Post-processing	Video Analysis	Untested
28	CURB_MAT	(Text)	Curb Material Type	Contractor Post-processing	Video Analysis	Untested
29	PAVED_DITCH_MAT	(Text)	Paved Ditch Material Type	Contractor Post-processing	Video Analysis	Untested (2)
30	GATE_MAT	(Text)	Gate Material Type	Contractor Post-processing	Video Analysis	Untested
31	GATE_STYLE	(Text)	Gate Style	Contractor Post-processing	Video Analysis	Untested
22		000 00000	GPS Latitude Co-ordinate			0.00.0
32	BEG_GPS_LAT	999.999999	(decimal degrees)	Contractor Post-processing	Video Analysis	<= 3.00 feet
33	BEG_GPS_LON	-999.999999	GPS Longitude Co-ordinate	Contractor Post-processing	Video Analysis	<= 3.00 feet
34	BEG_GPS_ELEV	9999999	(-decimal degrees) GPS Elevation Feet	Contractor Post-processing Contractor Post-processing	Video Analysis Video Analysis	Vntested
			<u> </u>		-	+
35	BEG_GPS_MODE	(Text)	GPS Satellite Mode GPS Latitude Co-ordinate	Contractor Post-processing	Video Analysis	Untested
36	END_GPS_LAT	999.999999	(decimal degrees)	Contractor Post-processing	Video Analysis	<= 3.00 feet
30	LIVD_GIS_LAT	777.777777	GPS Longitude Co-ordinate	Contractor 1 ost-processing	Video Anarysis	<= 5.00 feet
37	END_GPS_LON	-999.999999	(-decimal degrees)	Contractor Post-processing	Video Analysis	<= 3.00 feet
38	END GPS ELEV	99999.9	GPS Elevation Feet	Contractor Post-processing	Video Analysis	Untested
39	END_GPS_MODE	(Text)	GPS Satellite Mode	Contractor Post-processing	Video Analysis	Untested
40	DATUM	(Text)	LL WGS84 DD	Contractor Post-processing	Database Processing	100%
	-	(/	Removable USB video hard	8	6	
41	VIDEO	< <i>Park</i> >C04VID<#>	drive number	Contractor Post-processing	Database Processing	Untested
			Filename of .jpg image			
42	IMAGE	(Text)	showing feature	Contractor Post-processing	Automatic Output	Untested
43	DATE	MM/DD/YY	Data collection date	ARAN Data Collection	Automatic Output	100%
44	FILENAME	(Text)	Filename of raw data files	ARAN Data Collection	Automatic Output	100%
				Route ID Meeting/ARAN	Survey Crew	
45	SECTION	(Text)	Route section ID	Data Collection	Input/Automatic Output	100%
46	FKEY	(Numeric)	Unique record ID	Contractor Post-processing	Database Processing	100%
1	And Ebon	000000 / 1111 11 11	Raw MP of first video frame		D. I. D.	
47	VISI_FROM	999999 (millimiles)	showing feature	Contractor Post-processing	Database Processing	Untested
48	VISI_TO	999999 (millimiles)	Raw MP of last video frame	Contractor Dest masses:	Database Processing	Untostad
48	V131_1U	(IIIIIIIIIes)	showing feature	Contractor Post-processing	Database Processing	Untested

						EXPECTED
	FIELD	FORMAT	EXPECTED VALUE	SOURCE	VALIDATION	ACCURACY
			Unique record ID used by			
49	IDKEY	(Text)	VisiData	Contractor Post-processing	Database Processing	Untested
			Range of mileage to play in			
50	MP_REF	(Text)	VisiData	Contractor Post-processing	Database Processing	Untested

List of Roadway Features								
#	EVENT	EVENT_CODE	FEATURE_TYPE	EVENT_DESC	STRUCTURE #	COLLECTED BY		
1	BRIDGE	BRDG	LINEAR	BRIDGE	ALWAYS	ARAN		
2	CATTLE GUARD	CGD	POINT	CATTLE GUARD	-	VIDEO RATING		
3	CONSTRUCTION	CNST	LINEAR	CONSTRUCTION WORK ZONE	-	ARAN		
4	CULVERT	CUL	POINT	CULVERT	SOMETIMES	ARAN		
5	CURB	CRBL	LINEAR	CURB ON LEFT	-	VIDEO RATING		
	""	CRBR	LINEAR	CURB ON RIGHT	-	VIDEO RATING		
6	CURB-AND- GUTTER	CAGL	LINEAR	CURB-AND-GUTTER ON LEFT	-	VIDEO RATING		
	""	CAGR	LINEAR	CURB-AND-GUTTER ON RIGHT	-	VIDEO RATING		
7	DROP INLET	DINL	POINT	DROP INLET ON LEFT	-	ARAN		
	""	DINR	POINT	DROP INLET ON RIGHT	-	ARAN		
8	GATE	GATE	POINT	GATE	-	VIDEO RATING		
9	FIRE HYDRANT	FHDL	POINT	FIRE HYDRANT ON LEFT	-	VIDEO RATING		
	""	FHDR	POINT	FIRE HYDRANT ON RIGHT	-	VIDEO RATING		
10	GUARD/GUIDE WALL	GGWL	LINEAR	GUARD/GUIDE WALL ON LEFT	-	VIDEO RATING		
	""	GGWR	LINEAR	GUARD/GUIDE WALL ON RIGHT	-	VIDEO RATING		
11	GUARD/GUIDE RAIL	GGRL	LINEAR	GUARD/GUIDE RAIL ON LEFT	-	VIDEO RATING		
	""	GGRR	LINEAR	GUARD/GUIDE RAIL ON RIGHT	-	VIDEO RATING		
12	INTERSECTION	INTL	POINT	INTERSECTION ON LEFT	-	ARAN		
	""	INTR	POINT	INTERSECTION ON RIGHT	-	ARAN		
	""	INTN	POINT	INTERSECTION SIDE N/A	-	ARAN		

	LANE					
13	DEVIATION	LADV	LINEAR	LANE DEVIATION	-	ARAN
14	LOW WATER CROSSING	LWCR	LINEAR	LOW WATER CROSSING	SOMETIMES	VIDEO RATING
15	MILE MARKER	MML	POINT	MILE MARKER ON LEFT	-	VIDEO RATING
	""	MMR	POINT	MILE MARKER ON RIGHT	-	VIDEO RATING
16	OVERPASS	OPV	POINT	OVERPASS VEHICULAR	SOMETIMES	ARAN
	""	OPP	POINT	OVERPASS PEDESTRIAN	SOMETIMES	ARAN
	""	OPRX	POINT	OVERPASS RAILROAD CROSSING	SOMETIMES	ARAN
17	PARK BOUNDARY	PRK	POINT	PARK BOUNDARY	-	ARAN
18	PAVED DITCH	PVDL	LINEAR	PAVED DITCH ON LEFT	-	VIDEO RATING
	""	PVDR	LINEAR	PAVED DITCH ON RIGHT	-	VIDEO RATING
19	PULLOUT	PLOL	LINEAR	PULLOUT ON LEFT	-	VIDEO RATING
	""	PLOR	LINEAR	PULLOUT ON RIGHT	-	VIDEO RATING
20	RAILROAD CROSSING	RRX	POINT	RAILROAD CROSSING	-	VIDEO RATING
21	RETAINING WALL	RTWL	LINEAR	RETAINING WALL ON LEFT	-	VIDEO RATING
	""	RTWR	LINEAR	RETAINING WALL ON RIGHT	-	VIDEO RATING
22	ROUTE BEGIN	RBEG	POINT	ROUTE BEGIN	-	ARAN
23	ROUTE END	REND	POINT	ROUTE END	-	ARAN
24	SIGN	REGU, WARN, GUID, UNKN	POINT	DOCUMENT CONTENTS OF SIGN. (WHAT THE SIGN SAYS) FOR GRAPHICS ONLY SIGNS POPULATED WITH ("GRAPHIC SIGN, NO TEXT") FOR UNREADABLE TEXT POPULATED WITH ("UNABLE TO READ FROM VIDEO")	-	VIDEO RATING
24	STATE	GUID, UNKN	FOINT	TROW VIDEO)	-	VIDEO KATINO
25	BOUNDARY	STB	POINT	STATE BOUNDARY	-	ARAN
26	TRAFFIC LIGHT	TRF	POINT	TRAFFIC LIGHT	-	VIDEO RATING
27	TUNNEL	TUN	LINEAR	TUNNEL	ALWAYS	ARAN

PMS_20, PMS_MILE, & PMS_TENTH Tables Metadata:

	FIELD	FORMAT	EXPECTED VALUE	SOURCE	VALIDATION	EXPECTED ACCURACY
			4, for RIP data collection			100% Referenced to other
1	RIP_CYCLE	XX	Cycle 4	Route ID Meeting	FHWA Determination	tables
					Park Input/FHWA	
2	STATE	XX	State where route is located	Route ID Meeting	Determination	Untested. (1)
						100% Referenced to other
3	PARK_ALPHA	XXXX	Park alpha code	Route ID Meeting	NPS References	tables
						100% Referenced to other
4	PARK_NO	XXXX	Park numeric code	Route ID Meeting	NPS References	tables
					Park Input/FHWA	100% Referenced to other
5	RTE_NO	9999XXX	Route number	Route ID Meeting	Classification	tables
					Park Input/FHWA	100% Referenced to other
6	FUNCT_CLASS	X	Route functional class	Route ID Meeting	Classification	tables
			Survey lane: PRI (primary)		Park Input/FHWA	
7	DIRECTION	XXX	or OPP (opposite)	Route ID Meeting	Determination	100%
			MP at start of road interval			
	DEC 10	000 000 (11)	described by database			1000/ (2)
8	BEG_MP	999.999 (miles)	record	Contractor Post-processing	Database Processing	100% (3)
			MP at end of road interval			
9	END MP	999.999 (miles)	described by database record	Contractor Post-processing	Database Processing	100% (3)
9	END_MF	999.999 (IIIIles)	Length of road interval as	Collitación Fost-processing	Database Flocessing	100% (3)
10	INT_LENGTH	999.9 (ft)	aggregated for data table	Contractor Post-processing	Database Processing	100%
11	RTE LENGTH	999.999 (miles)	Collected route length	ARAN Data Collection	Automatic Output	100% (3)
12	NO LANES	99	Number of lanes in route	ARAN Data Collection	Survey Crew Input	Untested. (1)
13	_	99	Data collection lane	 	Database Processing	Untested. (1)
13	LANE_NO	99	WiseCrax (crack detection	Contractor Post-processing	Database Processing	Untested
14	D_LANE_WIDTH	99.999 (ft)	software) analysis width	Contractor Post-processing	Automatic Output	Untested
15	LANE_WIDTH	99.9 (ft)	Width of lane	Contractor Post-processing	Video Analysis	95%, <=1.0 foot
16	PAVE_WIDTH	99.9 (ft)		Contractor Post-processing Contractor Post-processing	Video Analysis Video Analysis	95%, <=1.0 foot
-	_	` ′	Full pavement width	1 0	ž	
17	SHLD_WIDTH_L	99.9 (ft)	Left shoulder width	Contractor Post-processing	Video Analysis	95%, <=1.0 foot (2)
18	SHLD_WIDTH_R	99.9 (ft)	Right shoulder width	Contractor Post-processing	Video Analysis	95%, <=1.0 foot (2)
1.0	CITED COND I	NT/A	N/A. Intended to be Left	ADAND (CIL C		Values inaccurate, defaulted
19	SHLD_COND_L	N/A	shoulder condition	ARAN Data Collection	Survey Crew Input	to "N/A"
20	CHI D COND D	NT/A	N/A. Intended to be Right	AD AN Data Calledian	Comment Comment	Values inaccurate, defaulted
20	SHLD_COND_R	N/A	shoulder condition N/A. Intended to be Left	ARAN Data Collection	Survey Crew Input	to "N/A"
21	DDAIN COND I	NT/A		APAN Data Callaction	Survey Cray Innut	Values inaccurate, defaulted to "N/A"
21	DRAIN_COND_L	N/A	drainage condition N/A. Intended to be Right	ARAN Data Collection	Survey Crew Input	Values inaccurate, defaulted
22	DRAIN_COND_R	N/A	drainage condition	ARAN Data Collection	Survey Crew Input	to "N/A"
22	DRAIN_COND_R	1 V / <i>F</i> 1	dramage condition	ANAN Data Collection	Survey Crew Input	io IN/A

	FIELD	FORMAT	EXPECTED VALUE	SOURCE	VALIDATION	EXPECTED ACCURACY
23	SURF_TYPE	XX	Surface type of route	ARAN Data Collection	Survey Crew Input	Untested. (1)
24	PCR	999	Pavement Condition Rating	Contractor Post-processing	Database Processing	100% for calculation (6)
			Roughness Condition Index;			
25	RCI	999	-1 if invalid IRI	Contractor Post-processing	Database Processing	100% for calculation
26	SCR	999	Surface Condition Rating	Contractor Post-processing	Database Processing	100% for calculation (5) (6)
27	IRI_AVG	999.9 (inches/mile)	Average IRI	Contractor Post-processing	Database Processing	Untested
28	IRI_SD	999.9 (inches/mile)	IRI standard deviation	Contractor Post-processing	Database Processing	Untested
29	IRI_L	999.9 (inches/mile)	Left wheel path IRI	ARAN Data Collection	Automatic Output	Untested
30	IRI_R	999.9 (inches/mile)	Right wheel path IRI	ARAN Data Collection	Automatic Output	Untested
31	IRI_FLAG	0 or -1	-1 if invalid IRI data	Contractor Post-processing	Database Processing	Untested
32	RUT_INDEX	999	Rut index	Contractor Post-processing	Database Processing	100% for calculation (5)
			Average rut depth of both			
33	RUT_AVG	99.99 (inches)	wheelpaths	Contractor Post-processing	Database Processing	Untested (5)
			Maximum rut depth of both			
34	RUT_MAX	99.99 (inches)	wheelpaths	Contractor Post-processing	Database Processing	Untested (5)
35	RUT_SD	9.9	Rut depth standard deviation	Contractor Post-processing	Database Processing	Untested (5)
			Percent of low severity ruts			
36	RUT_LOW	999 (%)	(on a 0-200% scale) in both wheelpaths	Contractor Post-processing	Database Processing	Untested (5)
30	KU1_LOW	999 (%)	Percent of medium severity	Contractor Post-processing	Database Processing	Official (3)
			ruts (on a 0-200% scale) in			
37	RUT MED	999 (%)	both wheelpaths	Contractor Post-processing	Database Processing	Untested (5)
		222 (14)	Percent of high severity ruts			(2)
			(on a 0-200% scale) in both			
38	RUT_HI	999 (%)	wheelpaths	Contractor Post-processing	Database Processing	Untested (5)
			Cross fall at start of road			
39	XFALL	999.9 (% slope)	interval	ARAN Data Collection	Automatic Output	Untested
40	GRADE	000 0 (0/ -1)	Grade at start of road	ARAN Data Collection	A damentic O day	TI-4-4-4
40		999.9 (% slope)	interval		Automatic Output	Untested
41	AC_INDEX	999	Alligator cracking index Percent of WiseCrax	Contractor Post-processing	Database Processing	100% for calculation (5) (6)
			measured lane area with			
			low-severity alligator			As a Computed 95%
42	AC LOW	999.9999 (%)	cracking	Contractor Post-processing	Pavement Video Analysis	Confidence Level (5) (6)
	_	. ,	Percent of WiseCrax			
			measured lane area with			
			medium-severity alligator			As a Computed 95%
43	AC_MED	999.9999 (%)	cracking	Contractor Post-processing	Pavement Video Analysis	Confidence Level (5) (6)
			Percent of WiseCrax			1050
1 4 4	AC III	000 0000 (0/)	measured lane area with	Company of the Dord Company of the C	Design and Wide A and a de	As a Computed 95%
44	AC_HI	999.9999 (%)	high-severity alligator	Contractor Post-processing	Pavement Video Analysis	Confidence Level (5) (6)

	FIELD	FORMAT	EXPECTED VALUE	SOURCE	VALIDATION	EXPECTED ACCURACY
			cracking			
45	LC_INDEX	999	Longitudinal cracking index	Contractor Post-processing	Database Processing	100% for calculation (5) (6)
46	LC_LOW	999.99 (%)	Low-severity longitudinal cracking in lane as a percentage of road interval length	Contractor Post-processing	Pavement Video Analysis	As a Computed 95% Confidence Level (5) (6)
47	LC_MED	999.99 (%)	Medium-severity longitudinal cracking in lane as a percentage of road interval length High-severity longitudinal	Contractor Post-processing	Pavement Video Analysis	As a Computed 95% Confidence Level (5) (6)
48 49	LC_HI TC_INDEX	999.99 (%) 999	cracking in lane as a percentage of road interval length Transverse cracking index	Contractor Post-processing Contractor Post-processing	Pavement Video Analysis Database Processing	As a Computed 95% Confidence Level (5) (6) 100% for calculation (5) (6)
50	TC_LOW	999.99 (cracks)	Count of low-severity transverse cracks, where one crack unit equals the WiseCrax measured lane width	Contractor Post-processing	Pavement Video Analysis	As a Computed 95% Confidence Level (5) (6)
51	TC_MED	999.99 (cracks)	Count of medium-severity transverse cracks, where one crack unit equals the WiseCrax measured lane width	Contractor Post-processing	Pavement Video Analysis	As a Computed 95% Confidence Level (5) (6)
52	TC_HI	999.99 (cracks)	Count of high-severity transverse cracks, where one crack unit equals the WiseCrax measured lane width	Contractor Post-processing	Pavement Video Analysis	As a Computed 95% Confidence Level (5) (6)
53	PATCH_INDEX	999	Patching index	Contractor Post-processing	Database Processing	100% for calculation (5) (6)
54	PATCHING	999.9999 (%)	Percent of WiseCrax measured lane area affected by patching	Contractor Post-processing	Pavement Video Analysis	As a Computed 95% Confidence Level (5) (6)
55	GPS_LAT	999.999999	Latitude coordinate	ARAN Data Collection	Automatic Output	<= 3.00 feet
56	GPS_LON	-999.999999	Longitude coordinate	ARAN Data Collection	Automatic Output	<= 3.00 feet
57	GPS_ELEV	99999.9	Elevation	ARAN Data Collection	Automatic Output	Untested
58	GPS_MODE	XXX	GPS Satellite Mode during collection	ARAN Data Collection	Automatic Output	Untested
59	DATUM	(Text)	LL_WGS84_DD	ARAN Data Collection	Database Processing	100%
60	VIDEO	< <i>Park</i> >C04VID<#>	Removable USB video hard	Contractor Post-processing	Database Processing	Untested

	FIELD	FORMAT	EXPECTED VALUE	SOURCE	VALIDATION	EXPECTED ACCURACY
			drive number			
			Filename of .jpg image			
61	IMAGE	(Text)	showing road interval	Contractor Post-processing	Automatic Output	Untested
			Average ARAN speed			
62	SPEED	999 (miles/hour)	during data collection	ARAN Data Collection	Automatic Output	Untested
			Flag indicating presence of			
63	BRIDGE_FLAG	0 or 1	bridge in interval	ARAN Data Collection	Survey Crew Input	Untested
			Flag indicating construction			
64	CONSTR_FLAG	0 or 1	in interval	ARAN Data Collection	Survey Crew Input	Untested
			Flag indicating lane			
65	LANEDEV_FLAG	0 or 1	deviation in interval	ARAN Data Collection	Survey Crew Input	Untested
66	DATE	MM/DD/YY	Data collection date	ARAN Data Collection	Automatic Output	100%
			Flag indicating absence of			
67	NODISTRESS	0 OR 1	pavement distress	Contractor Post-processing	Database Processing	100%
68	FILENAME	(Text)	Filename of raw data files	ARAN Data Collection	Automatic Output	100%
				Route ID Meeting/ARAN Data	Survey Crew Input/Automatic	
69	SECTION	(Text)	Route section ID	Collection	Output	100%
70	FKEY	(Numeric)	Unique record ID	Contractor Post-processing	Database Processing	100%
			Raw MP of first video frame		-	
71	CONTRACTOR1	(Numeric)	in section	Contractor Post-processing	Database Processing	Untested
			Raw MP of last video frame			
72	CONTRACTOR2	(Numeric)	in section	Contractor Post-processing	Database Processing	Untested
			Unique record ID used by			
73	CONTRACTOR3	(Text)	VisiData	Contractor Post-processing	Database Processing	Untested
			Range of mileage to play in			
74	CONTRACTOR4	(Text)	VisiData	Contractor Post-processing	Database Processing	Untested

ROUTE_GPS table metadata:

	FIELD	FORMAT	EXPECTED VALUE	SOURCE	VALIDATION	EXPECTED ACCURACY
						100% referenced to other
1	RIP_CYCLE	XX	4, for RIP data collection Cycle 4	Route ID Meeting	FHWA Determination	tables
					Park Input/FHWA	
2	STATE	XX	State where route is located	Route ID Meeting	Determination	Untested
	DADIZ ALDILA	VVVV	Dowle alaba and	Danta ID Mastina	NIDC Defenses	100% Referenced to other
3	PARK_ALPHA	XXXX	Park alpha code	Route ID Meeting	NPS References	tables 100% Referenced to other
4	PARK_NO	XXXX	Park numeric code	Route ID Meeting	NPS References	tables
H	17HKK_110	71777	Tark numeric code	Route 15 Weeting	Park Input/FHWA	100% Referenced to other
5	RTE_NO	9999XXX	Route number	Route ID Meeting	Classification	tables
					Park Input/FHWA	100% Referenced to other
6	FUNCT_CLASS	X	Route functional classification	Route ID Meeting	Classification	tables
						100% Referenced to other
						tables . 100 characters fit in
7	RTE_NAME	(Text)	Route name	Route ID Meeting	Park Input	field
8	LANE_NUMBER	99	Data collection lane	Contractor Post-processing	Database Processing	Untested
	DIDECTION	373737	Survey lane: PRI (primary) or		Park Input/FHWA	TT 1
9	DIRECTION	XXX	OPP (opposite)	Route ID Meeting	Determination	Untested
10	MP	999.999	Mile Post (at 0.01 record)	ARAN Data Collection, Contractor Post-processing	Survey Crew Input/GPS Processing	Untested (3)
10	IVII	777.777	GPS Latitude Co-ordinate	ARAN Data Collection,	Trocessing	Ontested (3)
11	GPS LAT	999.999999	(decimal degrees)	Contractor Post-processing	Automatic Output	<= 3.00 feet
	00%_====		GPS Longitude Co-ordinate	ARAN Data Collection,		
12	GPS_LON	-999.999999	(-decimal degrees)	Contractor Post-processing	Automatic Output	<= 3.00 feet
				ARAN Data Collection,		
13	GPS_ELEV	99999.9	Elevation	Contractor Post-processing	Automatic Output	Untested
			GPS Satellite Mode	ARAN Data Collection,		
14	GPS_MODE	XXX	during collection	Contractor Post-processing	Automatic Output	Untested
			Cross Fall: % Slope at GPS	ADAMB CHI		
1.5	VEALI	000.0	Location (Caution, Data not	ARAN Data Collection,	A	I Interest of
15	XFALL	999.9	Validated) Grade: % Slope at GPS Location	Contractor Post-processing ARAN Data Collection,	Automatic Output	Untested
16	GRADE	999.9	(Caution, Data not Validated)	Contractor Post-processing	Automatic Output	Untested
17	HEADING	999.9	Heading Relative to True North	ARAN Data Collection	Automatic Output	Untested
18	DATUM		LL_WGS84_DD	ARAN Data Collection ARAN Data Collection	•	_
		(Text)			Database Processing	Untested
19	FILENAME	(Text)	Filename of raw data files	ARAN Data Collection	Automatic Output	Untested
20	FKEY	9999999	Unique record ID	Contractor Post-processing	Database Processing	Untested

21	DATE	MM/DD/YY	ARAN Data Collection Date	ARAN Data Collection	Automatic Output	Untested
22	COMMENT	(Text)	Source of Any Digitized Data	ARAN Data Collection	Database Processing	Untested
23	CONTRACTOR1	(Numeric)	Visi_from	Contractor Post-processing	Database Processing	Untested
24	CONTRACTOR2	(Numeric)	Visi_to	Contractor Post-processing	Database Processing	Untested
25	CONTRACTOR3	(Text)	Visi_dir (ipdated to chapter 1)	Contractor Post-processing	Database Processing	Untested
26	CONTRACTOR4	(Text)	Comments/exceptions	Contractor Post-processing	Database Processing	Untested

FHWA "Route ID Program" Database Database Name: ROUTEINFO.mdb Table Name: ROUTE_ID

	FIELD	FORMAT	EXPECTED VALUE	SOURCE	VALIDATION	EXPECTED ACCURACY
. 1			The Park's Alpha Code + "-" +			100%, Reference source for all
1	ROUTE_IDENT	XXXX-9999XXX	RTE_NO (below).	Route ID Meeting	Automatic Output	tables
						100%, Reference source for all
2	RIP_CYCLE	99	4, for RIP data collection Cycle 4	Route ID Meeting	FHWA Determination	tables
						100%, Reference source for all
3	PARK_ALPHA	XXXX	Park Alpha Code	Route ID Meeting	NPS References	tables
	111111_11111	717171	Tun Tipiu Code	Troute 12 Treeting	THE References	100%, Reference source for all
4	GROUP_ALPHA	XXXX	Group Alpha Code	Route ID Meeting	NPS References	tables
	_		• •	Ĭ i		100%, Reference source for all
5	PARK_NO	9999	Park Numeric Code	Route ID Meeting	NPS References	tables
						100%, Reference source for all
6	PARK_NAME	(text)	NPS Name of Park	Route ID Meeting	NPS References	tables
						100%, Reference source for all
7	RTE NO	9999XXX	Route Number	Route ID Meeting	Park Input	tables
$\stackrel{\prime}{-}$	KIL_NO	<i>,,,,,</i> ,,,,,,,,,,,,,,,,,,,,,,,,,,,,,,,	Rode Pullion	Route 1D Weeting	Tuk iiput	100%, Reference source for all
8	RTE_NAME	(Text)	Route Name	Route ID Meeting	Park Input	tables
	_			Ŭ		100%, Reference source for all
9	FROM_DESC	(Text)	Beginning terminus of route	Route ID Meeting	Park Input/FHWA Determination	tables
						100%, Reference source for all
10	TO_DESC	(Text)	Ending terminus of route	Route ID Meeting	Park Input/FHWA Determination	tables
	nyan nyan			ARAN Data		100%, Reference source for all
11	INSP_DATE	MM/DD/YYYY	Collection Date	Collection	FHWA Determination	tables
12	FUNCT_CLASS	XX	Functional Class	Route ID Meeting	Park Input/FHWA Determination	100%, Reference source for all tables
					<u> </u>	
13	STATE	XX	State where route is located	Route ID Meeting	Park Input/FHWA Determination	Untested (1)
	CE A EEC	3737	Additional State Park Route	D (ID M (D 11 (FINAD : : :	11.4.4.171
14	STATE2	XX	traverses	Route ID Meeting	Park Input/FHWA Determination	Untested (1)
			NPS's Facility Management Software System (FMSS) Asset			100%, Reference source for all
15	FMSS_NO	(Text)	number	Route ID Meeting	Park Input	tables
15	11.100_110	(10At)	FMSS Surface Equipment	Troute ID Miceting	I mix iliput	the state of the s
16	FMSS_SUR_EQP	(Text)	Number	Route ID Meeting	Park Input	Untested
	`	` '	Park Maintenance District Route		1	100%, Reference source for all
17	M_DISTRICT	(Text)	resides in	Route ID Meeting	Park Input	tables (1)
18	TOPOGRAPHY	(Text)	Predominate Terrain condition for	Route ID Meeting	FHWA Determination	100%, Reference source for all

FIELD	FORMAT	EXPECTED VALUE	SOURCE	VALIDATION	EXPECTED ACCURACY
		Route. (FLAT, ROLLING, MOUNTAINOUS, or URBAN)			tables (1)
		Posted Speed Limit for Route			
POSTED_SPEED	99	Limit along Route)	Route ID Meeting	Park Input/FHWA Determination	Untested (1)
_					100%, Reference source for all
ARAN_ROUTE	XXX	Yes/No	Route ID Meeting	Park Input/FHWA Determination	tables 100%, Reference source for all
PARKING_AREA	XXX	Yes/No	Route ID Meeting	Park Input/FHWA Determination	tables
CONCESSION	XXX	Yes/No	Route ID Meeting	Park Input	100%, Reference source for all tables
COTTELESSIOTT	717171		ARAN Data	T tak Input	100%, Reference source for all
PAVED_MI	999.999	0.001)	Collection	Automatic Output	tables
UNPAVED_MI	999.999	Unpaved mileage (to the nearest 0.001)	Route ID Meeting	Automatic Output	100%, Reference source for all tables
			Contractor Post-		100%, Reference source for all
RTE_LENGTH	999.999	<u> </u>	processing	Automatic Output	tables
		(concrete), BR (brick/pavers), CB			100%, Reference source for all
SURF_TYPE	XX	(cobblestone), OT (other))	Route ID Meeting	Survey Crew Input	tables (1)
UNPAVED	XXXX	Unpaved Route (Yes/No/Both)	Route ID Meeting	Automatic Output	100%, Reference source for all tables
UNPAVED_CAT	XXX	Unpaved Road Category	Route ID Meeting	Automatic Output	Untested
CLIDD	(T1)		Day to ID Markins	D. I. I (FINVA D. (coming)	Haradad
CURB	(1ext)		Route ID Meeting	Park Input/FHWA Determination	Untested
CURB_GUTTER	(Text)	Gutter around perimeter.	Route ID Meeting	Park Input/FHWA Determination	Untested
					100%, Reference source for all
ADJ_ROUTE	9999XXX	Route number	Route ID Meeting	Automatic Output	tables
USER ACCESS	(Text)	Access Designation for Parking	Route ID Meeting	Park Input/FHWA Determination	100%, Reference source for all tables
_	, ,	1			100%, Reference source for all
PHOTO_NO	(Text)	Photo or Image	Route ID Meeting	Survey Crew Input	tables
PLOT SIZE	(Text)	Unpayed Parking Area Size	Route ID Meeting	Automatic Output	100%, Reference source for all tables
	(2010)		Contractor Post-	stomate - stylet	100%, Reference source for all
SQ_FEET	999.999	Route Square Footage	processing	Automatic Output	tables
M RATING	(Text)	Manual Rating	Route ID Meeting	Automatic Output	100%, Reference source for all tables
	POSTED_SPEED ARAN_ROUTE PARKING_AREA CONCESSION PAVED_MI UNPAVED_MI RTE_LENGTH SURF_TYPE UNPAVED UNPAVED CURB CURB CURB_GUTTER ADJ_ROUTE USER_ACCESS PHOTO_NO PLOT_SIZE	POSTED_SPEED 99 ARAN_ROUTE XXX PARKING_AREA XXX CONCESSION XXX PAVED_MI 999.999 UNPAVED_MI 999.999 RTE_LENGTH 999.999 SURF_TYPE XX UNPAVED XXXX UNPAVED_CAT XXX CURB (Text) CURB_GUTTER (Text) ADJ_ROUTE 9999XXX USER_ACCESS (Text) PHOTO_NO (Text) PLOT_SIZE (Text) SQ_FEET 999.999	Route. (FLAT, ROLLING, MOUNTAINOUS, or URBAN) Posted Speed Limit for Route (Value is Predominate Speed Limit along Route) ARAN_ROUTE XXX Yes/No PARKING_AREA XXX Yes/No CONCESSION XXX Yes/No PAVED_MI 999.999 Paved mileage (to the nearest 0.001) UNPAVED_MI 999.999 Official Route Length Surface type (PAVED: AS (asphalt, includes composite), CO (concrete), BR (brick/pavers), CB (cobblestone), OT (other)) UNPAVED XXXX Unpaved Road Category PARKING_AREA XXX Unpaved Road Category PARKING_AREA WITH Curb and Gutter around perimeter. ADJ_ROUTE 9999XXX Route number USER_ACCESS (Text) Access Designation for Parking PHOTO_NO (Text) Photo or Image PLOT_SIZE (Text) Unpaved Parking Area Size SQ_FEET 999.999 Route Square Footage	Route. (FLAT, ROLLING, MOUNTAINOUS, or URBAN) Posted Speed Limit for Route (Value is Predominate Speed Limit along Route) Route ID Meeting ARAN_ROUTE XXX Yes/No Route ID Meeting PARKING_AREA XXX Yes/No Route ID Meeting PARKING_AREA XXX Yes/No Route ID Meeting PAVED_MI 999.999 0.001) Collection UNPAVED_MI 999.999 O.001) Collection UNPAVED_MI 999.999 Official Route Length Processing RTE_LENGTH 999.999 Official Route Length Processing SURF_TYPE XX (cobblestone), OT (other)) Route ID Meeting UNPAVED_CAT XXX Unpaved Road Category Route ID Meeting UNPAVED_CAT XXX Unpaved Road Category Route ID Meeting CURB (Text) Parking Area with Curb around perimeter. Route ID Meeting CURB_GUTTER (Text) Access Designation for Parking Route ID Meeting USER_ACCESS (Text) Access Designation for Parking Route ID Meeting PARKING_AREA XXX Ves/No Route ID Meeting Route ID Meeting	Route (FLAT, ROLLING, MOUNTAINOUS, or URBAN) Posted Speed Limit for Route (Value is Predominate Speed Limit along Route) Route ID Meeting Park Input/FHWA Determination ARAN_ROUTE XXX Yes/No Route ID Meeting Park Input/FHWA Determination ARAN_ROUTE XXX Yes/No Route ID Meeting Park Input/FHWA Determination PARKING_AREA XXX Yes/No Route ID Meeting Park Input/FHWA Determination CONCESSION XXX Yes/No Route ID Meeting Park Input/FHWA Determination PAVED_MI 999.999 Park Input PAVED_MI 999.999 Unpaved mileage (to the nearest Oolection Automatic Output UNPAVED_MI 999.999 Official Route Length Processing Automatic Output RTF_LENGTH 999.999 Official Route Length Processing Automatic Output UNPAVED_MS (asphalt, includes composite), CO (concrete, BR (brick/pavers), CB (cobblestone), OT (other)) RUPAVED XXXX Unpaved Route (Yes/No/Both) Route ID Meeting Survey Crew Input UNPAVED XXXX Unpaved Road Category Route ID Meeting Automatic Output UNPAVED CAT XXX Unpaved Road Category Route ID Meeting Automatic Output UNPAVED Automatic Output UNPAVED Automatic Output UNPAVED Automatic Output CURB (Text) Parking Area with Curb and Gutter around perimeter. Route ID Meeting Park Input/FHWA Determination CURB_GUTTER (Text) Access Designation for Parking Route ID Meeting Park Input/FHWA Determination PHOTO_NO (Text) Photo or Image Route ID Meeting Survey Crew Input PLOT_SIZE (Text) Unpaved Parking Area Size Route ID Meeting Survey Crew Input COntractor Post-processing Automatic Output Contractor Post-processing Automatic Output Contractor Post-processing Automatic Output PLOT_SIZE (Text) Unpaved Parking Area Size Route ID Meeting Automatic Output Contractor Post-processing Automatic Output Contractor Post-processing Automatic Output Contractor Post-processing Automatic Output

	FIELD	FORMAT	EXPECTED VALUE	SOURCE	VALIDATION	EXPECTED ACCURACY
				Contractor Post-		100%, Reference source for all
37	SQ_YARDS	999.999	Route Square Yardage	processing	Automatic Output	tables
38	LANES	XX	Route travel lanes	Route ID Meeting	Automatic Output	Untested (1)
39	PAVE_WIDTH	999.99	Pavement Width (Weighted average)	RIP Post-processing	Automatic Output	100% Referenced to other tables
39	TAVE_WIDTH	777.77	average)	Kii Tost-processing	Automatic Output	100% Referenced to other tables
40	LANE_MILES	999.999	Route Equivalent Lane Miles	RIP Post-processing	Automatic Output	100%, Reference source for all tables
41	AREA_MAP	(Text)	1 or 2-digit number	Contractor Post- processing	FHWA/Contractor Input	100%, Reference source for all tables
42	REMARKS	(Memo)	General remarks on Park route and data collection operations.	Contractor Post- processing	FHWA/Contractor Input	Untested
43	SUMMARY_REC	XXXX-9999XXX	ROUTE_IDENT of summary Park Asset	Route ID Meeting	Park Input/FHWA Determination	100%, Reference source for all tables
44	NPS_REGION	(Text)	Park Region	Route ID Meeting	Park Input/FHWA Determination	100%, Reference source for all tables
45	DIVISION	(Text)	FHWA Division	Route ID Meeting	Park Input/FHWA Determination	100%, Reference source for all tables
46	PCR	999.99	Route Weighted Average PCR value	RIP Post-processing	Automatic Output	100% Referenced to other tables
47	SCR	999.99	Route Weighted Average SCR value	RIP Post-processing	Automatic Output	100% Referenced to other tables
48	AADT	999	Average Adjusted Daily Traffic	RIP	Automatic Output	Untested
49	SADT	999	Seasonal Adjusted Daily Traffic	RIP	Automatic Output	Untested
50	ADT_DATE	MM/DD/YYYY	Traffic Date of Collection	RIP	Automatic Output	Untested
51	BEG_LAT	999.999999	Route Begin GPS Latitude Co- ordinate (decimal degrees)	ARAN Data Collection	Automatic Output	<= 3.00 feet, Referenced from other tables
52	BEG_LON	-999.999999	Route Begin GPS Longitude Co- ordinate (-decimal degrees)	ARAN Data Collection	Automatic Output	<= 3.00 feet, Referenced from other tables
53	BEG_ELEV	99999.9	Route Begin Elevation	ARAN Data Collection	Automatic Output	100% Referenced to other tables
54	BEG_MODE	XXX	Route Begin GPS Satellite Mode during collection	ARAN Data Collection	Automatic Output	100% Referenced to other tables
55	END_LAT	999.999999	Route End GPS Latitude Co- ordinate (decimal degrees)	ARAN Data Collection	Automatic Output	<= 3.00 feet, Referenced from other tables

	FIELD	FORMAT	EXPECTED VALUE	SOURCE	VALIDATION	EXPECTED ACCURACY
56	END_LON	-999.999999	Route End GPS Longitude Co- ordinate (-decimal degrees)	ARAN Data Collection	Automatic Output	<= 3.00 feet, Referenced from other tables
57	END_ELEV	99999.9	Route End Elevation	ARAN Data Collection	Automatic Output	100% Referenced to other tables
58	END_MODE	XXX	Route End GPS Satellite Mode during collection	ARAN Data Collection	Automatic Output	100% Referenced to other tables
59	DATUM	(Text)	LL_WGS84_DD	ARAN Data Collection	Automatic Output	100% Referenced to other tables
60	CHILD_ROUTE	XXX	Yes/No	Route ID Meeting	Automatic Output	100% Reference source for all tables
61	CULVERT_CNT	999	Route Culvert Count	RIP Post-processing	Automatic Output	100% Referenced to other tables
62	DROP_INLET_CNT	999	Route Drop Inlet Count	RIP Post-processing	Automatic Output	100% Referenced to other tables
63	GATE_CNT	999	Route Gate Count	RIP Post-processing	Automatic Output	100% Referenced to other tables
64	TRAFLIGHT_CNT	999	Route Traffic Light Count	RIP Post-processing	Automatic Output	100% Referenced to other tables
65	SIGN_CNT	999	Route Sign Count	RIP Post-processing	Automatic Output	100% Referenced to other tables
66	LWCROSS_CNT	999	Route Low Water Crossing Count	RIP Post-processing	Automatic Output	100% Referenced to other tables
67	BRIDGE_CNT	999	Route Bridge Count	RIP Post-processing	Automatic Output	100% Referenced to other tables
68	TUNNEL_CNT	999	Route Tunnel Count	RIP Post-processing	Automatic Output	100% Referenced to other tables
69	PULLOUT_CNT	999	Route Pullout Count	RIP Post-processing	Automatic Output	100% Referenced to other tables
70	INTERSEC_CNT	999	Route Intersection Count	RIP Post-processing	Automatic Output	100% Referenced to other tables
71	ST_BNDRY_CNT	999	Route State Boundary Count	RIP Post-processing	Automatic Output	100% Referenced to other tables
72	PRK_BNDRY_CNT	999	Route Park Boundary Count	RIP Post-processing	Automatic Output	100% Referenced to other tables
73	RETWALL_CNT	999	Route Retaining Wall Count	RIP Post-processing	Automatic Output	100% Referenced to other tables
74	RR_CROSS_CNT	999	Route RR Crossing Count	RIP Post-processing	Automatic Output	100% Referenced to other tables
75	CATTLE_CNT	999	Route Cattle Guard Count	RIP Post-processing	Automatic Output	100% Referenced to other tables
76	OVHDSIGN_CNT	999	Route Overhead Sign Count	RIP Post-processing	Automatic Output	100% Referenced to other tables
77	MILEMARK_CNT	999	Route Mile Marker Count	RIP Post-processing	Automatic Output	100% Referenced to other tables
78	FHYD_CNT	999	Route Fire Hydrant Count	RIP Post-processing	Automatic Output	100% Referenced to other tables
79	OVERPASS_CNT	999	Route Overpass Count	RIP Post-processing	Automatic Output	100% Referenced to other tables
80	CABLE_TLNG	9999.999 (ft)	Route Total Length Cable Barriers	RIP Post-processing	Automatic Output	100% Referenced to other tables

	FIELD	FORMAT	EXPECTED VALUE	SOURCE	VALIDATION	EXPECTED ACCURACY
			Route Total Length Guard/Guide			
81	GDRAIL_TLNG	9999.999 (ft)	Rail Barriers	RIP Post-processing	Automatic Output	100% Referenced to other tables
			Route Total Length Guard/Guide			
82	GDWALL_TLNG	9999.999 (ft)	Wall Barriers	RIP Post-processing	Automatic Output	100% Referenced to other tables
			Route Total Length Temporary		1	
83	TEMP_BARR_TLNG	9999.999 (ft)	Barriers	RIP Post-processing	Automatic Output	100% Referenced to other tables
			Route Total Length Bollard		1	
84	BOLLARD_TLNG	9999.999 (ft)	Barriers	RIP Post-processing	Automatic Output	100% Referenced to other tables
85	BARRIER_TLNG	9999.999 (ft)	Route Total Length All Barriers	RIP Post-processing	Automatic Output	100% Referenced to other tables
			Route Total Length Curbing			
86	CURB_TLNG	9999.999 (ft)	(excludes Parking Areas)	RIP Post-processing	Automatic Output	100% Referenced to other tables
			Route Total Length Low Water			
87	LWCROSS_TLNG	9999.999 (ft)	Crossings	RIP Post-processing	Automatic Output	100% Referenced to other tables
						100% Referenced to other tables
88	PAVDITCH_TLNG	9999.999 (ft)	Route Total Length Paved Ditch	RIP Post-processing	Automatic Output	(2)
89	TURNOUT_TLNG	9999.999 (ft)	Route Total Length Turnouts	RIP Post-processing	Automatic Output	100% Referenced to other tables
90	LANE_NUMBER	99	Number of Lane Tested	RIP Post-processing	Automatic Output	100% Referenced to other tables
						100% Reference source for all
91	LOCAL_FACTOR	9.9999	Park Location Factor	NPS Partner	Automatic Output	tables
						100% Reference source for all
92	E_ZONE	XXX	Route Environmental Zone	FHWA HPMA	Automatic Output	tables
						100% Reference source for all
93	PAVEMENT_DM	\$99,999,999.99	Pavement Deferred Maintenance	FHWA HPMA	Automatic Output	tables
						100% Reference source for all
94	CRV	\$99,999,999.99	Current Replacement Value	RIP Post-processing	Automatic Output	tables

Database Name: ROUTEINFO.mdb Table Name: PARK_TOTALS

	FIELD	FORMAT	EXPECTED VALUE	SOURCE	VALIDATION	EXPECTED ACCURACY
	THEE	TORWITT	EM ECTED VILLEE	BOCKCE	VILLIDITION	100% Referenced to other
1	RIP_CYCLE	99	4, for RIP data collection Cycle 4	Route ID Meeting	FHWA Determination	tables
			,,			100% Referenced to other
2	PARK_ALPHA	XXXX	Park Alpha Code	Route ID Meeting	FHWA Determination	tables
			•			100% Referenced to other
3	GROUP_ALPHA	XXXX	Group Alpha Code	Route ID Meeting	NPS References	tables
						100% Referenced to other
4	PARK_NO	9999	Park Numeric Code	Route ID Meeting	NPS References	tables
						100% Referenced to other
5	PARK_NAME	XXXX	NPS Name of Park	Route ID Meeting	NPS References	tables
				Route ID Meeting and		1000170
	DIGD DATE		Date that data was collected in the park	ARAN Data		100% Referenced to other
6	INSP_DATE	MM/DD/YYYY	(completion date).	Collection	FHWA Determination	tables
						100% Referenced to other
7	NPS_REGION	XXXX	Park Region	Route ID Meeting	Park Input	tables
						100% Referenced to other
8	DIVISION	XXXX	FHWA Division	Route ID Meeting	FHWA Determination	tables
	T DAVED M	000 000	T . 10 10 100	DIDD		100% Referenced to other
9	T_PAVED_MI	999.999	Total Park Paved Miles	RIP Post-processing	Automatic Output	tables
10	T INDAVED MI	000 000	Tatal Dark Hanner AMTh.	DID Dead and a second	A	100% Referenced to other
10	T_UNPAVED_MI	999.999	Total Park Unpaved Miles	RIP Post-processing	Automatic Output	tables 100% Referenced to other
11	T_ROUTE_MILES	999.999	Total Park Route Miles	RIP Post-processing	Automatic Output	tables
11	1_ROUTE_WILES	777.777	Total Fark Route Willes	Kir rost-processing	Automatic Output	100% Referenced to other
12	T_ARAN_DRIVEN	999.999	Total Park ARAN Driven Miles	RIP Post-processing	Automatic Output	tables
12	1_7H7H7_DHTVEIV	777.777	Total Lark All All All Dilveir Wiles	Kii Tost processing	Tutomatic Output	100% Referenced to other
13	T_ARAN_LMILES	999.999	Total Park ARAN Lane Miles	RIP Post-processing	Automatic Output	tables
						100% Referenced to other
14	T_CONCESS_PAVED	999.999	Total Park Concession Paved Miles	RIP Post-processing	Automatic Output	tables
				1 5	•	100% Referenced to other
15	T_CONCESS_UNPAVED	999.999	Total Park Concession Unpaved Miles	RIP Post-processing	Automatic Output	tables
						100% Referenced to other
16	T_PRK_PAVEDSQFT	999.999	Total Park Parking Paved Square Feet	RIP Post-processing	Automatic Output	tables
			Total Park Parking Unpaved Square			100% Referenced to other
17	T_PRK_UNPAVEDSQFT	999.999	Feet	RIP Post-processing	Automatic Output	tables
			Total Park Concession Parking Paved			100% Referenced to other
18	T_CPRK_PAVEDSQFT	999.999	Square Feet	RIP Post-processing	Automatic Output	tables

						EXPECTED
	FIELD	FORMAT	EXPECTED VALUE	SOURCE	VALIDATION	ACCURACY
1.0			Total Park Concession Parking Unpaved			100% Referenced to other
19	T_CPRK_UNPAVEDSQFT	999.999	Square Feet	RIP Post-processing	Automatic Output	tables
20		000 000				100% Referenced to other
20	T_PARKING_SQFT	999.999	Total Park Parking Square Feet	RIP Post-processing	Automatic Output	tables
	T DADWING AND TO	000 000	Total Park Parking Equivalent Lane			100% Referenced to other
21	T_PARKING_LMILES	999.999	Miles	RIP Post-processing	Automatic Output	tables
22	T MDD GOET	000 000	Total Park Manually Rated Road Square	DIDD		100% Referenced to other
22	T_MRR_SQFT	999.999	Feet	RIP Post-processing	Automatic Output	tables
22	T CMPP COET	000 000	Total Park Concession Manually Rated	DID D		100% Referenced to other
23	T_CMRR_SQFT	999.999	Road Square Feet	RIP Post-processing	Automatic Output	tables
2.4	T MDD ANGER	000 000	Total Park Manually Rated Road	DIDD		100% Referenced to other
24	T_MRR_LMILES	999.999	Equivalent Lane Miles	RIP Post-processing	Automatic Output	tables
2.5		000 000				100% Referenced to other
25	T_LMILES	999.999	Total Park Lane Miles	RIP Post-processing	Automatic Output	tables
						100% Referenced to other
26	T_CULVERT_CNT	999	Total Park Culvert Count	RIP Post-processing	Automatic Output	tables
						100% Referenced to other
27	T_DROP_INLET_CNT	999	Total Park Drop Inlet Count	RIP Post-processing	Automatic Output	tables
						100% Referenced to other
28	T_GATE_CNT	999	Total Park Gate Count	RIP Post-processing	Automatic Output	tables
						100% Referenced to other
29	T_TRAFLIGHT_CNT	999	Total Park Traffic light Count	RIP Post-processing	Automatic Output	tables
						100% Referenced to other
30	T_SIGN_CNT	999	Total Park Sign Count	RIP Post-processing	Automatic Output	tables
						100% Referenced to other
31	T_LWCROSS_CNT	999	Total Park Low Water Count	RIP Post-processing	Automatic Output	tables
						100% Referenced to other
32	T_BRIDGE_CNT	999	Total Park Bridge Count	RIP Post-processing	Automatic Output	tables
						100% Referenced to other
33	T_TUNNEL_CNT	999	Total Park Tunnel Count	RIP Post-processing	Automatic Output	tables
						100% Referenced to other
34	T_PULLOUT_CNT	999	Total Park Pullout Count	RIP Post-processing	Automatic Output	tables
						100% Referenced to other
35	T_INTERSEC_CNT	999	Total Park Intersections Count	RIP Post-processing	Automatic Output	tables
						100% Referenced to other
36	T_ST_BNDRY_CNT	999	Total Park State Boundaries Count	RIP Post-processing	Automatic Output	tables
						100% Referenced to other
37	T_PRK_BNDRY_CNT	999	Total Park Boundaries Count	RIP Post-processing	Automatic Output	tables
						100% Referenced to other
38	T_RETWALL_CNT	999	Total Park Retaining Wall Count	RIP Post-processing	Automatic Output	tables
20		000		DID De star de la constant de la con	A (1000/ D. C. 17 /
39	T_RR_CROSS_CNT	999	Total Park RR Crossing Count	RIP Post-processing	Automatic Output	100% Referenced to other

	EIELD	EODMAT		COLIDGE	WALIDATION	EXPECTED
	FIELD	FORMAT	EXPECTED VALUE	SOURCE	VALIDATION	tables
						tables
						100% Referenced to other
40	T_CATTLE_CNT	999	Total Park Cattle Guard Count	RIP Post-processing	Automatic Output	tables
						100% Referenced to other
41	T_OVHDSIGN_CNT	999	Total Park Overhead Sign Count	RIP Post-processing	Automatic Output	tables
40	T MH EMARK COM	000	T 1 D 1 M 1 G	DID D		100% Referenced to other
42	T_MILEMARK_CNT	999	Total Park Mile Marker Count	RIP Post-processing	Automatic Output	tables
12	T ELIVE CNT	999	Total Dada Fina Hardwart Count	DID Doot annouse in a	Automotic Outout	100% Referenced to other
43	T_FHYD_CNT	999	Total Park Fire Hydrant Count	RIP Post-processing	Automatic Output	tables 100% Referenced to other
44	T_OVERPASS_CNT	999	Total Park Overpass Count	RIP Post-processing	Automatic Output	tables
	1_0VERTASS_CIVI	777	Total Lark Overpass Count	Kii Tost-processing	Automatic Output	100% Referenced to other
45	T_CABLE_TLNG	9999.999 (ft)	Total Length Park Cable Barriers	RIP Post-processing	Automatic Output	tables
-15	T_GTBEE_TET(G))))))))(It)	Total Length Park Guard/Guide Rail	Tan Tost processing	Tutomatic output	100% Referenced to other
46	T_GDRAIL_TLNG	9999.999 (ft)	Barriers	RIP Post-processing	Automatic Output	tables
		()	Total Length Park Guard/Guide Wall			100% Referenced to other
47	T_GDWALL_TLNG	9999.999 (ft)	Barriers	RIP Post-processing	Automatic Output	tables
						100% Referenced to other
48	T_TEMP_BARR_TLNG	9999.999 (ft)	Total Length Park Temporary Barriers	RIP Post-processing	Automatic Output	tables
						100% Referenced to other
49	T_BOLLARD_TLNG	9999.999 (ft)	Total Length Park Bollard Barriers	RIP Post-processing	Automatic Output	tables
						100% Referenced to other
50	T_BARRIER_TLNG	9999.999 (ft)	Total Length All Park Barriers	RIP Post-processing	Automatic Output	tables
-1	T. CURD. TUNG	0000 000 (6)		DIDD		100% Referenced to other
51	T_CURB_TLNG	9999.999 (ft)	Total Length Park Curbing	RIP Post-processing	Automatic Output	tables
50	T I WCDOSS TI NO	0000 000 (ft)	Total I anoth Don't I am Water Coopings	DID Doot annouse in a	A to ot - Otot	100% Referenced to other
52	T_LWCROSS_TLNG	9999.999 (ft)	Total Length Park Low Water Crossings	RIP Post-processing	Automatic Output	tables 100% Referenced to other
53	T_PAVDITCH_TLNG	9999.999 (ft)	Total Length Park Paved Ditches	RIP Post-processing	Automatic Output	tables (2)
- 55	I_IAVBITEII_IENG)))),)))(It)	Total Length Lark Laved Ditelles	Kii Tost-processing	Automatic Output	100% Referenced to other
54	T_TURNOUT_TLNG	9999.999 (ft)	Total Length Park Turnouts	RIP Post-processing	Automatic Output	tables
-		,,,,,,,,(11)				100% Referenced to other
55	PARK_PCR	99.99	Overall Park PCR Rating	RIP Post-processing	Automatic Output	tables
	_				1	100% Referenced to other
56	PARK_RCI	99.99	Overall Park RCI Rating	RIP Post-processing	Automatic Output	tables
						100% Referenced to other
57	PARK_SCR	99.99	Overall Park SCR Rating	RIP Post-processing	Automatic Output	tables
						100% Referenced to other
58	PARK_RUT_INDEX	99.99	Overall Park Rutting Index Rating	RIP Post-processing	Automatic Output	tables
	DADK AG DEST	00.00	Overall Park Alligator Cracking Index	DID D		100% Referenced to other
59	PARK_AC_INDEX	99.99	Rating	RIP Post-processing	Automatic Output	tables

						EXPECTED
	FIELD	FORMAT	EXPECTED VALUE	SOURCE	VALIDATION	ACCURACY
			Overall Park Longitudinal Cracking			100% Referenced to other
60	PARK_LC_INDEX	99.99	Index Rating	RIP Post-processing	Automatic Output	tables
			Overall Park Transverse Cracking Index			100% Referenced to other
61	PARK_TC_INDEX	99.99	Rating	RIP Post-processing	Automatic Output	tables
						100% Referenced to other
62	PARK_PATCH_INDEX	99.99	Overall Park Patching Index Rating	RIP Post-processing	Automatic Output	tables
						100% Referenced to other
63	PARK_CONC_PCR	99.99	Overall Park Concession PCR Rating	RIP Post-processing	Automatic Output	tables