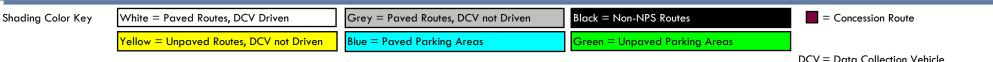
Page 1 of 12

Report Date: 10/08/2019

Cycle 6 NPS / RIP Route ID Report

(Numerical By Summary Route and Subcomponent #)



Red text denotes:

*Unpaved route data (mileages and square footage) were collected by the Road Inventory Program (RIP) only when the Cycle Collected is "6", otherwise the unpaved information was provided by NPS.

DCV = Data Collection Vehicle MRL = Manually Rated Line MRP = Manually Rated Polygon

Federal Lands Highway

Road Inventory Program

- PKG = Parking Areas
- NC = Not Collected

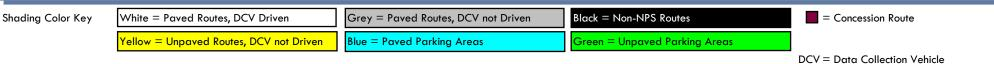
	ROAD INVENTORY (1100 SERIES FMSS LOCATIONS)															
Route No.	Cycle Collected	lteration Collected	FMSS Number	Concessio	Route Name	Route Des	cription To	Maintenance District	FLTP	Paved Miles	Unpaved Miles	Total Mileage	Function Class	Area (SQ FT)	Surf. Type	Area Map
0012	6	2	51896		KENILWORTH PARK ACCESS	FROM DEANE AVENUE NE AND LEE STREET SPUR ON RIGHT	TO END AT BARRIER AT MP 1.10	KENILWORTH PARK	YES	0.78	0.32	1.10	3		AS	2
0013	6	2	52184		ANACOSTIA DRIVE	FROM MIDDLE OF FREDERICK DOUGLAS BRIDGE OVERPASS (S CAPITAL STREET)	TO END OF ROUTE 0016ZZ (ANACOSTIA PAVILION LOOP ROAD) AND ROUTE 0908 (ANACOSTIA BOAT RAMP PARKING)	ANACOSTIA PARK	YES	2.05	0.04	2.09	1		AS	1
0014	6	2	52188		GOOD HOPE ROAD	FROM PARK BOUNDARY (NORTHWEST SIDE OF I-295 OVERPASS)	TO ROUTE 0013 (ANACOSTIA DRIVE)	ANACOSTIA PARK	YES	0.07	0	0.07	1		AS	1
0015	6	2	52192		NICHOLSON STREET SE		TO ROUTE 0013 (ANACOSTIA DRIVE)	ANACOSTIA PARK	YES	0.05	0	0.05	1		AS	1
0016ZZ	6	2	52194		ANACOSTIA PAVILION LOOP ROAD	FROM ROUTE 0013 (ANACOSTIA DRIVE)	TO END OF ROUTE 0013 (ANACOSTIA DRIVE) AND ROUTE 0908 (ANACOSTIA BOAT RAMP PARKING)	ANACOSTIA PARK	YES	0.58	0	0.58	1		AS	1
0017	6	2	52113		FORT DUPONT DRIVE	FROM RANDLE CIRCLE SE	TO ROUTE 0018 (FORT DAVIS DRIVE)	FORT DUPONT	YES	0.80	0	0.80	1		AS	3
0018	6	2	52114		FORT DAVIS DRIVE	FROM RIDGE ROAD SE	TO PENNSYLVANIA AVENUE SE	FORT DUPONT	YES	1.21	0	1.21	1		AS	3
0019	6	2	52115		RIDGE PICNIC AREA ROAD		TO ROUTE 0017 (FORT DUPONT DRIVE)	FORT DUPONT	YES	0.46	0	0.46	3		AS	3
0020ZZ	6	2			HOWARD ROAD AND ANACOSTIA DRIVE SE RAMPS	FROM HOWARD ROAD AND ANACOSTIA DRIVE SE	THROUGH RAMPS	ANACOSTIA PARK	YES	0.25	0	0.25	1		AS	1
0100	NC		52378		FORT FOOTE ROAD	FROM FORT FOOTE ROAD NEAR INTERSECTION WITH JESSICA DRIVE	TO END AT TREE LINE	FORT WASHINGTON	NO	0	0.38	0.38	2		GR	

Page 2 of 12

Report Date: 10/08/2019

Cycle 6 NPS / RIP Route ID Report

(Numerical By Summary Route and Subcomponent #)



Red text denotes:

*Unpaved route data (mileages and square footage) were collected by the Road Inventory Program (RIP) only when the Cycle Collected is "6", otherwise the unpaved information was provided by NPS.

DCV = Data Collection Vehicle MRL = Manually Rated Line MRP = Manually Rated Polygon

Federal Lands Highway

Road Inventory Program

PKG = Parking Areas NC = Not Collected

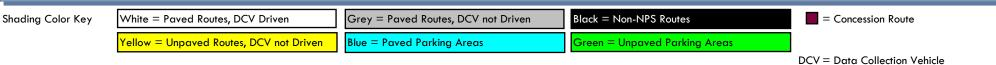
	ROAD INVENTORY (1100 SERIES FMSS LOCATIONS)															
Route No.	Cycle Collected	lteration Collected	FMSS Number	Concessio	Route Name	Route Des	cription To	Maintenance District	FLTP	Paved Miles	Unpaved Miles	Total Mileage		Area (SQ FT)	Surf. Type	Area Map
0101	NC		52238		COLONIAL FARM ACCESS	FROM END OF ROUTE 0112 (BRYAN POINT ROAD)	TO ROUTE 0955 (MAINTENANCE AREA/FUEL STATION)	PISCATAWAY PARK	NO	0	0.44	0.44	2		GR	
0102	6	2	21315		FREDERICK DOUGLAS HOME ACCESS ROAD	FROM 14TH STREET	TO END OF LOOP	FREDERICK DOUGLASS HOME	NO	0.18	0	0.18	6		AS	1
0104ZZ	6	2	52198		ANACOSTIA COMPOUND ACCESS AND AVIATION DRIVE	FROM ROUTE 0013 (ANACOSTIA DRIVE)	TO ROUTE 0014 (GOOD HOPE ROAD)	ANACOSTIA PARK	YES	0.54	0	0.54	2		AS	1
0105ZZ	6	2	52226		ANACOSTIA POOL AND RECREATION FACILITY ROADS	FROM ROUTE 0013 (ANACOSTIA DRIVE)	TO ROUTE 0013 (ANACOSTIA DRIVE)	ANACOSTIA PARK	YES	0.13	0	0.13	2		AS	1
0107	NC		52366		COLONIAL FARM BUILDINGS ACCESS	FROM ROUTE 0101 (COLONIAL FARM ACCESS) ON RIGHT	TO ROUTE 0953 (PISCATAWAY PARK / SAYLOR GROVE VISITORS CENTER PARKING) AT GATE	PISCATAWAY PARK	NO	0	0.40	0.40	6		GR	
0108	6	2	52379		FORT STANTON RESERVOIR ACCESS ROAD	FROM ERIE STREET SE	TO GATE AT RESERVOIR AT MP 0.47	FORT STANTON	YES	0.18	0.29	0.47	2		AS	3
0111	6	2	52432		27TH STREET SE	FROM NAYLOR ROAD SE	TO PARK BOUNDARY (TEXAS AVENUE SE)	FORT STANTON	YES	0.13	0	0.13	2		AS	3
0112	6	2	52239		BRYAN POINT ROAD	FROM PARK BOUNDARY AT PAVEMENT CHANGE	TO BEGIN ROUTE 0101 (COLONIAL FARM ACCESS)	PISCATAWAY PARK	YES	0.20	0	0.20	2		AS	5
0114	NC		52203		RAILROAD YARD ACCESS	FROM ROUTE 0908 (ANACOSTIA BOAT RAMP PARKING)	TO RAILROAD TRACKS	ANACOSTIA PARK	NO	0	0.22	0.22	6		GR	
0117	6	2	52116		Fort dupont Maintenance access Road (f street se)	FROM MINNESOTA AVENUE SE	TO ROUTE 0406ZZ (FORT DUPONT MAINTENANCE YARD AND STABLES ACCESS ROADS)	FORT DUPONT	YES	0.14	0	0.14	5		AS	3
0118	6	2	52117		LANHAM ESTATES LOOP ROAD	FROM ALABAMA AVENUE SE	TO END OF LOOP	FORT DUPONT	YES	0.33	0	0.33	3		AS	3

Page 3 of 12

Report Date: 10/08/2019

Cycle 6 NPS / RIP Route ID Report

(Numerical By Summary Route and Subcomponent #)



Red text denotes:

*Unpaved route data (mileages and square footage) were collected by the Road Inventory Program (RIP) only when the Cycle Collected is "6", otherwise the unpaved information was provided by NPS.

DCV = Data Collection Vehicle MRL = Manually Rated Line MRP = Manually Rated Polygon

Federal Lands Highway

Road Inventory Program

PKG = Parking Areas

NC = Not Collected

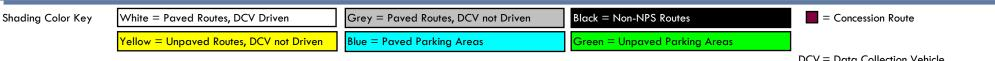
	ROAD INVENTORY (1100 SERIES FMSS LOCATIONS)															
Route No.	Cycle Collected	teration	FMSS Number	Concessio	Route Name	Route Dese	cription To	Maintenance District	FLTP	Paved Miles	Unpaved Miles	Total Mileage	unction	Area (SQ FT)	Surf. Type	Area Map
0120	6	2	52367		WHARF ROAD	FROM WHARF ROAD AT PARK BOUNDARY / FENCE LINE	TO ROUTE 0951 (FARMINGTON LANDING PARKING)	PISCATAWAY PARK	YES	0.32	0	0.32	2		AS	5
0121	NC		104575		MOCKLEY / RIVER ACCESS	FROM PARK BOUNDARY (FERGUSON FOUNDATION)	TO ROUTE 0122 (ACCOKEEK / MOCKLEY POINT ROAD)	PISCATAWAY PARK	NO	0	0.50	0.50	4		GR	
0122	NC		104576		ACCOKEEK / MOCKLEY POINT ROAD	FROM ROUTE 0952 (ACCOKEEK CREEK PARKING (TAYAC))	TO MOCKLEY POINT	PISCATAWAY PARK	NO	0	0.75	0.75	4		GR	
0123	6	2	104577		RIVER ROAD	FROM ROUTE 0124 (MARYLAND STATE HIGHWAY 227)	TO PARK BOUNDARY AT SIDE GATE	PISCATAWAY PARK	YES	0.21	0	0.21	2		AS	5
0124	6	2	104595		MARYLAND STATE HIGHWAY 227	FROM PARK BOUNDARY AT SIGN	TO ROUTE 0956 (MARSHALL HALL BOAT RAMP PARKING)	PISCATAWAY PARK	YES	1.12	0	1.12	2		AS	5
0200	NC		20709		ORCHARD ROAD	FROM ROUTE 0950 (OXON HILL VISITORS CENTER PARKING)	TO INTERSECTION OF ROUTE 0400 (MAIN ENTRANCE LOOP) AND ROUTE 0407 (BACK ROAD)	OXON HILL	NO	0	0.25	0.25	3		GR	
0202	NC		52368		ACCOKEEK CREEK ACCESS ROAD	FROM BRYAN POINT ROAD	TO ROUTE 0969 (ACCOKEEK CREEK ACCESS PARKING)	PISCATAWAY PARK	NO	0	0.25	0.25	4		GR	
0203	NC		51841		WAGON ROAD	FROM ROUTE 0950 (OXON HILL VISITORS CENTER PARKING)	TO ROUTE 0407 (BACK ROAD)	OXON HILL	NO	0	0.23	0.23	6		GR	
0206	6	2	103975		RIDGE PICNIC AREA LOOP	FROM ROUTE 0019 (RIDGE PICNIC AREA ROAD)	TO ROUTE 0019 (RIDGE PICNIC AREA ROAD)	FORT DUPONT	YES	0.09	0	0.09	3		AS	3
0208	6	2	252447		NORTH STADIUM ENTRANCE ROAD	FROM ROUTE 0928 (RFK STADIUM NORTH PARKING)	TO OKLAHOMA AVENUE NE	ANACOSTIA PARK	YES	0.11	0	0.11	3		AS	1
0209	6	2	252448		SOUTH STADIUM ACCESS ROAD	FROM BARNEY CIRCLE AT 17TH STREET	TO ROUTE 0928 (RFK STADIUM NORTH PARKING)	ANACOSTIA PARK	YES	1.15	0.02	1.17	3		AS	1
0210	NC		252449		FORT DUPONT COMMUNITY GARDEN ROAD	FROM ROUTE 0018 (FORT DAVIS DRIVE)	TO END OF LOOP	FORT DUPONT	NO	0	0.27	0.27	3		GR	

Page 4 of 12

Report Date: 10/08/2019

Cycle 6 NPS / RIP Route ID Report

(Numerical By Summary Route and Subcomponent #)



Red text denotes:

*Unpaved route data (mileages and square footage) were collected by the Road Inventory Program (RIP) only when the Cycle Collected is "6", otherwise the unpaved information was provided by NPS.

DCV = Data Collection Vehicle

Federal Lands Highway

Road Inventory Program

- MRL = Manually Rated Line
- MRP = Manually Rated Polygon
- PKG = Parking Areas NC = Not Collected

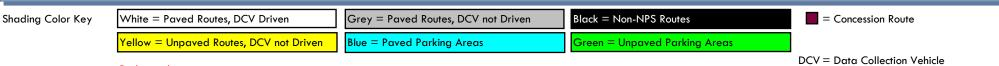
	ROAD INVENTORY (1100 SERIES FMSS LOCATIONS)															
Route No.	Cycle Collected	lteration Collected	FMSS Number	Concessic	Route Name	Route Des From	cription To	Maintenance District	FLTP	Paved Miles	Unpaved Miles	Total Mileage	Functior Class	Area (SQ FT)	Surf. Type	Area Map
0300	6	гт	52369		MARSHALL HALL ACCESS ROAD	FROM ROUTE 0124 (MARYLAND STATE HIGHWAY 227) AT MP 0.72	TO ROUTE 0124 (MARYLAND STATE HIGHWAY 227) AT MP 0.94	PISCATAWAY PARK	YES	0.26	0.02	0.28	3		AS	5
0301	6	2	52370		MARSHALL HALL LOOP ROAD	FROM ROUTE 0300 (MARSHALL HALL ACCESS ROAD)	TO END OF COUNTERCLOCKWISE LOOP	PISCATAWAY PARK	YES	0.10	0.03	0.13	3		AS	5
0303	NC		103973		BRANITAN ROAD	FROM ROUTE 0124 (MARYLAND STATE HIGHWAY 227)	TO JOHNSON CULLEN PROPERTY	PISCATAWAY PARK	NO	0	0.94	0.94	2		GR	
0400	NC		51846		MAIN ENTRANCE LOOP	FROM END OF OXON HILL VISITOR CENTER ENTRANCE ROAD	TO END OF LOOP	OXON HILL	NO	0	0.41	0.41	5		GR	
0401	NC		21270		AQUATIC GARDENS ADMINISTRATIVE ACCESS ROAD	FROM ROUTE 0901 (KENILWORTH AQUATIC GARDENS PARKING)	TO ROUTE 0423 (KENILWORTH AQUATIC GARDENS SERVICE ROAD)	KENILWORTH PARK	NO	0	0.25	0.25	6		GR	
0402	4	1	51911		KENILWORTH MAINTENANCE ACCESS	FROM ANACOSTIA AVENUE NE	TO ROUTE 0906 (KENILWORTH MAINTENANCE YARD)	KENILWORTH PARK	NO	0.08	0	0.08	6		AS	2
0403	NC		51923		LANGSTON SERVICE ROAD	FROM ROUTE 0905 (LANGSTON GOLF COURSE PARKING)	to maintenance Building / Yard	KENILWORTH PARK	NO	0	0.17	0.17	6		GR	
0404	4	1	52120		RIVER TERRACE ACCESS ROAD	FROM ANACOSTIA AVENUE NE	TO END OF PAVEMENT AT MP 0.64	KENILWORTH PARK	YES	0.05	0.59	0.64	5		AS	3
0406ZZ	6	2	52119		FORT DUPONT MAINTENANCE YARD AND STABLES ACCESS ROADS	FROM ROUTE 0117 (FORT DUPONT MAINTENANCE ACCESS ROAD (F STREET SE))	TO ROUTE 0920 (U.S. PARK POLICE FORT DUPONT STABLES AND PARKING)	FORT DUPONT	NO	0.24	0	0.24	6		AS	3
0407	NC		51849		BACK ROAD	FROM INTERSECTION OF ROUTE 0203 (WAGON ROAD) AND ROUTE 0400 (MAIN ENTRANCE LOOP)	TO ROUTE 0408 (BOTTOM ROAD)	OXON HILL	NO	0	0.47	0.47	5		GR	
0408	NC		51852		BOTTOM ROAD	FROM END OF OXON HILL VISITOR CENTER ENTRANCE ROAD	TO OXON HILL BIKE TRAIL	OXON HILL	NO	0	0.82	0.82	6		GR	4

Page 5 of 12

Report Date: 10/08/2019

Cycle 6 NPS / RIP Route ID Report

(Numerical By Summary Route and Subcomponent #)



Red text denotes:

*Unpaved route data (mileages and square footage) were collected by the Road Inventory Program (RIP) only when the Cycle Collected is "6", otherwise the unpaved information was provided by NPS.

MRL = Manually Rated Line MRP = Manually Rated Polygon PKG = Parking Areas

Federal Lands Highway

Road Inventory Program

NC = Not Collected

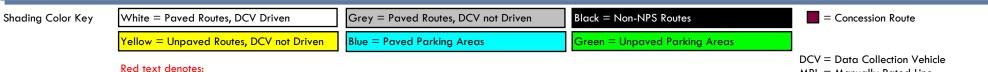
	ROAD INVENTORY (1100 SERIES FMSS LOCATIONS)												lar			
Route No.	Cycle Collected	lteration Collected	FMSS Number	Concessio	Route Name	Route Dese From	ription To	Maintenance District	FLTP	Paved Miles	Unpaved Miles	Total Mileage	Function Class	Area (SQ FT)	Surf. Type	Area Map
0409	NC		51853		NURSERY ROAD	FROM ROUTE 0408 (BOTTOM ROAD)	TO OXON HILL NURSERY		NO	0	0.53	0.53	6		GR	
0410	NC		51854		OXON HILL MAINTENANCE ACCESS ROAD	FROM ROUTE 0408 (BOTTOM ROAD)	TO OXON HILL RESIDENCE	OXON HILL	NO	0	0.09	0.09	6		GR	4
0420	NC		52371		ECOSYSTEM FARM ACCESS ROAD	FROM BRYAN POINT ROAD	TO FARM	PISCATAWAY PARK	NO	0	0.32	0.32	6		GR	
0421	NC		104579		ADMINISTRATIVE LOOP ROAD	FROM ROUTE 0107 (COLONIAL FARM BUILDINGS ACCESS)	TO ROUTE 0107 (COLONIAL FARM BUILDINGS ACCESS)	PISCATAWAY PARK	NO	0	0.07	0.07	6		GR	
0423	NC		104057		KENILWORTH AQUATIC GARDENS SERVICE ROAD	FROM ANACOSTIA AVENUE NE	TO ROUTE 0902 (KENILWORTH AQUATIC GARDENS MAINTENANCE AREA)	KENILWORTH PARK	NO	0	0.32	0.32	6		GR	
0424	6	2	103972		AOF TRAINING PARKING ROAD	FROM ROUTE 0104ZZ (ANACOSTIA COMPOUND ACCESS AND AVIATION DRIVE)	TO END OF PAVEMENT	ANACOSTIA PARK	NO	0.11	0	0.11	6		AS	1
0425	NC		103967		FORT DUPONT SUMMER THEATRE SERVICE ROAD	FROM ROUTE 0117 (FORT DUPONT MAINTENANCE ACCESS ROAD (F STREET SE))	TO ROUTE 0922 (FORT DUPONT ACTIVITY CENTER PARKING)	FORT DUPONT	NO	0	0.09	0.09	6		GR	1
0426	NC		103966		PARK HEADQUARTERS OVERFLOW PARKING ACCESS ROAD	FROM ROUTE 0104ZZ (ANACOSTIA COMPOUND ACCESS AND AVIATION DRIVE)	TO ROUTE 0964A (HEADQUARTERS OVERFLOW PARKING A)	ANACOSTIA PARK	NO	0	0.32	0.32	5		GR	
0427	NC		252450		FAA TOWER ACCESS ROAD	FROM ROUTE 0968 (FORT FOOTE PARKING)	TO FAA TOWER	FORT WASHINGTON	NO	0	0.13	0.13	6		GR	
0429	NC		252451		HARMONY HALL ACCESS ROAD	FROM LIVINGSTON ROAD	TO END OF LOOP	FORT WASHINGTON	NO	0	0.16	0.16	5		GR	
0430	6	1	20707		OXON HILL ACCESS ROAD	FROM BALD EAGLE ROAD (PARK BOUNDARY) AND ROUTE 0950 (OXON HILL VISITORS CENTER PARKING)	TO ROUTE 0408 (BOTTOM ROAD)	OXON HILL	NO	0.10	0	0.10	6		AS	4

Page 6 of 12

Report Date: 10/08/2019

Cycle 6 NPS / RIP Route ID Report

(Numerical By Summary Route and Subcomponent #)



*Unpaved route data (mileages and square footage) were collected by the Road Inventory Program (RIP) only when the Cycle Collected is "6", otherwise the unpaved information was provided by NPS.

MRL = Manually Rated Line MRP = Manually Rated Polygon PKG = Parking Areas

Federal Lands Highway

Road Inventory Program

NC = Not Collected

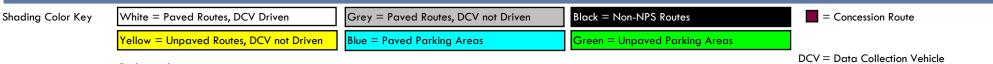
				-	PAR	KING AREA INVENTORY (1300 SERIES FMSS LOCAT	IONS)					
Route	Cycle Collected	tion ected	FMSS	cession		Route De	scription	Maintenance	_	Access	Area	Surf.	Area
No.	C C C	ltera Coll	Number	Con	Route Name	From	То	District	FLTP	Level	(SQ FT)	Туре	Мар
0901	6	2	21271		KENILWORTH AQUATIC GARDENS PARKING	FROM ANACOSTIA AVENUE NE	TO ROUTE 0401 (AQUATIC GARDENS ADMINISTRATIVE ACCESS ROAD)	KENILWORTH PARK	YES	PUBLIC	40,446	AS	2
0902	NC		52121		KENILWORTH AQUATIC GARDENS MAINTENANCE AREA	FROM END OF ROUTE 0423 (KENILWORTH AQUATIC GARDENS SERVICE ROAD)	TO PARKING	KENILWORTH PARK	NO	NONPUBLIC	634	GR	
0903	NC		52122		KENILWORTH PARKING 1	ADJACENT TO ROUTE 0012 (KENILWORTH PARK ACCESS) AT MP 0.33 ON RIGHT		KENILWORTH PARK	NO	PUBLIC	50,500	GR	
0904	NC		52123		KENILWORTH PARKING 2	ADJACENT TO ROUTE 0012 (KENILWORTH PARK ACCESS) AT MP 0.72 ON RIGHT		KENILWORTH PARK	NO	PUBLIC	152,000	GR	
0905	6	2	52129		LANGSTON GOLF COURSE PARKING	FROM 26TH STREET NE	TO PARKING	ANACOSTIA PARK	YES	PUBLIC	51,130	AS	1
0906	6	2	21434		KENILWORTH MAINTENANCE YARD	FROM ROUTE 0402 (KENILWORTH MAINTENANCE ACCESS) AT END	THROUGH MAINTENANCE YARD	KENILWORTH PARK	NO	NONPUBLIC	52,432	AS	2
0907	6	2	52217		PAVILION PARKING NORTH	FROM ROUTE 0016ZZ (ANACOSTIA PAVILION LOOP ROAD)	TO ROUTE 0013 (ANACOSTIA DRIVE)	ANACOSTIA PARK	YES	PUBLIC	65,686	AS	1
0908	6	2	21471		ANACOSTIA BOAT RAMP PARKING	FROM ROUTE 0013 (ANACOSTIA DRIVE) AND ROUTE 0016ZZ (ANACOSTIA PAVILION LOOP ROAD)	TO ROUTE 0114 (RAILROAD YARD ACCESS)	ANACOSTIA PARK	YES	PUBLIC	54,654	AS	1
0909	6	2	21429		PAVILION PARKING SOUTH	FROM ROUTE 0016ZZ (ANACOSTIA PAVILION LOOP ROAD)	TO ROUTE 0016ZZ (ANACOSTIA PAVILION LOOP ROAD)	ANACOSTIA PARK	YES	PUBLIC	101,439	AS	1
0911	6	2	52222		NICHOLSON COMFORT STATION PARKING	FROM ROUTE 0015 (NICHOLSON STREET SE)	TO PARKING	ANACOSTIA PARK	YES	PUBLIC	13,448	AS	1
0912	6	2	52223		ANACOSTIA POOL & RECREATION FACILITY PARKING	FROM ROUTE 0105ZZ (ANACOSTIA POOL AND RECREATION FACILITY ROADS) ON RIGHT	TO PARKING	ANACOSTIA PARK	YES	PUBLIC	61,953	AS	1

Page 7 of 12

Report Date: 10/08/2019

Cycle 6 NPS / RIP Route ID Report

(Numerical By Summary Route and Subcomponent #)



Red text denotes:

*Unpaved route data (mileages and square footage) were collected by the Road Inventory Program (RIP) only when the Cycle Collected is "6", otherwise the unpaved information was provided by NPS.

MRL = Manually Rated Line MRP = Manually Rated Polygon PKG = Parking Areas

Federal Lands Highway

Road Inventory Program

NC = Not Collected

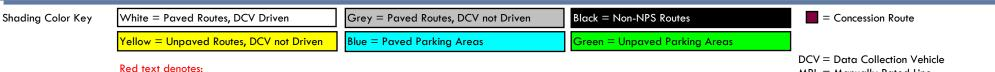
				-	PAR	KING AREA INVENTORY	(1300 SERIES FMSS LOCAT	(IONS)					
Route	e ected	lteration Collected	FMSS	cessior		Route D	escription	Maintenance	<u>م</u>	Access	Area	Surf.	Area
No.		ltera Collo	Number	Con	Route Name	From	То	District	FLTP	Level	(SQ FT)	Туре	Мар
0913ZZ	6	2	21430		NACE PARK HEADQUARTERS PARKING AREAS	FROM ROUTE 0104ZZ (ANACOSTIA COMPOUND ACCESS AND AVIATION DRIVE)	TO PARKING	ANACOSTIA PARK	NO	NONPUBLIC	48,969	AS	1
091 <i>5</i> ZZ	6	2	52225		U.S. PARK POLICE AVIATION AND FUEL RAMP PARKING	FROM ROUTE 0104ZZ (ANACOSTIA COMPOUND ACCESS AND AVIATION DRIVE)	TO ROUTE 0104ZZ (ANACOSTIA COMPOUND ACCESS AND AVIATION DRIVE)	ANACOSTIA PARK	NO	NONPUBLIC	13,535	AS	1
0916	6	2	21432		U.S. PARK POLICE OFFICE PARKING	FROM ROUTE 0104ZZ (ANACOSTIA COMPOUND ACCESS AND AVIATION DRIVE)	TO PARKING	ANACOSTIA PARK	YES	PUBLIC	52,940	AS	1
091 <i>7</i>	6	2	21316		FREDERICK DOUGLASS HOME PARKING	FROM W STREET SE	TO PARKING	FREDERICK DOUGLASS HOME	YES	PUBLIC	10,727	AS	1
0918	6	2	21427		FORT DUPONT MAINTENANCE YARD PARKING	FROM ROUTE 0406ZZ (FORT DUPONT MAINTENANCE YARD AND STABLES ACCESS ROADS)	TO PARKING	FORT DUPONT	NO	NONPUBLIC	9,416	AS	3
0919A	6	2	52111		FORT DUPONT INTERIOR MAINTENANCE AREA	FROM ROUTE 0406ZZ (FORT DUPONT MAINTENANCE YARD AND STABLES ACCESS ROADS)	TO PARKING	FORT DUPONT	NO	NONPUBLIC	18,281	AS	3
0919B	6	2	104060		FORT DUPONT REAR MAINTENANCE AREA	FROM ROUTE 0406ZZ (FORT DUPONT MAINTENANCE YARD AND STABLES ACCESS ROADS)	TO PARKING	FORT DUPONT	NO	NONPUBLIC	5,466	AS	3
0920	6	2	52112		U.S. PARK POLICE FORT DUPONT STABLES AND PARKING	FROM ROUTE 0406ZZ (FORT DUPONT MAINTENANCE YARD AND STABLES ACCESS ROADS)	TO ROUTE 0406ZZ (FORT DUPONT MAINTENANCE YARD AND STABLES ACCESS ROADS)	FORT DUPONT	NO	NONPUBLIC	10,927	AS	3
0922	6	2	21428		FORT DUPONT ACTIVITY CENTER PARKING	FROM ROUTE 0017 (FORT DUPONT DRIVE) AT MP 0.21 ON LEFT	TO ROUTE 0425 (FORT DUPONT SUMMER THEATRE SERVICE ROAD) AT END	FORT DUPONT	YES	PUBLIC	45,358	AS	3
0924	NC		52231		JAMES CREEK MARINA UNPAVED PARKING	FROM V STREET SE	TO PARKING	ANACOSTIA PARK	NO	PUBLIC	13,175	GR	
0925	6	2	252452		RFK STADIUM SOUTH PARKING	FROM 22ND STREET SE	TO PARKING	ANACOSTIA PARK	YES	PUBLIC	155,816	AS	1

Page 8 of 12

Report Date: 10/08/2019

Cycle 6 NPS / RIP Route ID Report

(Numerical By Summary Route and Subcomponent #)



*Unpaved route data (mileages and square footage) were collected by the Road Inventory Program (RIP)

only when the Cycle Collected is "6", otherwise the unpaved information was provided by NPS.

MRL = Manually Rated Line MRP = Manually Rated Polygon PKG = Parking Areas

Federal Lands Highway

Road Inventory Program

NC = Not Collected

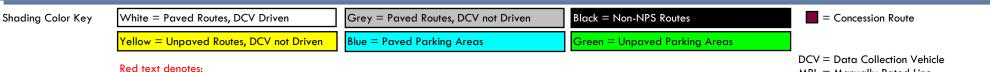
				Ę	PAR	KING AREA INVENTORY (1300 SERIES FMSS LOCAT	IONS)					
Route	e ected	ation lected	FMSS	cessior		Route De	scription	Maintenance	FLTP	Access	Area	Surf.	Area
No.	р С С	Coll	Number	Con	Route Name	From	То	District	5	Level	(SQ FT)	Туре	Мар
0926	6	2	252453		RFK STADIUM NORTH PARKING / DC POLICE	FROM C STREET RAMP ACCESS AT GATE	TO C STREET RAMP ACCESS AT GATE	ANACOSTIA PARK	YES	PUBLIC	109,904	AS	1
0927	6	2	252454		RFK STADIUM SOUTHEAST PARKING	FROM INDEPENDENCE AVENUE SE	TO ROUTE 0209 (SOUTH STADIUM ACCESS ROAD)	ANACOSTIA PARK	YES	PUBLIC	796,587	AS	1
0928	6	2	252455		RFK STADIUM NORTH PARKING	FROM C STREET NE	TO PARKING	ANACOSTIA PARK	YES	PUBLIC	1,624,889	AS	1
0930	6	2	252456		RFK STADIUM EAST / DC ARMORY OVERFLOW PARKING	FROM 19TH STREET NE	TO PARKING	ANACOSTIA PARK	YES	PUBLIC	343,823	AS	1
0950	6	2	20708		OXON HILL VISITORS CENTER PARKING	FROM INTERSECTION OF ROUTE 0408 (BOTTOM ROAD) AND ROUTE 0430 (OXON HILL ACCESS ROAD)	TO ROUTE 0430 (OXON HILL ACCESS ROAD)	OXON HILL	YES	PUBLIC	40,739	AS	4
0951	NC		52372		FARMINGTON LANDING PARKING	FROM END OF ROUTE 0120 (WHARF ROAD)	TO PARKING	PISCATAWAY PARK	NO	PUBLIC	10,909	GR	
0952	NC		104110		ACCOKEEK CREEK PARKING (TAYAC)	FROM BEGIN ROUTE 0122 (ACCOKEEK / MOCKLEY POINT ROAD)	TO PARKING	PISCATAWAY PARK	NO	PUBLIC	1,161	GR	
0953	NC		52374		PISCATAWAY PARK / SAYLOR GROVE VISITORS CENTER PARKING	FROM ROUTE 0112 (BRYAN POINT ROAD)	TO END OF ROUTE 0107 (COLONIAL FARM BUILDINGS ACCESS) AT GATE	PISCATAWAY PARK	NO	PUBLIC	51,000	GR	
0954	NC		52375		COLONIAL FARM BUILDINGS PARKING	FROM ROUTE 0101 (COLONIAL FARM ACCESS) ON LEFT	TO ROUTE 0101 (COLONIAL FARM ACCESS) ON LEFT	PISCATAWAY PARK	NO	PUBLIC	11,250	GR	
0955	NC		52376		MAINTENANCE AREA/FUEL STATION	FROM END OF ROUTE 0101 (COLONIAL FARM ACCESS)	TO PARKING	PISCATAWAY PARK	NO	NONPUBLIC	1,387	GR	
0956	6	2	52377		MARSHALL HALL BOAT RAMP PARKING	FROM END OF ROUTE 0124 (MARYLAND STATE HIGHWAY 227)	TO ROUTE 0124 (MARYLAND STATE HIGHWAY 227)	PISCATAWAY PARK	YES	PUBLIC	47,445	AS	5
0957	NC		104279		OXON HILL EMPLOYEE PARKING	FROM ROUTE 0407 (BACK ROAD)	TO PARKING	OXON HILL	NO	NONPUBLIC	6,950	GR	

Page 9 of 12

Report Date: 10/08/2019

Cycle 6 NPS / RIP Route ID Report

(Numerical By Summary Route and Subcomponent #)



*Unpaved route data (mileages and square footage) were collected by the Road Inventory Program (RIP) only when the Cycle Collected is "6", otherwise the unpaved information was provided by NPS.

MRL = Manually Rated Line MRP = Manually Rated Polygon PKG = Parking Areas

Federal Lands Highway

Road Inventory Program

NC = Not Collected

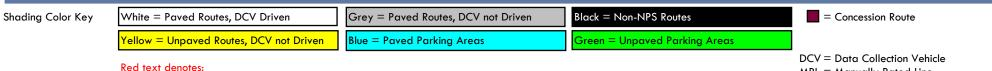
				-	PAR	KING AREA INVENTORY (1300 SERIES FMSS LOCA	TIONS)					
Route	lected	ected	FMSS	cessior		Route De	scription	Maintenance	ب	Access	Area	Surf.	Area
No.	Cycl	n Si≣	umber	Con	Route Name	From	То	District	FLTP	Level	(SQ FT)	Туре	Мар
0959	NC	10	04278		COLONIAL FARM ADMINISTRATIVE BUILDING PARKING	FROM ROUTE 0421 (ADMINISTRATIVE LOOP ROAD)	TO PARKING	PISCATAWAY PARK	NO	NONPUBLIC	2,625	GR	
0961	NC	10	04280		ACCOKEEK CREEK OUTER VISITOR PARKING	ADJACENT TO ROUTE 0202 (ACCOKEEK CREEK ACCESS ROAD) ON LEFT		PISCATAWAY PARK	NO	PUBLIC	3,350	GR	
0964A	NC	10	04281		HEADQUARTERS OVERFLOW PARKING A	FROM ROUTE 0104ZZ (ANACOSTIA COMPOUND ACCESS AND AVIATION DRIVE)	TO PARKING	ANACOSTIA PARK	NO	NONPUBLIC	10,098	GR	1
0964B	NC	10	04282		HEADQUARTERS OVERFLOW PARKING B	FROM ROUTE 0426 (PARK HEADQUARTERS OVERFLOW PARKING ACCESS ROAD)	TO PARKING	ANACOSTIA PARK	NO	NONPUBLIC	6,272	GR	
0964C	NC	10	04283		HEADQUARTERS OVERFLOW PARKING C	FROM ROUTE 0426 (PARK HEADQUARTERS OVERFLOW PARKING ACCESS ROAD)	TO PARKING	ANACOSTIA PARK	NO	NONPUBLIC	12,594	GR	
0965A	NC	10	04284		AVIATION ROAD BALLFIELD PARKING A	ADJACENT TO ROUTE 0104ZZ (ANACOSTIA COMPOUND ACCESS AND AVIATION DRIVE)		ANACOSTIA PARK	NO	PUBLIC	9,699	GR	
0965B	NC	1(04285		AVIATION ROAD BALLFIELD PARKING B	FROM ROUTE 0104ZZ (ANACOSTIA COMPOUND ACCESS AND AVIATION DRIVE)	TO PARKING	ANACOSTIA PARK	NO	PUBLIC	9,434	GR	
0966ZZ	NC	2.	52457		LANHAM ESTATES PARK PICNIC PARKING AREAS	FROM ROUTE 0118 (LANHAM ESTATES LOOP ROAD) ON LEFT AND RIGHT SIDES	TO PARKING	FORT DUPONT	NO	PUBLIC	6,580	GR	
0968	NC	10	04111		FORT FOOTE PARKING	FROM ROUTE 0100 (FORT FOOTE ROAD)	TO PARKING	FORT WASHINGTON	NO	PUBLIC	4,870	GR	
0969	NC	5	52373		ACCOKEEK CREEK ACCESS PARKING	FROM END OF ROUTE 0202 (ACCOKEEK CREEK ACCESS ROAD)	TO PARKING	PISCATAWAY PARK	NO	PUBLIC	6,799	GR	
0970	NC	10	04109		KENILWORTH AQUATIC GARDENS EMPLOYEE PARKING 1	FROM ROUTE 0423 (KENILWORTH AQUATIC GARDENS SERVICE ROAD) ON RIGHT	TO PARKING	KENILWORTH PARK	NO	NONPUBLIC	10,608	GR	

Page 10 of 12

Report Date: 10/08/2019

Cycle 6 NPS / RIP Route ID Report

(Numerical By Summary Route and Subcomponent #)



*Unpaved route data (mileages and square footage) were collected by the Road Inventory Program (RIP) only when the Cycle Collected is "6", otherwise the unpaved information was provided by NPS.

MRL = Manually Rated Line MRP = Manually Rated Polygon PKG = Parking Areas

Federal Lands Highway

Road Inventory Program

NC = Not Collected

	PARKING AREA INVENTORY (1300 SERIES FMSS LOCATIONS)												
Route No.	Cycle Collected	lteration Collected	FMSS Number	Concessio	Route Name	Route De	scription To	Maintenance District	FLTP	Access Level	Area (SQ FT)	Surf. Type	Area Map
0971	NC		104071		KENILWORTH AQUATIC GARDENS EMPLOYEE PARKING 2	FROM ROUTE 0423 (KENILWORTH AQUATIC GARDENS SERVICE ROAD) ON LEFT	TO PARKING	KENILWORTH PARK	NO	NONPUBLIC	1,200	GR	
0972	NC		51904		LANGSTON DRIVING RANGE PARKING	FROM BENNING ROAD	TO PARKING	KENILWORTH PARK	NO	PUBLIC	91,000	GR	
0981	6	2	252458		U.S. PARK POLICE IMPOUND PARKING / AOF SOUTH ROADWAY	FROM ROUTE 0104ZZ (ANACOSTIA COMPOUND ACCESS AND AVIATION DRIVE)	TO ROUTE 0104ZZ (ANACOSTIA COMPOUND ACCESS AND AVIATION DRIVE)	ANACOSTIA PARK	NO	NONPUBLIC	24,431	AS	1
0982	6	2	252459		JAMES CREEK PAVED PARKING	FROM V STREET SW	TO V STREET SW	ANACOSTIA PARK	YES	PUBLIC	72,158	AS	1
0987	6	2	252460		QUARLES FIELD PARKING	FROM ANACOSTIA AVENUE NE	TO PARKING	KENILWORTH PARK	YES	PUBLIC	9,051	со	2
0989	6	2	252461		3801 SOUTH CAPITOL STREET HOUSE PARKING AND COMPLEX	FROM INTERSECTION OF S CAPITOL STREET SE/SW, MARTIN LUTHER KING JR AVENUE, AND HALLEY PLACE SE	TO PARKING		NO	NONPUBLIC	8,797	AS	4
0990	NC		252462		RALEIGH STREET HOUSE ACCESS AND PARKING	FROM RALEIGH STREET SE	TO PARKING		NO	NONPUBLIC	8,590	GR	
0991ZZ	6	2	252463		ANACOSTIA DRIVE PULLOFF AREAS (SOUTH CAPITOL STREET TO BOAT RAMP)	ADJACENT TO ROUTE 0013 (ANACOSTIA DRIVE)		ANACOSTIA PARK	YES	PUBLIC	30,311	AS	1

Page 11 of 12 Report Date: 1		Cycle 6 NPS / RIP Rou (Numerical By Summary Route and S	•	Federal Lands Highway Road Inventory Program
Shading Color Key	White = Paved Routes, DCV Driven	Grey = Paved Routes, DCV not Driven	Black = Non-NPS Routes	= Concession Route
	Yellow = Unpaved Routes, DCV not Driven	Blue = Paved Parking Areas	Green = Unpaved Parking Areas	
		quare footage) were collected by the Road Inv otherwise the unpaved information was provid		DCV = Data Collection Vehicle MRL = Manually Rated Line MRP = Manually Rated Polygon PKG = Parking Areas NC = Not Collected

Cycle 6 Summary Totals for National Capital Parks - East

Cyc	cle 6 Route Totals		
	NPS Maintained	Concessionaire Maintained	Park Totals
Paved Roads, Data Collection Vehicle Rated (Miles)	10.75	1.26	12.02
Paved Roads, Manually Rated Length (Miles)	0	0	0
Paved Roads, Manually Rated Area (Sq. Ft.)	0	0	0
Unpaved Roads (Miles)	10.06	0.02	10.08
Paved Parking (Sq. Ft.)	889,739	3,031,019	3,920,758
Unpaved Parking (Sq. Ft.)	482,685	0	482,685

Cycle 6 Lane Miles and Overall Pavement Condition										
	Lanes Miles*	Pavement Condition Rating**								
Data Collection Vehicle Routes	23.37	53								
Manually Rated Roads	0	N/A								
Parking Areas	67.51	50								

* Equivalent Lane Miles are calculated by route using the following equations: - DCV and MRLs = (PAVE_WIDTH x PAVED_MI) / 11 foot lane **Parking and Manually Rated Routes are assigned the following PCR values based on the type of observed distresses:

- MRPs and PKGs = SQ_FEET / 5280 / 11 foot lane

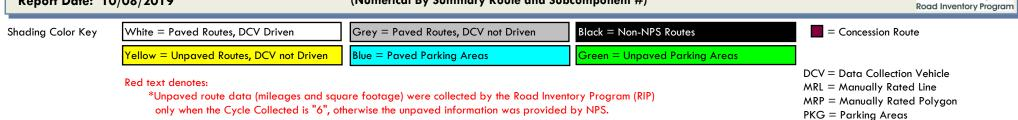
-Excellent = 97 -Good = 90 -Poor = 53, 30, or 0 -Construction / Not Rated = -1

-Fair = 73 ated = -1 Page 12 of 12

Report Date: 10/08/2019

Cycle 6 NPS / RIP Route ID Report

(Numerical By Summary Route and Subcomponent #)



NC = Not Collected

Federal Lands Highway

General Park Road Functional Classification (FC) Table

FC	Туре	User Access	Description	Route Numbers	Surface Types
1	Principal Park Road Rural Parkway	Public	Roads which constitute the main access route, circulatory tour, or thoroughfare for park visitors. Rural Parkways (e.g. Natchez Trace) are numbered 0001 - 0009.	0001 - 0009 0010 - 0099	AS - Asphaltic Concrete Pavement
2	Connector Park Road	Public	Roads which provide access within a park to areas of scenic, scientific, recreational or cultural interest, such as overlooks, campgrounds, etc.	0100 - 0199	BR - Brick or Pavers Road Bed CB - Cobble Stone Road Bed
3	Special Purpose Park Road	Public	Roads which provide circulation within public areas, such as campgrounds, picnic areas, visitor center complexes, concessionaire facilities, etc. These roads generally serve low-speed traffic and are often designed for one-way circulation.	0200 - 0299	CO - Portland Cement Concrete Pavement GR - Gravel Road Bed
4	Primitive Park Road	Public	Roads which provide circulation through remote areas and/or access to primitive campgrounds and undeveloped areas. These roads frequently have no minimum design standards and their use may be limited to specially equipped vehicles. Note: Functional Classes 3 and 4 have the same route numbers because, historically, they were numbered similarly.	0200 - 0299	NV - Native or Dirt Material Road Bed
5	Administrative Park Road	Public	All public roads intended for access to administrative developments or structures such as park offices, employee quarters, or utility areas.	0400 - 0499	OT - Other Materials Road Bed
6	Administrative Park Road (Restricted Access)	Nonpublic	All roads normally closed to the public, including patrol roads, truck trails, and other similar roads. Note: Functional Classes 5 and 6 have the same route numbers because historically they were numbered similarly and often there is little distinction between these routes. For example, because utility areas and employee housing are often closed to the public, this restriction would result in classification of FC 6 rather than FC 5.	0400 - 0499	
7	Urban Parkway	Public	These facilities serve high volumes of park and non-park related traffic and are restricted, limited-access facilities in an urban area. This category of roads primarily encompasses the major parkways which serve as gateways to our nation's capital. Other major park roads or portions thereof, however, may be included in this category.	0001 - 0009	
8	City Street	Public	City streets are usually extensions of the adjoining street system that are owned and maintained by the National Park Service. The construction and/or reconstruction should conform with accepted local engineering practice and local conditions.	0600 - 0699	
N/A	Non-NPS Roads	Public	State, County, or City owned roads which border, traverse, or provide access to Park Facilities or Locations. Non-NPS roads are not assigned functional classes and are driven for GPS and Video Log only.	5000 - 5999]

A park road system contains those roads within or giving access to a park or other unit of the NPS which are administered by the NPS, or by the Service in cooperation with other agencies. The assignment of a functional classification (FC) to a park road is not based on traffic volumes or design speed, but on the intended use or function of that road or route.

The historic route numbering system also included a 300 series for interpretive roads, and a 500 series for one-way roads. There are approximately 250 roads nationwide which are designated by the 300 and 500 series. The numbers for these roads will be maintained for reporting consistency. However, since these interpretive and one-way routes are not as clearly tied to a specific functional class, the 300 and 500 series will be discontinued for future use.

Page 1 of 5

Report Date: 10/08/2019

NPS / RIP Subcomponent Details for NACE

(Numerical By Summary Route and Subcomponent #)



Shading Color Key	White = Paved Routes, DCV Driven	Grey = Paved Routes, DCV not Driven	Black = Paved Routes, Non-NPS	Concession Route
	Yellow = Unpaved Routes, DCV not Driven	Blue = Paved Parking Areas	Green = Unpaved Parking Areas	
		are footage) were collected by the Road Invento nerwise the unpaved information was provided b		DCV = Data Collection Vehicle MRL = Manually Rated Line MRP = Manually Rated Polygon PKG = Parking Areas

NC = Not Collected

	SUMMARY ROUTE INVENTORY FOR ROADS (1100 SERIES FMSS LOCATIONS)												
Route Number	FMSS Number	Cycle Collected	lteration Collected	Concessio	Route Name	Route Des	cription To	FLTP	Paved Miles	Unpaved Miles	Total Mileage	Function Class	Area (SQ FT)
0016ZZ	52194	6	2		ANACOSTIA PAVILION LOOP ROAD	FROM ROUTE 0013 (ANACOSTIA DRIVE)	TO END OF ROUTE 0013 (ANACOSTIA DRIVE) AND ROUTE 0908 (ANACOSTIA BOAT RAMP PARKING)	YES	0.58	0.00	0.58	1	
0020ZZ		6	2		HOWARD ROAD AND ANACOSTIA DRIVE SE RAMPS	FROM HOWARD ROAD AND ANACOSTIA DRIVE SE	THROUGH RAMPS	YES	0.25	0.00	0.25	1	
0104ZZ	52198	6	2		ANACOSTIA COMPOUND ACCESS AND AVIATION DRIVE	FROM ROUTE 0013 (ANACOSTIA DRIVE)	TO ROUTE 0014 (GOOD HOPE ROAD)	YES	0.54	0.00	0.54	2	
0105ZZ	52226	6	2		ANACOSTIA POOL AND RECREATION FACILITY ROADS	FROM ROUTE 0013 (ANACOSTIA DRIVE)	TO ROUTE 0013 (ANACOSTIA DRIVE)	YES	0.13	0.00	0.13	2	
0406ZZ	52119	6	2		FORT DUPONT MAINTENANCE YARD AND STABLES ACCESS ROADS	FROM ROUTE 0117 (FORT DUPONT MAINTENANCE ACCESS ROAD (F STREET SE))	TO ROUTE 0920 (U.S. PARK POLICE FORT DUPONT STABLES AND PARKING)	NO	0.24	0.00	0.24	6	

				E	SUMMARY ROUTE INVER	TORY FOR PARKING AREAS (130	0 SERIES FMSS LOCATIONS)			
Route	Route FMSS P F F F F F F F F F F F F F F F F F F									Area
Number	Number	လိုမ်ိဳ	ltero Coll	Con	Route Name	From	То		Access	(SQ FT)
0913ZZ	21430	6	2		NACE PARK HEADQUARTERS PARKING AREAS	FROM ROUTE 0104ZZ (ANACOSTIA COMPOUND ACCESS AND AVIATION DRIVE)	TO PARKING	NO	NONPUBLIC	48,969
091 <i>5</i> ZZ	52225	6	2		U.S. PARK POLICE AVIATION AND FUEL RAMP PARKING	FROM ROUTE 0104ZZ (ANACOSTIA COMPOUND ACCESS AND AVIATION DRIVE)	TO ROUTE 0104ZZ (ANACOSTIA COMPOUND ACCESS AND AVIATION DRIVE)	NO	NONPUBLIC	13,535
0966ZZ	252457	NC			LANHAM ESTATES PARK PICNIC PARKING AREAS	FROM ROUTE 0118 (LANHAM ESTATES LOOP ROAD) ON LEFT AND RIGHT SIDES	TO PARKING	NO	PUBLIC	6,580
0991ZZ	252463	6	2		ANACOSTIA DRIVE PULLOFF AREAS (SOUTH CAPITOL STREET TO BOAT RAMP)	ADJACENT TO ROUTE 0013 (ANACOSTIA DRIVE)		YES	PUBLIC	30,311

Page 2 of 5

Report Date: 10/08/2019

NPS / RIP Subcomponent Details for NACE

(Numerical By Summary Route and Subcomponent #)



Shading Color Key	White = Paved Routes, DCV Driven	Grey = Paved Routes, DCV not Driven	Black = Paved Routes, Non-NPS	Concession Route
	Yellow = Unpaved Routes, DCV not Driven	Blue = Paved Parking Areas	Green = Unpaved Parking Areas	
		are footage) were collected by the Road Invent nerwise the unpaved information was provided		DCV = Data Collection Vehicle MRL = Manually Rated Line MRP = Manually Rated Polygon PKG = Parking Areas NC = Not Collected

NACE National Capital Parks - East

NACE-0016ZZ Subcomponent Breakdown

Route	FMSS	ile lected	ation lected	icession.		Route Des	cription	_ &	Paved				Area
Number	Number	δů	lter Col	Cor	Route Name	From	То	FLT	Miles	Miles	Mileage	<u>n</u> G	(SQ FT)
0016AZ	52194	6	2		ANACOSTIA PAVILION LOOP ROAD (MAIN)	FROM ROUTE 0013 (ANACOSTIA DRIVE)	TO END OF ROUTE 0013 (ANACOSTIA DRIVE) AND ROUTE 0908 (ANACOSTIA BOAT RAMP PARKING)	YES	0.56	0.00	0.56	1	
0016BZ	52194	6	2		ANACOSTIA PAVILION LOOP ROAD SPUR	FROM ROUTE 0016AZ (ANACOSTIA PAVILION LOOP ROAD (MAIN))	TO ROUTE 0013 (ANACOSTIA DRIVE)	YES	0.02	0.00	0.02	1	

NACE-0020ZZ Subcomponent Breakdown													
Route	FMSS Number	ycle ollected	eration ollected	oncessio	Route Name	Route Des	•	F.	Paved Miles	Unpaved Miles	Total Mileage	unction. lass	Area (SQ FT)
Nomber	Nomber	ΰŬ	≚ŭ	Ŭ	Koole Name	From	То	Ē	Miles	Miles	mileage	ĒΟ	()
0020AZ		6	2		ANACOSTIA DRIVE SE SPUR RAMP TO S CAPITAL STREET SE	FROM ROUTE 0013 (ANACOSTIA DRIVE)	TO ROUTE 0020BZ (ANACOSTIA DRIVE SE RAMP TO S CAPITAL STREET SE)	YES	0.06	0.00	0.06	1	
0020BZ		6	2		ANACOSTIA DRIVE SE RAMP TO S CAPITAL STREET SE	FROM ROUTE 0013 (ANACOSTIA DRIVE)	TO ANACOSTIA DRIVE SE RAMP AT PARK BOUNDARY	YES	0.08	0.00	0.08	1	
0020CZ		6	2		S CAPITAL STREET SE RAMP TO HOWARD ROAD SE RAMP	FROM S CAPITAL STREET SE RAMP AT PARK BOUNDARY	TO ROUTE 0020DZ (HOWARD ROAD SE RAMP TO ANACOSTIA DRIVE SE)	YES	0.04	0.00	0.04	1	
0020DZ		6	2		HOWARD ROAD SE RAMP TO ANACOSTIA DRIVE SE	FROM HOWARD ROAD SE RAMP AT PARK BOUNDARY	TO ROUTE 0013 (ANACOSTIA DRIVE)	YES	0.07	0.00	0.07	1	

Page 3 of 5

NPS / RIP Subcomponent Details for NACE

Report Date: 10/08/2019 (Numerical By Summary Route and Subcomponent #)

Federal Lands Highway Road Inventory Program

Shading Color Key	White = Paved Routes, DCV Driven	Grey = Paved Routes, DCV not Driven	Black = Paved Routes, Non-NPS	Concession Route
	Yellow = Unpaved Routes, DCV not Driven	Blue = Paved Parking Areas Green = Unpaved Parking Areas		
		are footage) were collected by the Road Invent herwise the unpaved information was provided		DCV = Data Collection Vehicle MRL = Manually Rated Line MRP = Manually Rated Polygon PKG = Parking Areas NC = Not Collected

NACE National Capital Parks - East

NACE-0104ZZ Subcomponent Breakdown

Route Number	FMSS Number	Cycle Collected	lteration Collected	Concession	Route Name	Route Des	cription To	I FLTP	Paved Miles	Unpaved Miles	Total Mileage		Area (SQ FT)
0104AZ	52198	6	2		ANACOSTIA COMPOUND ACCESS	FROM ROUTE 0013 (ANACOSTIA DRIVE)	TO BEGIN ROUTE 0104BZ (AVIATION DRIVE) AT INTERSECTION WITH ROUTE 0981 (U.S. PARK POLICE IMPOUND PARKING / AOF SOUTH ROADWAY)	YES	0.18	0.00	0.18	2	
0104BZ	52198	6	2		AVIATION DRIVE	FROM END OF ROUTE 0104AZ (ANACOSTIA COMPOUND ACCESS) AT INTERSECTION WITH ROUTE 0981 (U.S. PARK POLICE IMPOUND PARKING / AOF SOUTH ROADWAY)	TO ROUTE 0014 (GOOD HOPE ROAD)	YES	0.36	0.00	0.36	2	

NACE-	NACE-0105ZZ Subcomponent Breakdown												
Route Number	FMSS Number	Cycle Collected	lteration Collected	Concessic	Route Name	Route Des	scription To	FLTP	Paved Miles	Unpaved Miles	Total Mileage	Function Class	Area (SQ FT)
0105AZ	52226	6	2		ANACOSTIA POOL AND RECREATION FACILITY ROAD	FROM ROUTE 0013 (ANACOSTIA DRIVE) AT MP 1.23	TO ROUTE 0013 (ANACOSTIA DRIVE) AT MP 1.26	YES	0.11	0.00	0.11	2	
0105BZ	52226	6	2		ANACOSTIA POOL AND RECREATION FACILITY ROAD CUT-THRU	FROM ROUTE 0105AZ (ANACOSTIA POOL AND RECREATION FACILITY ROAD) AT MP 0.03	TO ROUTE 0105AZ (ANACOSTIA POOL AND RECREATION FACILITY ROAD) AT MP 0.08	YES	0.02	0.00	0.02	2	

Page 4 of 5

Report Date: 10/08/2019

NPS / RIP Subcomponent Details for NACE

(Numerical By Summary Route and Subcomponent #)



Shading Color Key	White = Paved Routes, DCV Driven	Grey = Paved Routes, DCV not Driven	Black = Paved Routes, Non-NPS	Concession Route
	Yellow = Unpaved Routes, DCV not Driven	Blue = Paved Parking Areas	Green = Unpaved Parking Areas	
		are footage) were collected by the Road Invent herwise the unpaved information was provided		DCV = Data Collection Vehicle MRL = Manually Rated Line MRP = Manually Rated Polygon PKG = Parking Areas NC = Not Collected

NACE National Capital Parks - East

NACE-0406ZZ Subcomponent Breakdown

Route	FMSS Number	le lected	ation lected	Icession	Route Description						s ional Total 1		Area
Number	Number	ပိပိ	Ler Col	Ŝ	Route Name	From	То	FLT	Miles	Miles	Mileage	ŋ ŋ	(SQ FT)
0406AZ	52119	6	2		FORT DUPONT STABLE ACCESS	FROM ROUTE 0117 (FORT DUPONT MAINTENANCE ACCESS ROAD (F STREET SE))	TO ROUTE 0920 (U.S. PARK POLICE FORT DUPONT STABLES AND PARKING)	NO	0.18	0.00	0.18	6	
0406BZ	52119	6	2		FORT DUPONT MAINTENANCE YARD ACCESS	FROM ROUTE 0406AZ (FORT DUPONT STABLE ACCESS)	TO ROUTE 0919A (FORT DUPONT INTERIOR MAINTENANCE AREA)	NO	0.06	0.00	0.06	6	

NACE-0913ZZ Subcomponent Breakdown

Route	FMSS	le ected	ation lected	Icessic		Route Description			User	Area
Number	FMSS Number	ς Ω Ω	Coll Coll	Cor	Route Name	From	То	FLTF	Access	(SQ FT)
0913AZ	21430	6	2		NACE PARK HEADQUARTERS PARKING A	FROM ROUTE 0104AZ (ANACOSTIA COMPOUND ACCESS)		NO	NONPUBLIC	17,972
0913BZ	21430	6	2		NACE PARK HEADQUARTERS PARKING B	FROM ROUTE 0104BZ (AVIATION DRIVE)	TO PARKING	NO	NONPUBLIC	13,220
0913CZ	21430	6	2		NACE PARK HEADQUARTERS PARKING C	FROM ROUTE 0104AZ (ANACOSTIA COMPOUND ACCESS)	TO PARKING	NO	NONPUBLIC	17,777

NACE-	NACE-0915ZZ Subcomponent Breakdown											
Route	FMSS			cession		Route Description			User	Area		
Number	Number	ပိုင်	Coll	Con	Route Name	From	То	FLTI	Access	(SQ FT)		
0915AZ	52225	6	2		U.S. PARK POLICE AVIATION PARKING	FROM ROUTE 0104BZ (AVIATION DRIVE)	TO ROUTE 0104BZ (AVIATION DRIVE)	NO	NONPUBLIC	8,537		
091 <i>5</i> BZ	52225	6	2		USPP AVIATION FUEL RAMP	FROM ROUTE 0104BZ (AVIATION DRIVE)	TO ROUTE 0104BZ (AVIATION DRIVE)	NO	NONPUBLIC	4,998		

Page 5 of 5

Report Date: 10/08/2019

NPS / RIP Subcomponent Details for NACE

(Numerical By Summary Route and Subcomponent #)



Shading Color Key	White = Paved Routes, DCV Driven	Grey = Paved Routes, DCV not Driven	Black = Paved Routes, Non-NPS	Concession Route
	Yellow = Unpaved Routes, DCV not Driven	Blue = Paved Parking Areas	Green = Unpaved Parking Areas	
	Red text denotes: *Unpaved route data (mileages and squa only when the Cycle Collected is "6", oth		DCV = Data Collection Vehicle MRL = Manually Rated Line MRP = Manually Rated Polygon PKG = Parking Areas NC = Not Collected	

NACE National Capital Parks - East

NACE-0966ZZ Subcomponent Breakdown

Route	FMSS Number	le lected ation	Icessio		Route Description			User	Area
Number	Number		ġ ð	Route Name	From	То	FLTI	Access	(SQ FT)
0966AZ	252457	NC		LANHAM ESTATES PARK PICNIC AREA PARKING A	FROM ROUTE 0118 (LANHAM ESTATES LOOP ROAD) ON LEFT	TO PARKING	NO	PUBLIC	3,380
0966BZ	252457	NC		LANHAM ESTATES PARK PICNIC AREA PARKING B	FROM ROUTE 0118 (LANHAM ESTATES LOOP ROAD) ON RIGHT	TO PARKING	NO	PUBLIC	3,200

Route Number	FMSS	cle llected	ation llected	ncession		Route Desc	ute Description			Area
Number	Number	ວໍ້ ເ	Col Col	õ	Route Name	From	То	FLT	Access	(SQ FT)
0991AZ	252463	6	2		ANACOSTIA DRIVE PULLOFF AREA A	ADJACENT TO ROUTE 0013 (ANACOSTIA DRIVE) AT MP 0.15 ON LEFT		YES	PUBLIC	4,275
0991BZ	252463	6	2		ANACOSTIA DRIVE PULLOFF AREA B	ADJACENT TO ROUTE 0013 (ANACOSTIA DRIVE) AT MP 0.702 ON RIGHT		YES	PUBLIC	2,449
0991CZ	252463	6	2		ANACOSTIA DRIVE PULLOFF AREA C	ADJACENT TO ROUTE 0013 (ANACOSTIA DRIVE) AT MP 0.969 ON RIGHT		YES	PUBLIC	2,431
0991DZ	252463	6	2		ANACOSTIA DRIVE PULLOFF AREA D	ADJACENT TO ROUTE 0013 (ANACOSTIA DRIVE) AT MP 1.04 ON RIGHT		YES	PUBLIC	7,964
0991EZ	252463	6	2		ANACOSTIA DRIVE PULLOFF AREA E	ADJACENT TO ROUTE 0013 (ANACOSTIA DRIVE) AT MP 1.318 PM LEFT		YES	PUBLIC	11,362
0991FZ	252463	6	2		ANACOSTIA DRIVE PULLOFF AREA F	ADJACENT TO ROUTE 0013 (ANACOSTIA DRIVE) AT MP 1.833 ON LEFT		YES	PUBLIC	1,830