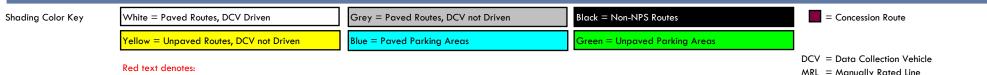
Page 1 of 6

Report Date: 05/24/2021

### Cycle 6 NPS / RIP Route ID Report

(Numerical By Summary Route and Subcomponent #)



\*Unpaved route data (mileages and square footage) were collected by the Road Inventory Program (RIP) only when the Cycle Collected is "6", otherwise the unpaved information was provided by NPS.

MRL = Manually Rated Line MRP = Manually Rated Polygon

Federal Lands Highway

**Road Inventory Program** 

- PKG = Parking Areas
- NC = Not Collected

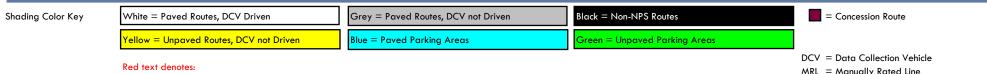
						ROAD INVENTORY	(1100 SERIES FMSS L	OCATIONS)					_			
Route No.	Cycle Collected	lteration Collected	FMSS Number	Concession	Route Name	Route De	scription To	Maintenance District	FLTP	Paved Miles	Unpaved Miles	Total Mileage	Functiona Class	Area (SQ FT)	Surf. Type	Area Map
0010	6	2	94649		PITTSBURG LANDING ROAD	FROM ROUTE 5000 (TENNESSEE STATE HIGHWAY 22) AT MP 0.21	TO END OF LOOP	SHILOH DISTRICT	YES	1.21	0.00	1.21	1		AS	1
0011	6	2	76216		CORINTH - PITTSBURG LANDING ROAD	FROM END OF ROUTE 0021 (HAGY ROAD) (PAVEMENT CHANGE)	TO ROUTE 0012 (RECONNOITERING ROAD)	SHILOH DISTRICT	YES	2.97	0.47	3.44	1		со	1
0012	6	2	94658		RECONNOITERING ROAD	FROM ROUTE 0011 (CORINTH - PITTSBURG LANDING ROAD)	TO ROUTE 0013 (PEABODY ROAD) AT MP 0.63	SHILOH DISTRICT	YES	0.77	0.00	0.77	1		AS	1
0013	6	2	94659		PEABODY ROAD	FROM ROUTE 0011 (CORINTH - PITTSBURG LANDING ROAD) AT MP 2.32	TO ROUTE 0014 (EASTERN CORINTH ROAD) AT MP 0.15	SHILOH DISTRICT	YES	1.00	0.00	1.00	1		AS	1
0014	6	2	94724		EASTERN CORINTH ROAD	FROM SOUTH PARK BOUNDARY ON GLADDEN ROAD	to route 0011 (corinth - Pittsburg landing road) at mp 0.81	SHILOH DISTRICT	YES	1.30	0.00	1.30	1		AS	1
0016	6	2	69127		SHERMAN ROAD	FROM END OF ROUTE 0023 (CAVALRY ROAD) AT SIGN	to route 0011 (corinth - Pittsburg landing Road) at mp 1.71	SHILOH DISTRICT	YES	0.67	0.00	0.67	1		AS	1
0017	6	2	94728		CONFEDERATE TRENCH ROAD	FROM ROUTE 0016 (SHERMAN ROAD) AT MP 0.09	TO ROUTE 0016 (SHERMAN ROAD) AT MP 0.19	SHILOH DISTRICT	YES	0.21	0.00	0.21	1		AS	1
0018	6	2	94729		HAMBURG-PURDY ROAD	FROM ROUTE 5000 (TENNESSEE STATE HIGHWAY 22)	TO EAST PARK BOUNDARY ON FEDERAL ROAD	SHILOH DISTRICT	YES	2.28	0.00	2.28	1		со	1
0019	6	2	69128		HAMBURG - SAVANNAH ROAD	FROM ROUTE 0018 (HAMBURG-PURDY ROAD) AT MP 2.04	TO PARK BOUNDARY AT OWL CREEK	SHILOH DISTRICT	YES	1.26	1.67	2.93	1		AS	1
0020	6	2	94731		TENT HOSPITAL LOOP	FROM ROUTE 0018 (HAMBURG-PURDY ROAD) AT MP 2.27	TO ROUTE 0018 (HAMBURG-PURDY ROAD) AT MP 2.10	SHILOH DISTRICT	YES	0.23	0.00	0.23	1		AS	1
0021	6	2	94732		HAGY ROAD	FROM ROUTE 0010 (PITTSBURG LANDING ROAD) AT MP 0.60	TO BEGINNING OF ROUTE 0011 (CORINTH - PITTSBURG LANDING ROAD) AT PAVEMENT CHANGE	SHILOH DISTRICT	YES	0.16	0.00	0.16	1		AS	1

Page 2 of 6

Report Date: 05/24/2021

### Cycle 6 NPS / RIP Route ID Report

(Numerical By Summary Route and Subcomponent #)



\*Unpaved route data (mileages and square footage) were collected by the Road Inventory Program (RIP) only when the Cycle Collected is "6", otherwise the unpaved information was provided by NPS.

MRL = Manually Rated Line MRP = Manually Rated Polygon

Federal Lands Highway

**Road Inventory Program** 

PKG = Parking Areas

#### NC = Not Collected

	ROAD INVENTORY (1100 SERIES FMSS LOCATIONS)															
Route No.	Cycle Collected	lteration Collected	FMSS Number	Concession	Route Name	Route D	escription To	Maintenance District	FLTP	Paved Miles	Unpaved Miles	Total Mileage	Functiona Class	Area (SQ FT)	Surf. Type	Area Map
0023	6	2	69854		CAVALRY ROAD	FROM ROUTE 0019 (HAMBURG - SAVANNAH ROAD)	TO BEGINNING OF ROUTE 0016 (SHERMAN ROAD)	SHILOH DISTRICT	YES	0.89	0.00	0.89	1		AS	1
0030	6	2	105815		CORINTH INTERPRETIVE CENTER DRIVE	FROM WEST LINDEN STREET	TO END OF LOOP	CORINTH DISTRICT	YES	0.18	0.00	0.18	1		AS	2
0100	6	2	94733		BROWN'S LANDING ROAD	FROM ROUTE 0019 (HAMBURG - SAVANNAH ROAD) AT MP 0.89 ON RIGHT	TO BEGINNING OF ROUTE 0101 (DILL BRANCH ROAD)	SHILOH DISTRICT	YES	0.61	0.00	0.61	1		AS	1
0101	6	2	231768		DILL BRANCH ROAD	FROM END OF ROUTE 0100 (BROWN'S LANDING ROAD)	TO ROUTE 0010 (PITTSBURG LANDING ROAD) AT MP 1.00 ON RIGHT	Shiloh district	YES	0.74	0.00	0.74	1		AS	1
0201	NC		69840		HORNET'S NEST ROAD	FROM ROUTE 0014 (EASTERN CORINTH ROAD)	TO ROUTE 0014 (EASTERN CORINTH ROAD)	SHILOH DISTRICT	NO	0.00	0.26	0.26	3		GR	1
0400	6	2	94735		WELKER'S ROAD	FROM ROUTE 0010 (PITTSBURG LANDING ROAD) AT MP 0.86	TO END OF LOOP	SHILOH DISTRICT	YES	0.33	0.00	0.33	5		AS	1
0401	NC		69112		ROBERSON TRACT ROAD	FROM ROUTE 5000 (TENNESSEE STATE HIGHWAY 22)	TO ENTRANCE GATE	SHILOH DISTRICT	NO	0.00	0.07	0.07	6		GR	1
0403	6	2	69852		WOOLF FIELD ROAD	FROM ROUTE 0011 (CORINTH - PITTSBURG LANDING ROAD)	TO ROUTE 0018 (HAMBURG-PURDY ROAD)	SHILOH DISTRICT	YES	0.11	0.00	0.11	1		AS	1
0406	NC				BURNS' PROPERTY ROAD	FROM NORTH POLK STREET	TO END OF LOOP		NO	0.00	1.66	1.66	6		GR	2

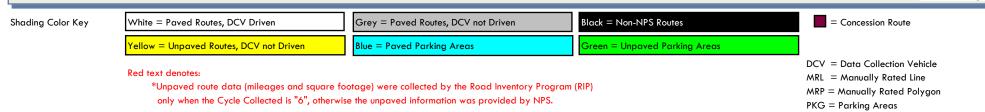
					NON-NP	S ROADS INVENTORY									
Route No.	Cycle Collected Iteration	FMSS Number	Concession	Route Name	Route De	scription To	Maintenance District	FLTP	Paved Miles	Unpaved Miles	Total Mileage	Functional Class	Area (SQ FT)	Surf. Type	Area Map
5000	4 1		•	TENNESSEE STATE HIGHWAY 22	FROM NORTH PARK BOUNDARY	TO SOUTH PARK BOUNDARY		NO	3.52	0.00	3.52			AS	1

Page	3	of	6
------	---	----	---

Report Date: 05/24/2021

### Cycle 6 NPS / RIP Route ID Report

(Numerical By Summary Route and Subcomponent #)



NC = Not Collected

Federal Lands Highway

**Road Inventory Program** 

				NON-N	PS ROADS INVENTORY	,							
Route	le ected ected	FMSS	cession	Route D	escription	Maintenance	~	Paved	Unpaved	Total 👬	g Area	Surf.	Area
No.		Number	S Route Name	From	То	District	ET	Miles	Miles	Mileage	은 문 (SQ FT)	Туре	Map
5001	4 1		SHILOH ROAD	FROM ROUTE 5000 (TENNESSEE STATE HIGHWAY 22)	TO WEST PARK BOUNDARY		NO	0.46	0.00	0.46		AS	1
5002	4 1		PRATT LANE	FROM ROUTE 5000 (TENNESSEE STATE HIGHWAY 22)	TO WEST PARK BOUNDARY		NO	0.08	0.00	0.08		AS	1

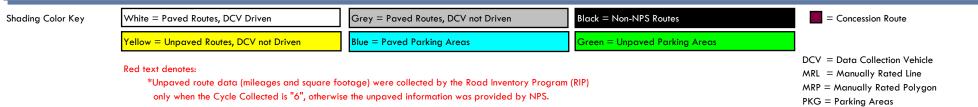
	PARKING AREA INVENTORY (1300 SERIES FMSS LOCATIONS)												
Route No.	Cycle Collected	lteration Collected	FMSS Number	Concession	Route Name	Route	Description To	Maintenance District	FLTP	Access Level	Area (SQ FT)	Surf. Type	Area Map
0900	6	2	94736		VISITOR CENTER PARKING	FROM ROUTE 0010 (PITTSBURG LANDING ROAD)	TO PARKING	SHILOH DISTRICT	YES	PUBLIC	52,385	AS	1
0901	NC		69831		ADMINISTRATIVE PARKING (CEMETERY BARN)	FROM ROUTE 0900 (VISITOR CENTER PARKING)	TO PARKING	SHILOH DISTRICT	NO	NONPUBLIC	1,981	GR	1
0903	6	2	94739		NATIONAL CEMETERY PARKING	ADJACENT TO ROUTE 0010 (PITTSBURG LANDING ROAD)		SHILOH DISTRICT	YES	PUBLIC	2,391	AS	1
0904	6	2	94740		MAINTENANCE AREA PARKING	FROM ROUTE 0400 (WELKER'S ROAD)	TO MAINTENANCE AREA	SHILOH DISTRICT	NO	NONPUBLIC	37,736	AS	1
0905	6	2	94741		WAR CABIN LOOP PARKING	FROM ROUTE 0019 (HAMBURG - SAVANNAH ROAD)		SHILOH DISTRICT	YES	PUBLIC	9,333	AS	1
0906	6	2	94742		JOHNSTON MONUMENT ACCESS PARKING	FROM ROUTE 0019 (HAMBURG - SAVANNAH ROAD)	TO ROUTE 0019 (HAMBURG - SAVANNAH ROAD)	SHILOH DISTRICT	YES	PUBLIC	10,581	AS	1
0907	6	2	94743		PICNIC AREA PAVILLION PARKING	FROM ROUTE 5000 (TENNESSEE STATE HIGHWAY 22)	TO PARKING	SHILOH DISTRICT	YES	PUBLIC	28,060	AS	1
0909	NC		69837		REA SPRINGS PARKING	FROM ROUTE 0013 (PEABODY ROAD)	TO PARKING	SHILOH DISTRICT	NO	PUBLIC	18,421	GR	1
0910	6	2	69851		INDIAN MOUND PARKING	FROM ROUTE 0100 (BROWN'S LANDING ROAD)	TO ROUTE 0100 (BROWN'S LANDING ROAD)	SHILOH DISTRICT	YES	PUBLIC	11,104	AS	1

Page 4	4 of 6	)
--------	--------	---

Report Date: 05/24/2021

### Cycle 6 NPS / RIP Route ID Report

(Numerical By Summary Route and Subcomponent #)



NC = Not Collected

Federal Lands Highway

**Road Inventory Program** 

						PARKING AREA INVENTORY	(1300 SERIES FMSS LOCATION	<b>S</b> )					
Route	eted	tion	FMSS	ession		Route D	escription	Maintenance	۵.	Access	Area	Surf.	Area
No.	C V de Colle	lterat Colle	Number	Conc	Route Name	From	То	District	FLT	Level	(SQ FT)	Туре	Мар
0912	6	2	105816		CORINTH INTERPRETIVE CENTER PARKING	FROM ROUTE 0030 (CORINTH INTERPRETIVE CENTER DRIVE) AT MP 0.05 ON LEFT	TO PARKING		YES	PUBLIC	22,108	AS	2
091 <i>7</i>	6	2	231770		CORINTH INTERPRETIVE CENTER SERVICE PARKING	FROM ROUTE 0030 (CORINTH INTERPRETIVE CENTER DRIVE) AT MP 0.12 ON RIGHT	TO PARKING		NO	NONPUBLIC	10,022	AS	2
0918	6	2			HAWK PROPERTY PARKING	FROM ROUTE 5000 (TENNESSEE STATE HIGHWAY 22)	TO PARKING	CORINTH DISTRICT	YES	PUBLIC	34,856	AS	2

Page 5 of 6 Report Date: 05	/24/2021	Cycle 6 NPS / RIP Ro (Numerical By Summary Route and	•	Federal Lands Highway Road Inventory Program
Shading Color Key	White = Paved Routes, DCV Driven	Grey = Paved Routes, DCV not Driven	Black = Non-NPS Routes	= Concession Route
	Yellow = Unpaved Routes, DCV not Driven	Blue = Paved Parking Areas	Green = Unpaved Parking Areas	
		re footage) were collected by the Road Inventory Pr erwise the unpaved information was provided by NF	• • •	DCV = Data Collection Vehicle MRL = Manually Rated Line MRP = Manually Rated Polygon PKG = Parking Areas NC = Not Collected

### Cycle 6 Summary Totals for Shiloh National Military Park

Cycle 6 Route Totals									
	NPS Maintained	Concessionaire Maintained	Park Totals						
Paved Roads, Data Collection Vehicle Rated (Miles)	14.92	0	14.92						
Paved Roads, Manually Rated Length (Miles)	0	0	0						
Paved Roads, Manually Rated Area (Sq. Ft.)	0	0	0						
Unpaved Roads (Miles)	4.13	0	4.13						
Paved Parking (Sq. Ft.)	218,576	0	218,576						
Unpaved Parking (Sq. Ft.)	20,402	0	20,402						

Cycle 6 Lane Miles and Overall Pavement Condition								
LanesPavementMiles*Condition Rating**								
Data Collection Vehicle Routes	23.91	80						
Manually Rated Roads	0	N/A						
Parking Areas	3.76	67						

\* Equivalent Lane Miles are calculated by route using the following equations: - DCV and MRLs = (PAVE\_WIDTH x PAVED\_MI) / 11 foot la \*\*Parking and Manually Rated Routes are assigned the following PCR values based on the type of observed distresses:

ne type of observed distresses:		
-Excellent = 97	-Good = 90	-Fair = 73
-Poor = 53, 30, or 0	-Construction / Not Rated = -1	

- DCV and MRLs = (PAVE\_WIDTH x PAVED\_MI) / 11 foot lane - MRPs and PKGs = SQ\_FEET / 5280 / 11 foot lane Page 6 of 6

Report Date: 05/24/2021

### Cycle 6 NPS / RIP Route ID Report

(Numerical By Summary Route and Subcomponent #)



Shading Color Key	White = Paved Routes, DCV Driven	Grey = Paved Routes, DCV not Driven	Black = Non-NPS Routes	= Concession Route
	Yellow = Unpayed Routes, DCV not Driven	Blue = Paved Parking Areas	Green = Unpaved Parking Areas	
	Red text denotes: *Unpaved route data (mileages and square only when the Cycle Collected is "6", otherw	DCV = Data Collection Vehicle MRL = Manually Rated Line MRP = Manually Rated Polygon PKG = Parking Areas NC = Not Collected		

#### **General Park Road Functional Classification (FC) Table**

FC	Туре	User Access	Description	Route Numbers	Surface Types	
1	Principal Park Road Rural Parkway	Public	Roads which constitute the main access route, circulatory tour, or thoroughfare for park visitors. Rural Parkways (e.g. Natchez Trace) are numbered 0001 - 0009.	0001 - 0009 0010 - 0099	AS - Asphaltic Concrete Pavement BR - Brick or Pavers Road Bed CB - Cobble Stone Road Bed	
2	Connector Park Road	Public	Roads which provide access within a park to areas of scenic, scientific, recreational or cultural interest, such as overlooks, campgrounds, etc.	0100 - 0199		
3	Special Purpose Park Road	Public	Roads which provide circulation within public areas, such as campgrounds, picnic areas, visitor center complexes, concessionaire facilities, etc. These roads generally serve low-speed traffic and are often designed for one-way circulation.	0200 - 0299	CO - Portland Cement Concrete Pavement GR - Gravel Road Bed	
4	Primitive Park Road	Public	Roads which provide circulation through remote areas and/or access to primitive campgrounds and undeveloped areas. These roads frequently have no minimum design standards and their use may be limited to specially equipped vehicles. Note: Functional Classes 3 and 4 have the same route numbers because, historically, they were numbered similarly.	0200 - 0299	NV - Native or Dirt Material Road Bed	
5	Administrative Park Road	Public	All public roads intended for access to administrative developments or structures such as park offices, employee quarters, or utility areas.	0400 - 0499	OT - Other Materials Road Bed	
6	Administrative Park Road (Restricted Access)	Nonpublic	All roads normally closed to the public, including patrol roads, truck trails, and other similar roads. Note: Functional Classes 5 and 6 have the same route numbers because historically they were numbered similarly and often there is little distinction between these routes. For example, because utility areas and employee housing are often closed to the public, this restriction would result in classification of FC 6 rather than FC 5.	0400 - 0499		
7	Urban Parkway	Public	These facilities serve high volumes of park and non-park related traffic and are restricted, limited-access facilities in an urban area. This category of roads primarily encompasses the major parkways which serve as gateways to our nation's capital. Other major park roads or portions thereof, however, may be included in this category.	0001 - 0009		
8	City Street	Public	City streets are usually extensions of the adjoining street system that are owned and maintained by the National Park Service. The construction and/or reconstruction should conform with accepted local engineering practice and local conditions.	0600 - 0699		
N/A	Non-NPS Roads	Public	State, County, or City owned roads which border, traverse, or provide access to Park Facilities or Locations. Non-NPS roads are not assigned functional classes and are driven for GPS and Video Log only.	5000 - 5999	]	

A park road system contains those roads within or giving access to a park or other unit of the NPS which are administered by the NPS, or by the Service in cooperation with other agencies. The assignment of a functional classification (FC) to a park road is not based on traffic volumes or design speed, but on the intended use or function of that road or route.

The historic route numbering system also included a 300 series for interpretive roads, and a 500 series for one-way roads. There are approximately 250 roads nationwide which are designated by the 300 and 500 series. The numbers for these roads will be maintained for reporting consistency. However, since these interpretive and one-way routes are not as clearly tied to a specific functional class, the 300 and 500 series will be discontinued for future use.